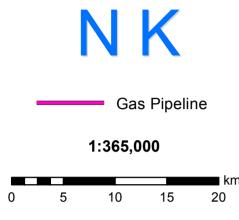
nationalgrid

National Grid High Pressure Gas Pipe Location



© National Grid Contains OS data licensed under the Open Government Licence.

© Crown copyright and database right (2017)

Pipeline data correct as of 30 November 2016. Map created on 10 January 2017. Map produced in the OSGB 1936 Coordinate Reference System.

If you are planning to undertake any work please see the following website:

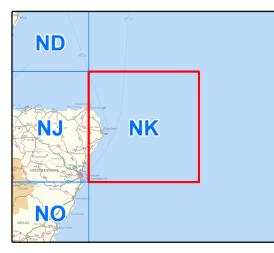
http://www2.nationalgrid.com/UK/Safety/Dialbefore-you-dig

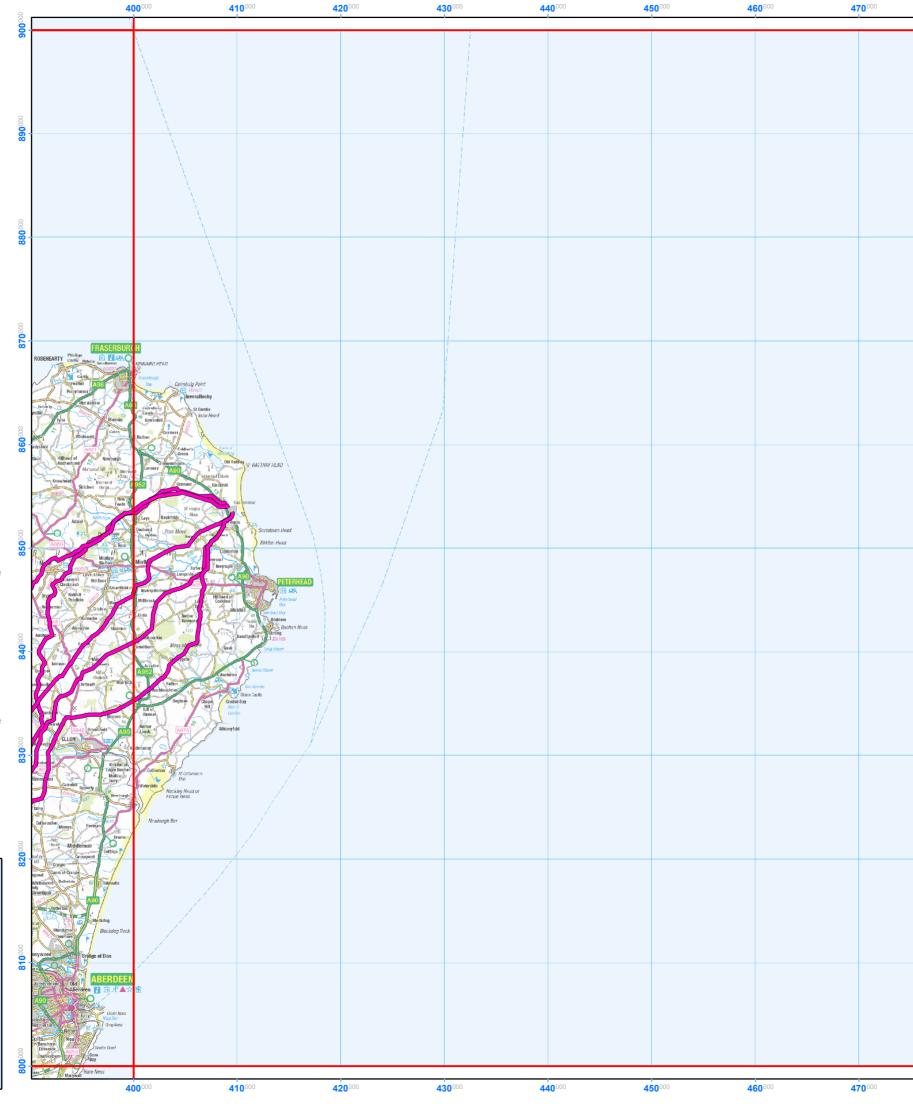
or contact the Plant Protection team at least 14 days in advance on 0800 688 588 or plantprotection@nationalgrid.com

The National Grid corporate GIS shapefiles are available to download from the website using the following link:

http://www2.nationalgrid.com/uk/services/landand-development/planning-authority/shape-files

For further advice on GIS and mapping, please contact the GTO Data Delivery Team at: Box.GTAM.DataDeliver@nationalgrid.com





48	60 ⁰⁰⁰ 4 5	90 000	500 000	00
				000 006
				890 000
				880 000
				88
				870 000
				860 000
				0
				850000
				840 000
				830 000
				8
				820 000
				810 000
	0000	0000		800 000