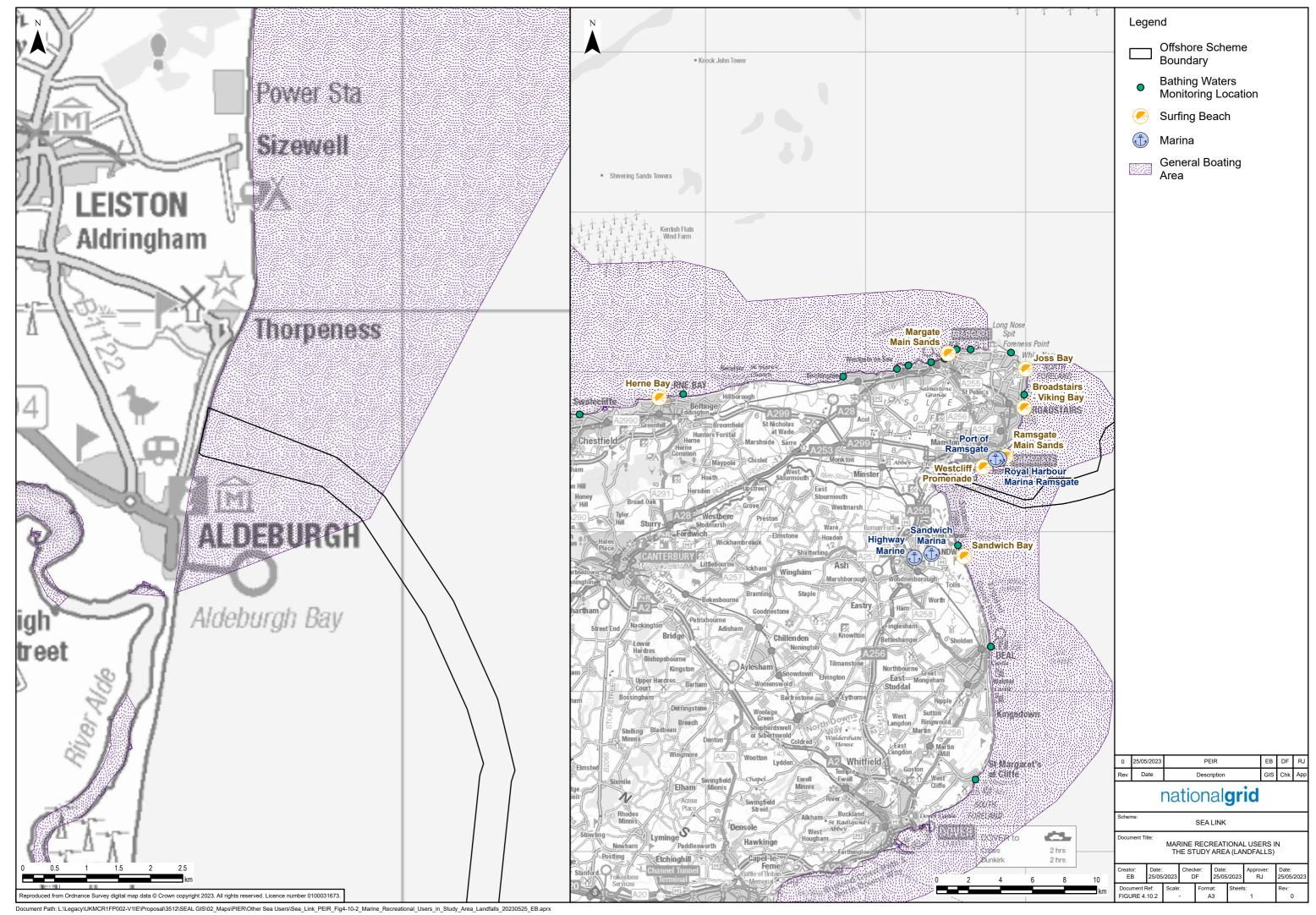
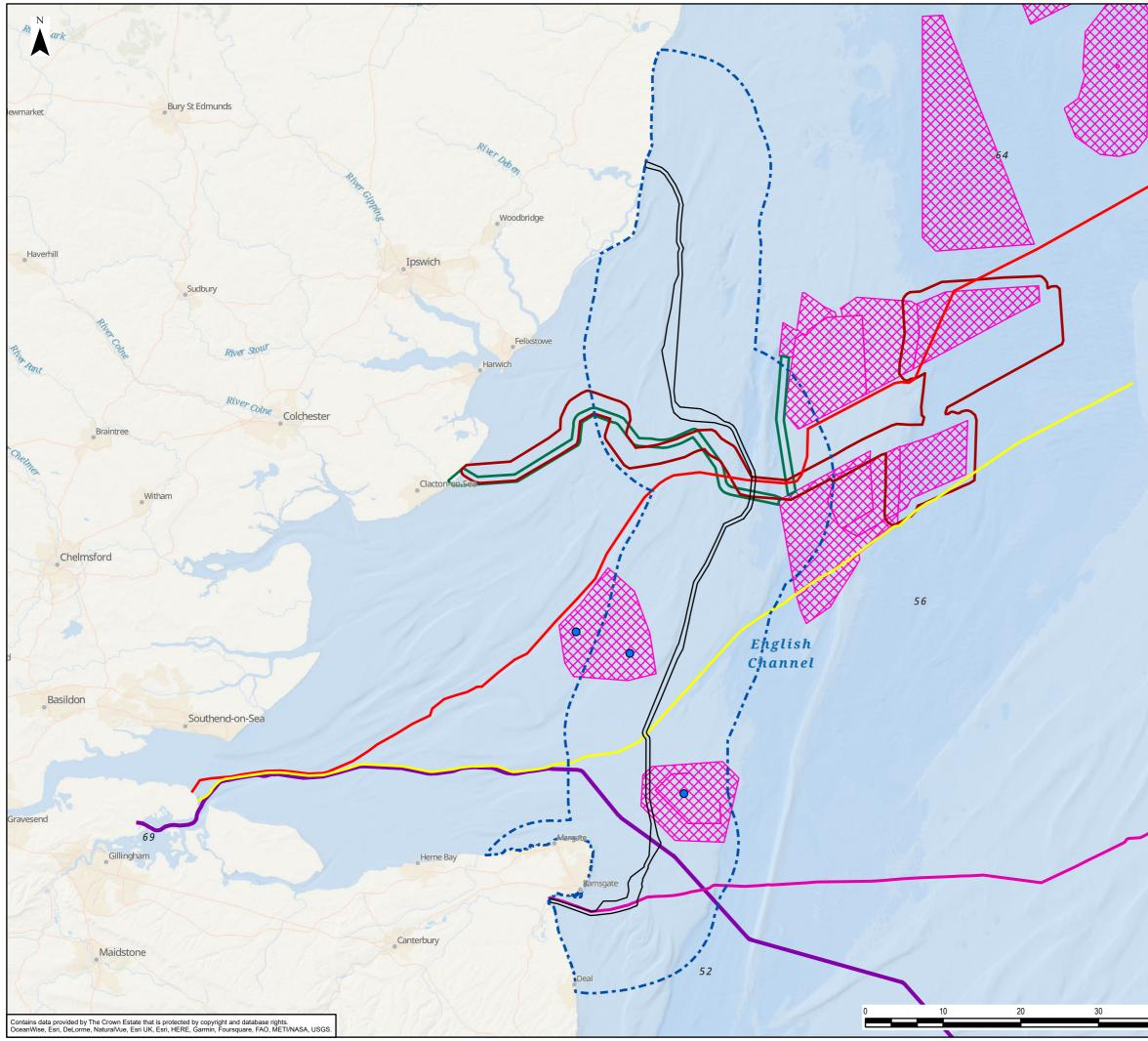


Document Path: L:\Legacy\UKMCR1FP002-V11E\Proposal\3512\SEAL GIS\02_Maps\PIER\Other Sea Users\Sea_Link_PIER_Fig4-10-1_Other_Sea_Users_Study_Area_20230525_EB.aprx

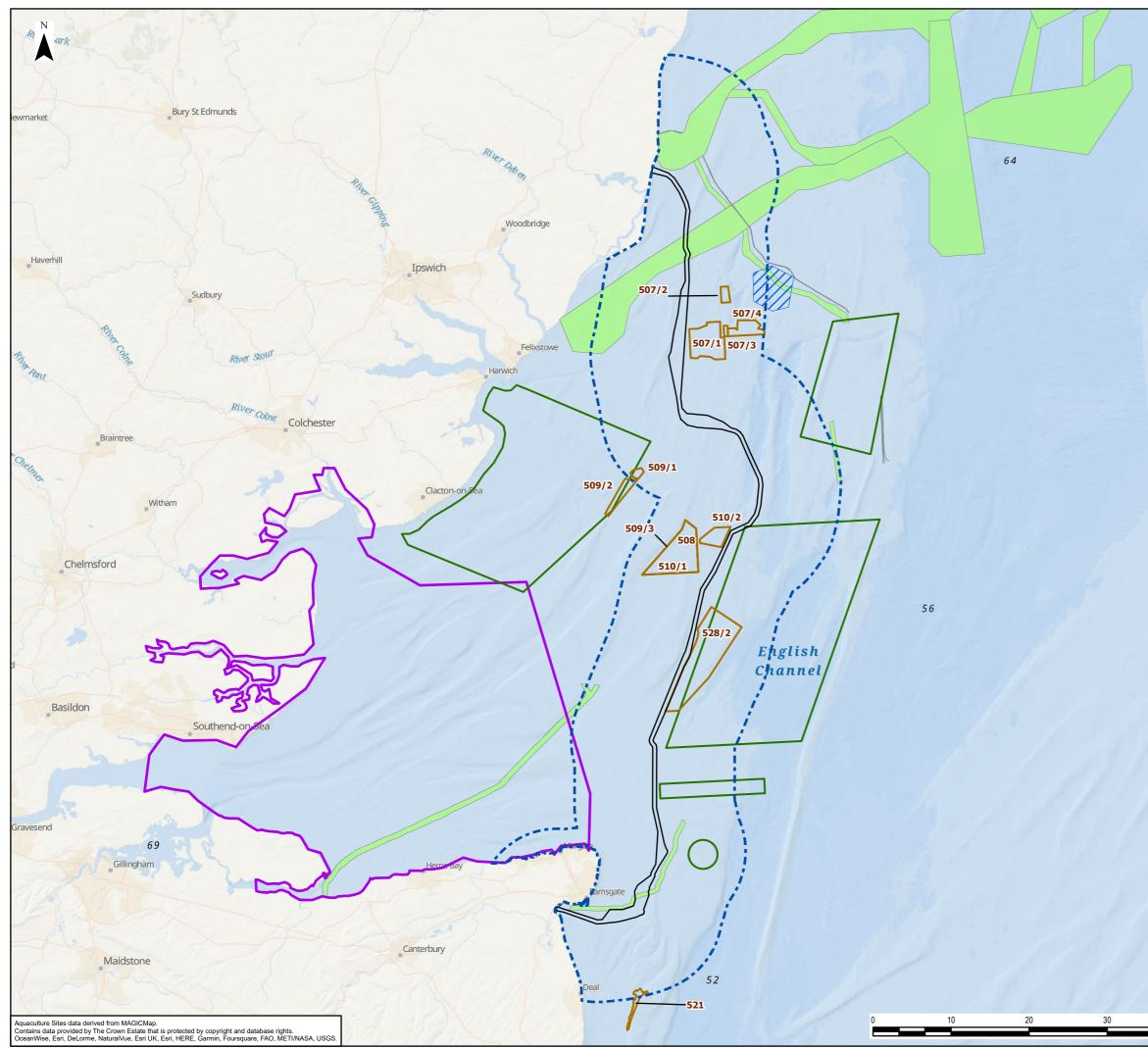
	Legend
	Offshore Scheme Boundary
	C:: Other Sea Users Study Area
	Marine Plan Areas
	East inshore
	East offshore
	South East inshore
1	
2	
11	
1 12	
01.1	
11	
1.	
12 1	0 25/05/2023 PEIR EB DF RJ Rev Date Description GIS Chk App
////	national grid
() ())	Scheme:
1.8 4 6	SEA LINK Document Title:
	OTHER SEA USERS STUDY AREA
40 50	Creator: Date: Checker: Date: Approver: Date: 25/05/2023 DF 25/05/2023 DF 25/05/2023 DAte: 25/05/2023
km	Document Ref: Scale: Format: Sheets: Rev: FIGURE 4.10.1 1:475,000 A3 1 0





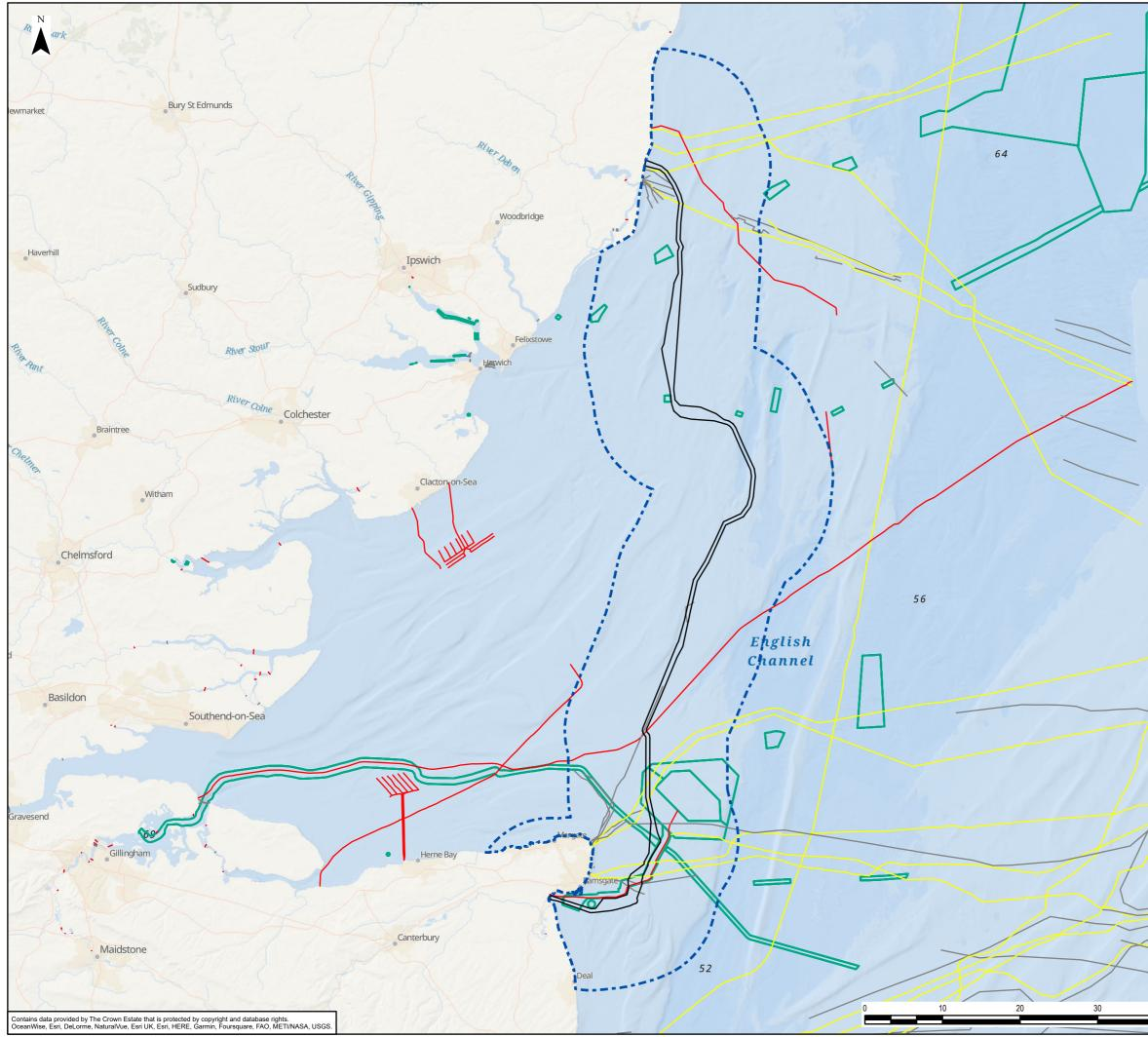
Document Path: L:\Legacy\UKMCR1FP002-V11E\Proposal3512\SEAL GIS\02_Maps\PIER\Other Sea Users\Sea _Link_PEIR_Fig4-10-3_Offshore_Infrastructure_in_Study_Area_Sheet_1_of_3_20230525_EB.aprx

	Legen	d						
		Offshor Bounda		heme	Э			
		Other S Study A		lsers				
	• (Offshor	e Sul	bstat	ion			
	Cables	s & Pipe	elines	5				
	— I	BritNed						
	(GridLin	k					
//	— I	Nemo L	ink					
	— I	VeuCo	nnect	t				
1		North F Corrido		Cable	e			
00		Five Es Offshor nvestig	e Site	Э				
1.14		Offshor ⁻arms a Agreem	& Site	Э				
5								
10 -								
11								
1 / · /								
111								
811								
11								
$\langle -$								
1 / /								
1 1 1	0 25/05/2023 Rev Date		PEIR Descriptio	n		EB GIS	DF Chk	RJ App
///					id			
6 1 1 1 1	national grid							
11.88	SEA LINK							
	OFFSHORE INFRASTRUCTURE IN THE STUDY AREA - SHEET 1 OF 3							
40 50		/2023 DF	25/	05/2023	Appro R		Date: 25/05/	2023
km	Document Ref: FIGURE 4.10.3	Scale: 1:475,000	Format: A3	Sheet	s: 1		Rev: C	



Document Path: L:\Legacy\UKMCR1FP002-V1IE\Proposal\3512\SEAL GIS\02_Maps\PIER\Other Sea Users\Sea_Link_PEIR_Fig4-10-3_Offshore_Infrastructure_in_Study_Area_Sheet_2_of_3_20230525_EB.aprx

1	Legend				
	Offshore Scheme Boundary				
1	CIN Other Sea Users Study Area				
	Offshore Wind Farm Export Cable				
1	Military Practice				
	Mineral & Aggregate				
1 1 3	Extraction Site Shellfish Waters				
A	Areas of Identified				
1000	Tidal Stream Resource (TIDE 1)				
1					
0					
11					
1 10					
Cr.P.					
11					
71 1					
1 1	0 25/05/2023 PEIR EB DF RJ				
11/	Rev Date Description GIS Chk App				
//	national grid				
184	Scheme: SEA LINK Document Title:				
	OFFSHORE INFRASTRUCTURE IN THE STUDY AREA - SHEET 2 OF 3				
40 50	Creator: Date: Checker: Date: Approver: Date: EB 25/05/2023 DF 25/05/2023 RJ 25/05/2023				
km	Document Ref: Scale: Format: Sheets: Rev: FIGURE 4.10.3 1:475,000 A3 1 0				



Document Path: L:\Legacy\UKMCR1FP002-V1IE\Proposal\3512\SEAL GIS\02_Maps\PIER\Other Sea Users\Sea_Link_PEIR_Fig4-10-3_Offshore_Infrastructure_in_Study_Area_Sheet_3_of_3_20230525_EB.aprx

1	Legend
	Offshore Scheme Boundary
	C:: Other Sea Users Study Area
	Marine Cable
	—— Mooring cable/chain
/	— Power line
	Telephone
	—— Undefined
PAN	Dredge And
	Disposal Sites
0 9.6.	
20	
2	
11	
1 1	
Clar 1º	
PII	
+	
1 1	
7	
1	
1 1 1	0 25/05/2023 PEIR EB DF RJ Rev Date Description GIS Chk App
7	national grid
~~ ~	Scheme:
\sim	SEA LINK Document Title:
	OFFSHORE INFRASTRUCTURE IN THE STUDY AREA - SHEET 3 OF 3
40 50	Creator: Date: Checker: Date: Approver: Date: EB 25/05/2023 DF 25/05/2023 RJ 25/05/2023
km	Document Ref: Scale: Format: Sheets: Rev: FIGURE 4.10.3 1:475,000 A3 1 0