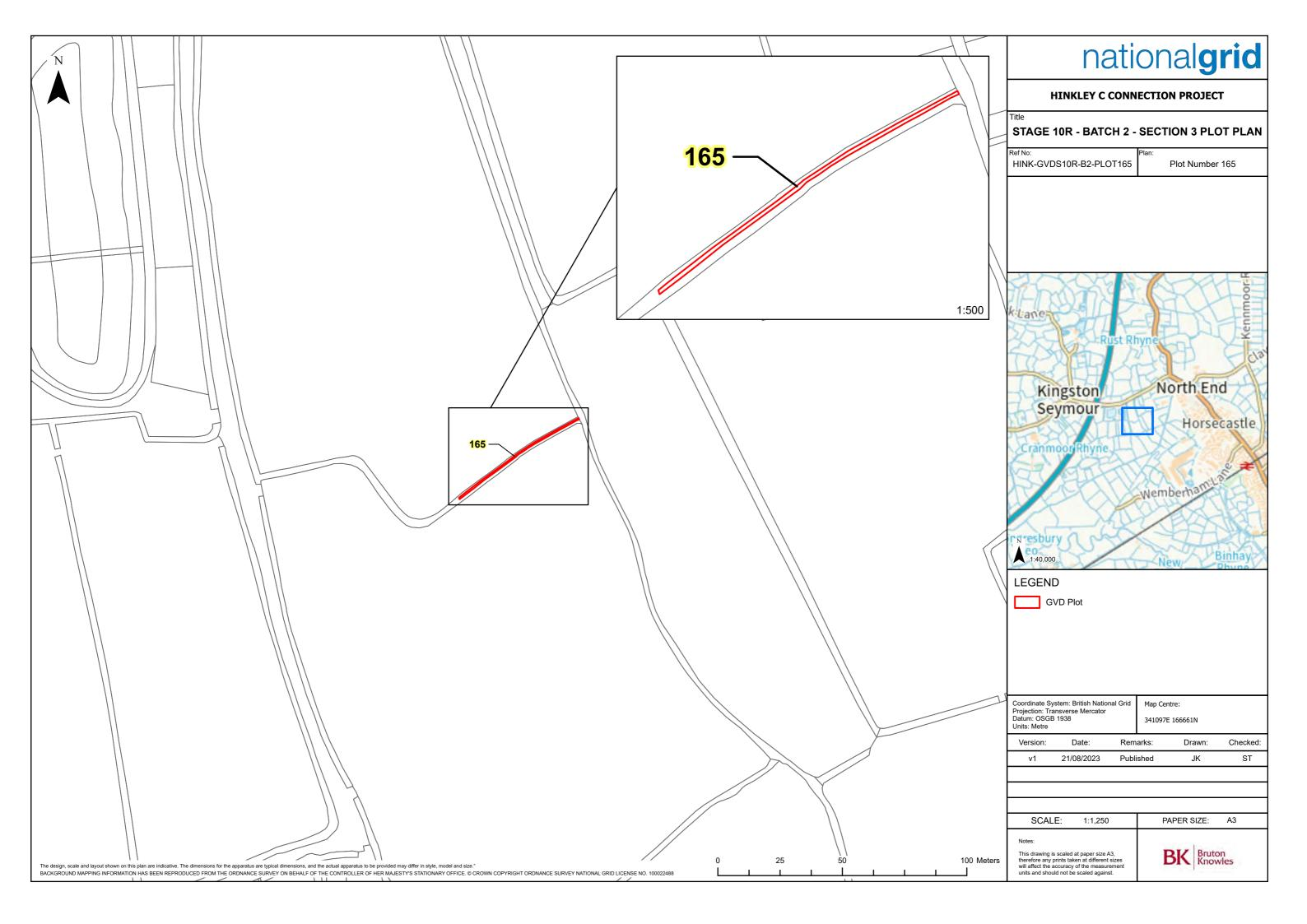
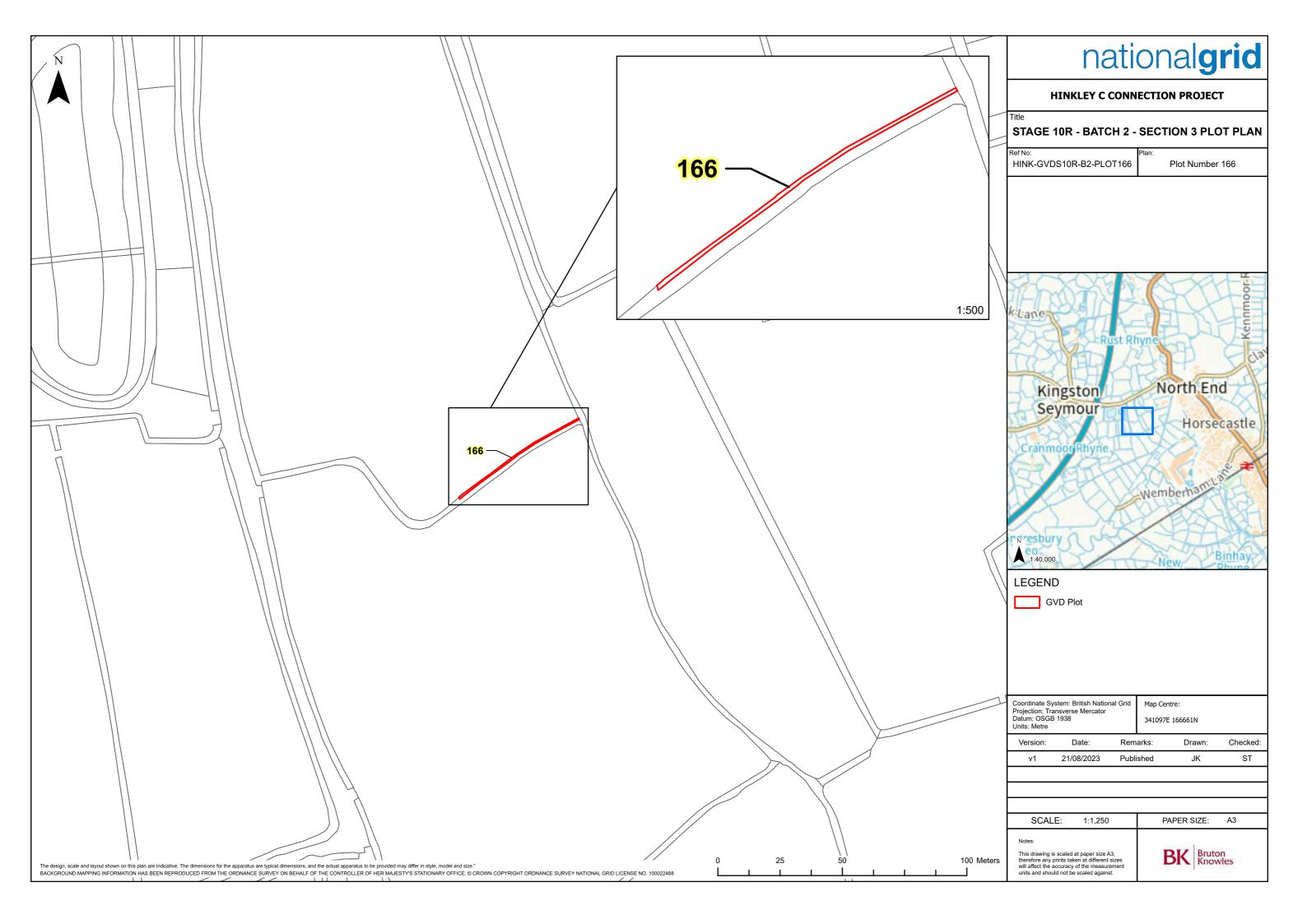
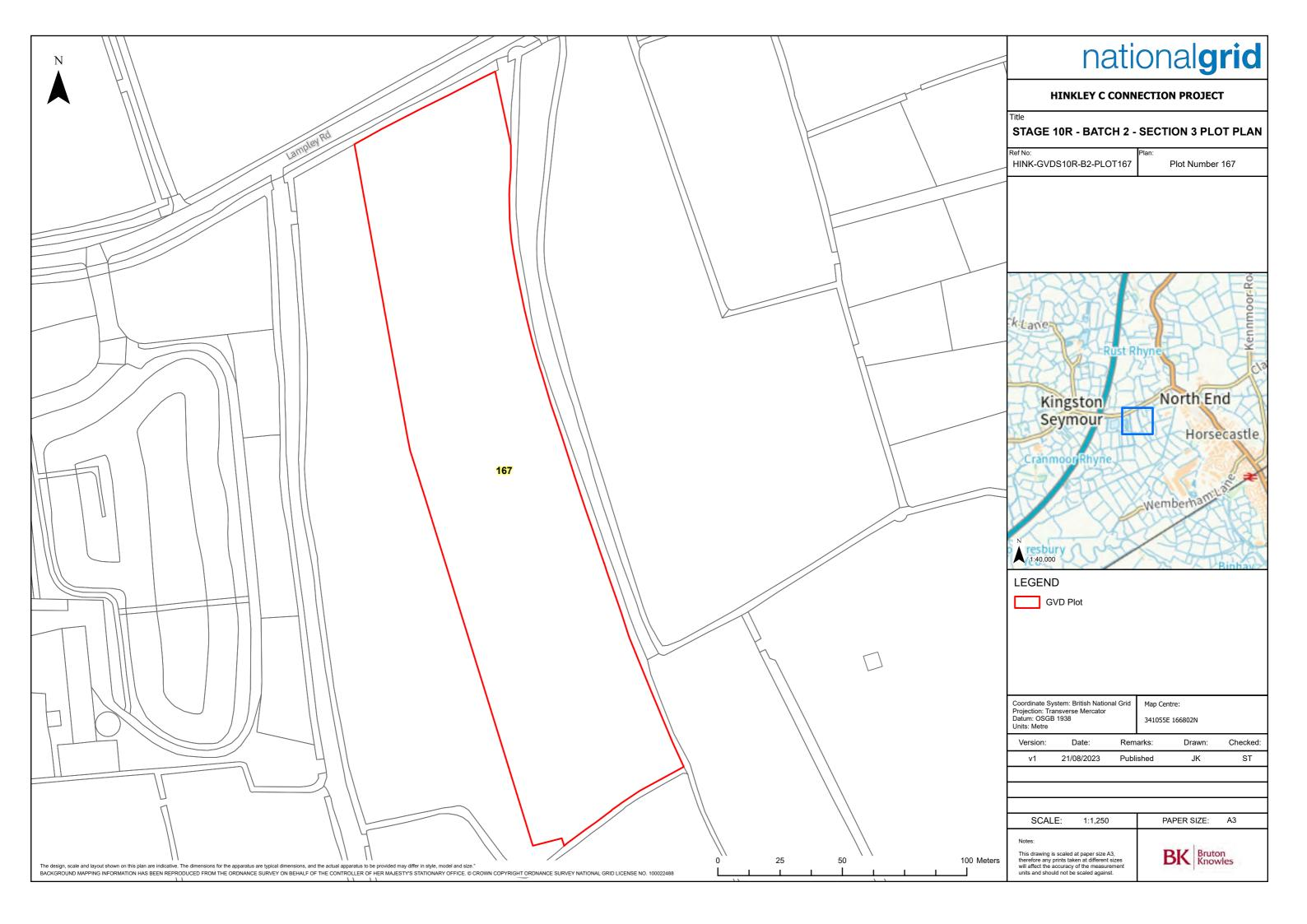
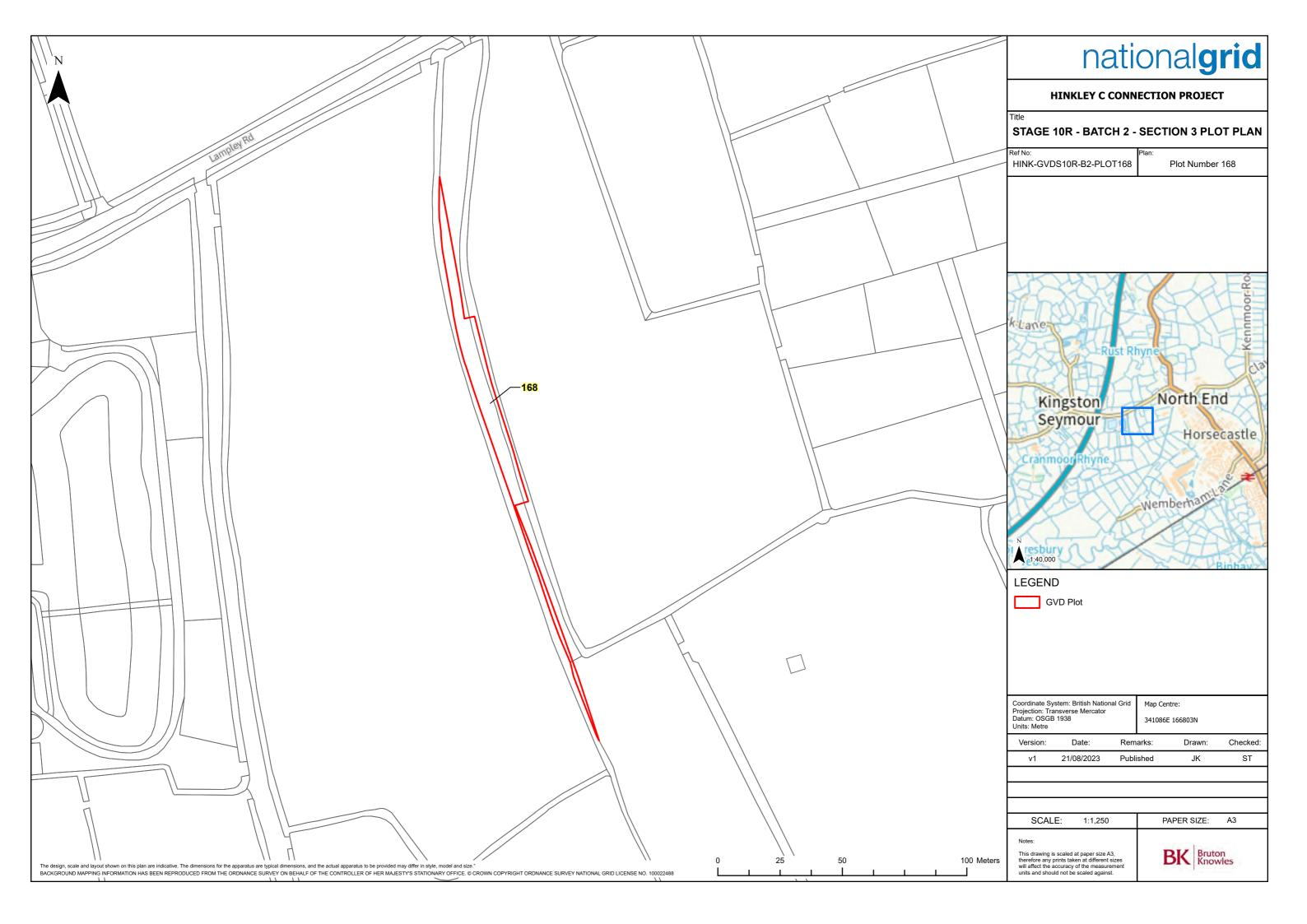


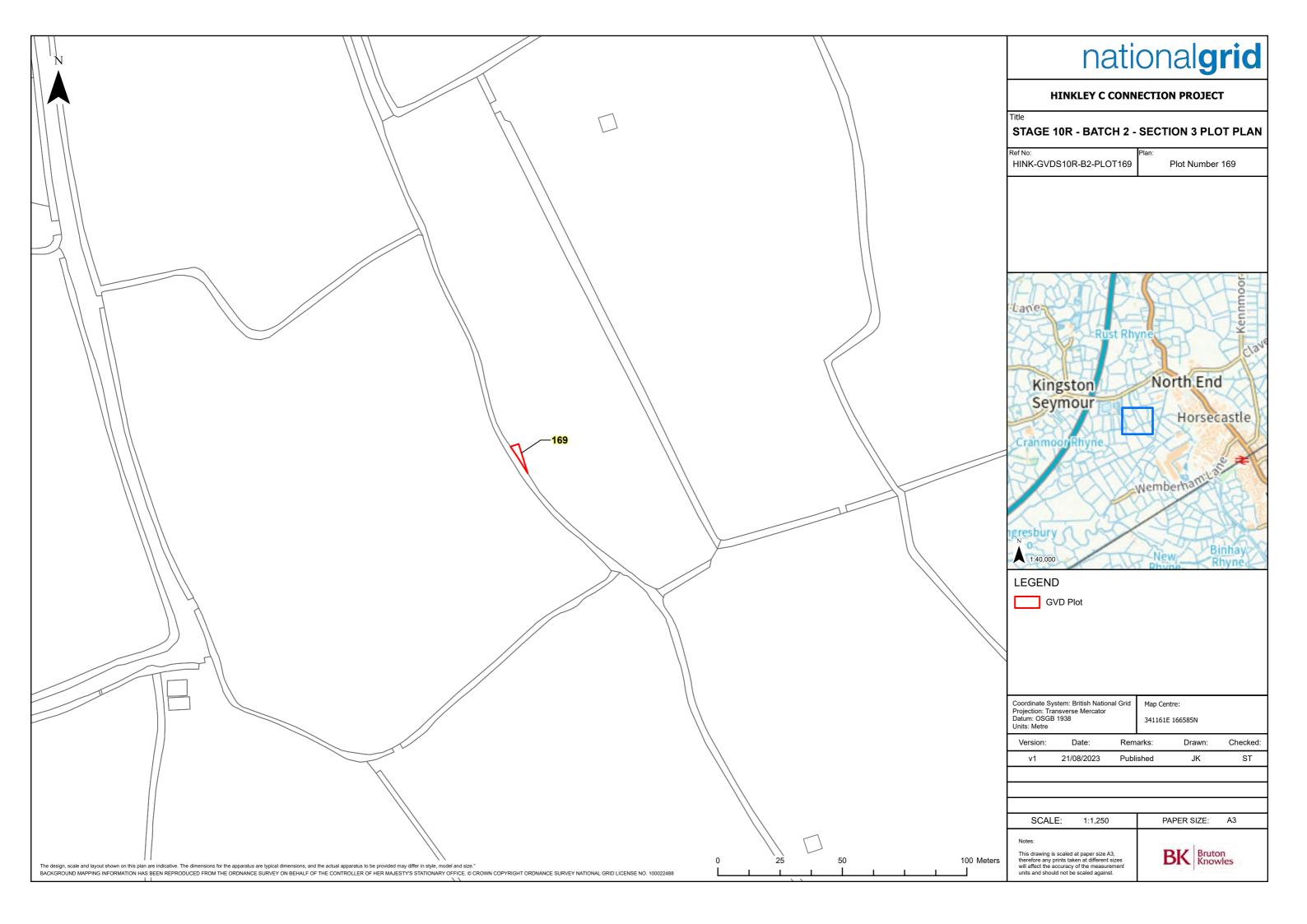
	national <b>grid</b>		
	HINKLEY C CONNECTION PROJECT		
	Title STAGE 10R - BATCH 2 - SECTION 3 PLOT PLAN		
F	Ref No: HINK-GVDS10R-B2-PLOT164	Plan: Plot Number	164
	Kingston Seymour Cranmoor/Rhyne Titto,000	North End Horsed	astle
	GVD Plot		
	Coordinate System: British National Grid Projection: Transverse Mercator Datum: OSGB 1938 Units: Metre	Map Centre: 341124E 166452N	
	Version: Date: Rem	arks: Drawn:	Checked:
	v1 21/08/2023 Publi	shed JK	ST
	20415	<b>Bi </b>	
	SCALE: 1:1,250	PAPER SIZE:	A3
rs	Notes: This drawing is scaled at paper size A3, therefore any prints taken at different sizes will affect the accuracy of the measurement units and should not be scaled against.	BK Bruton Know	n les

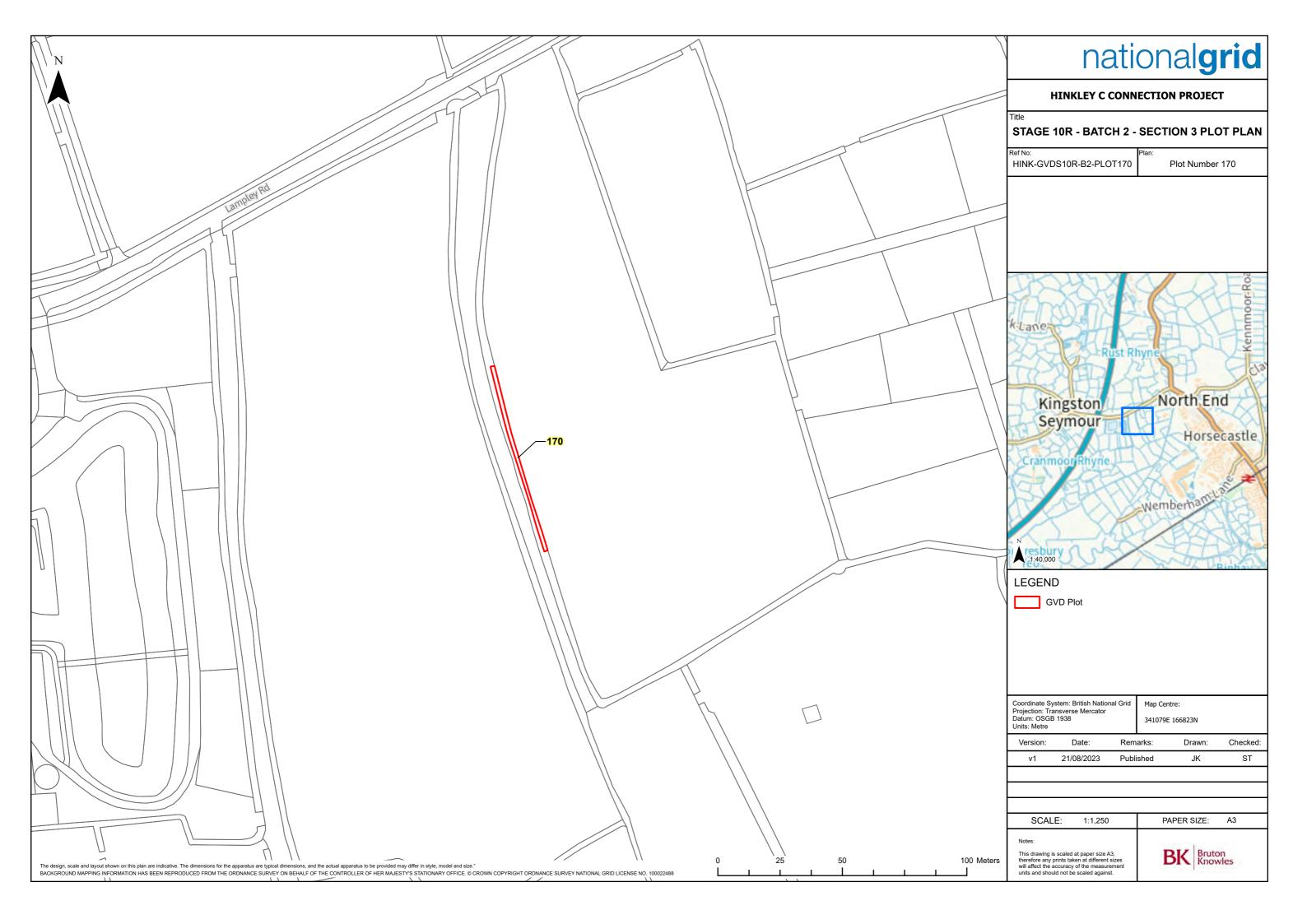


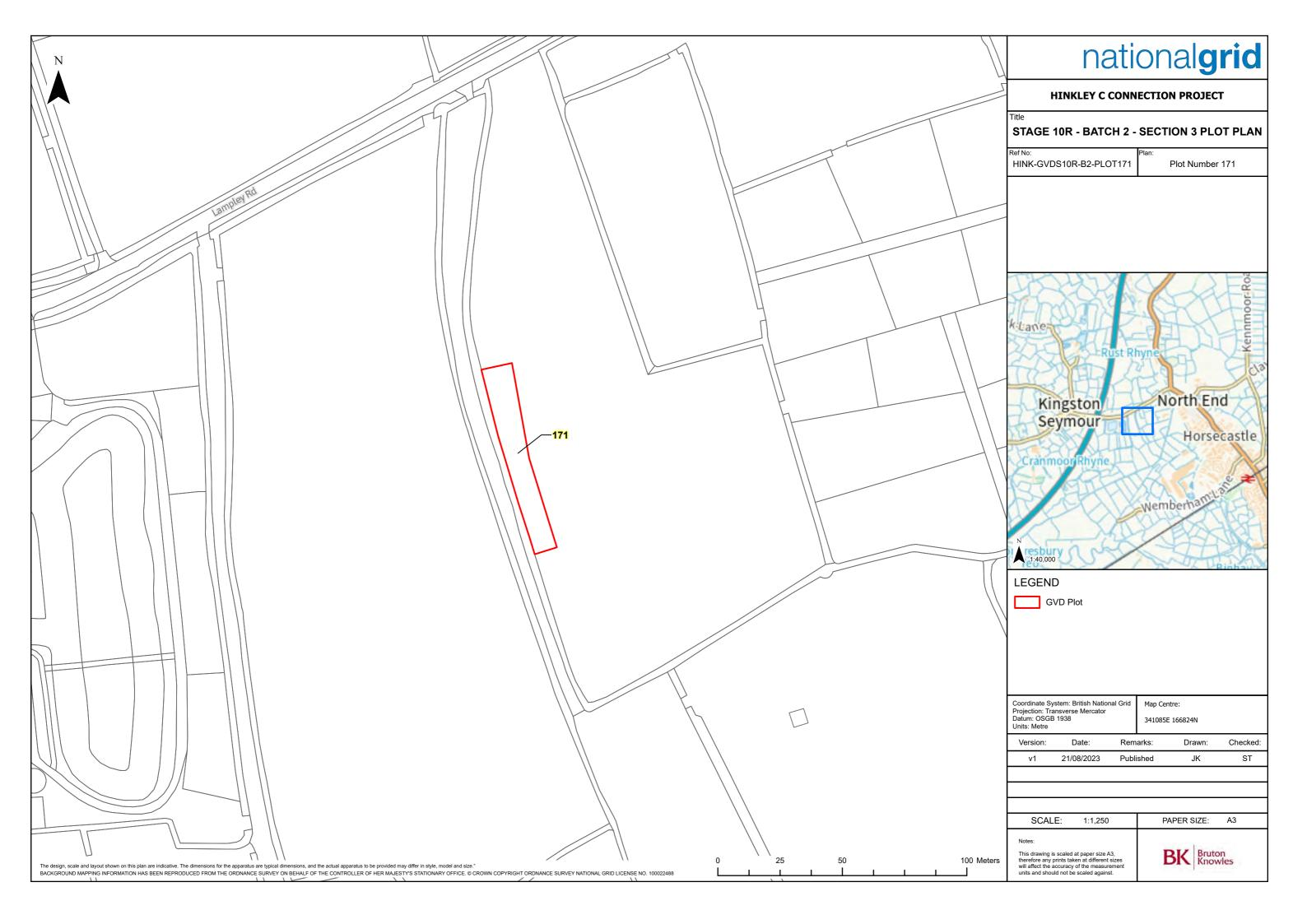


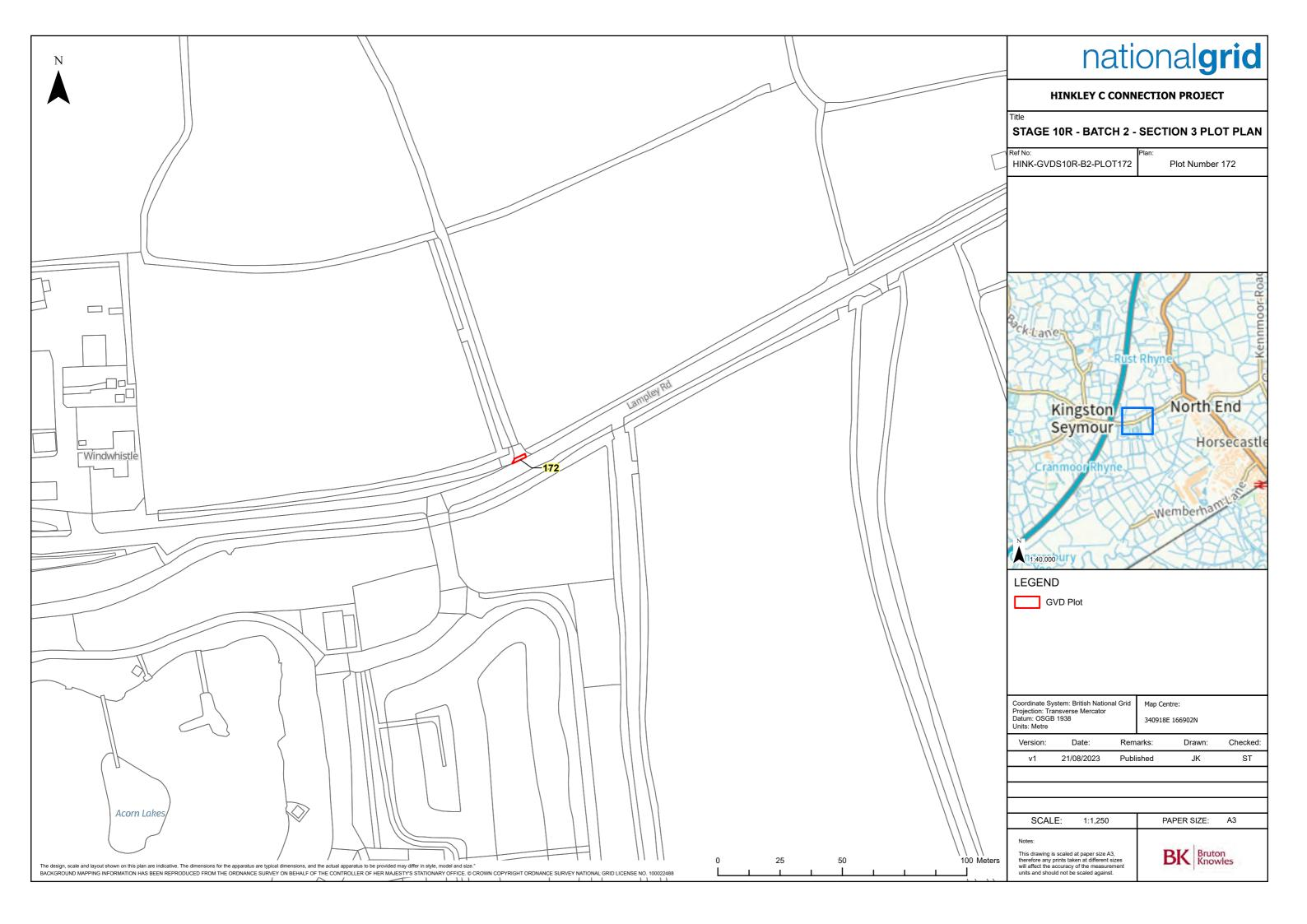


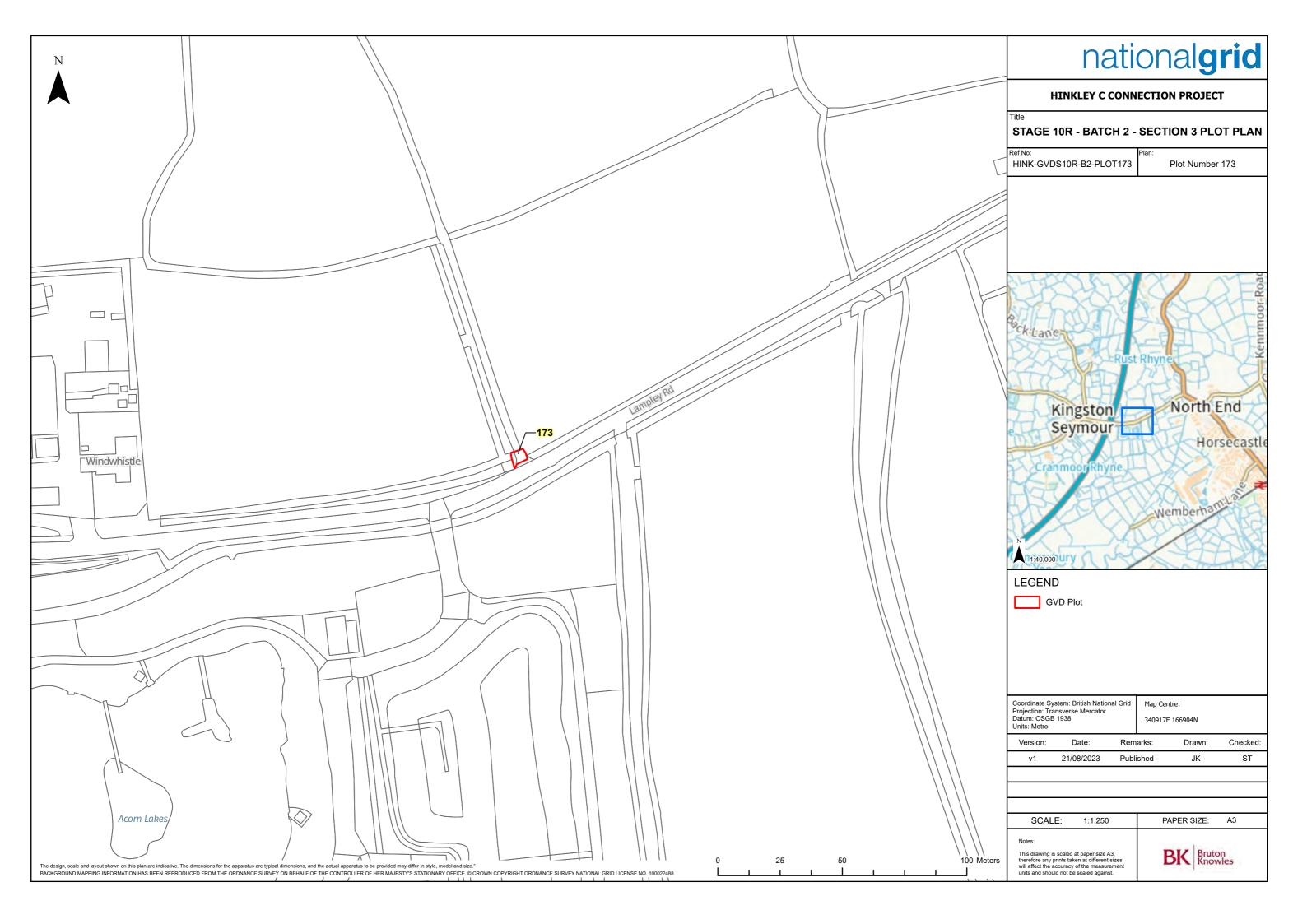


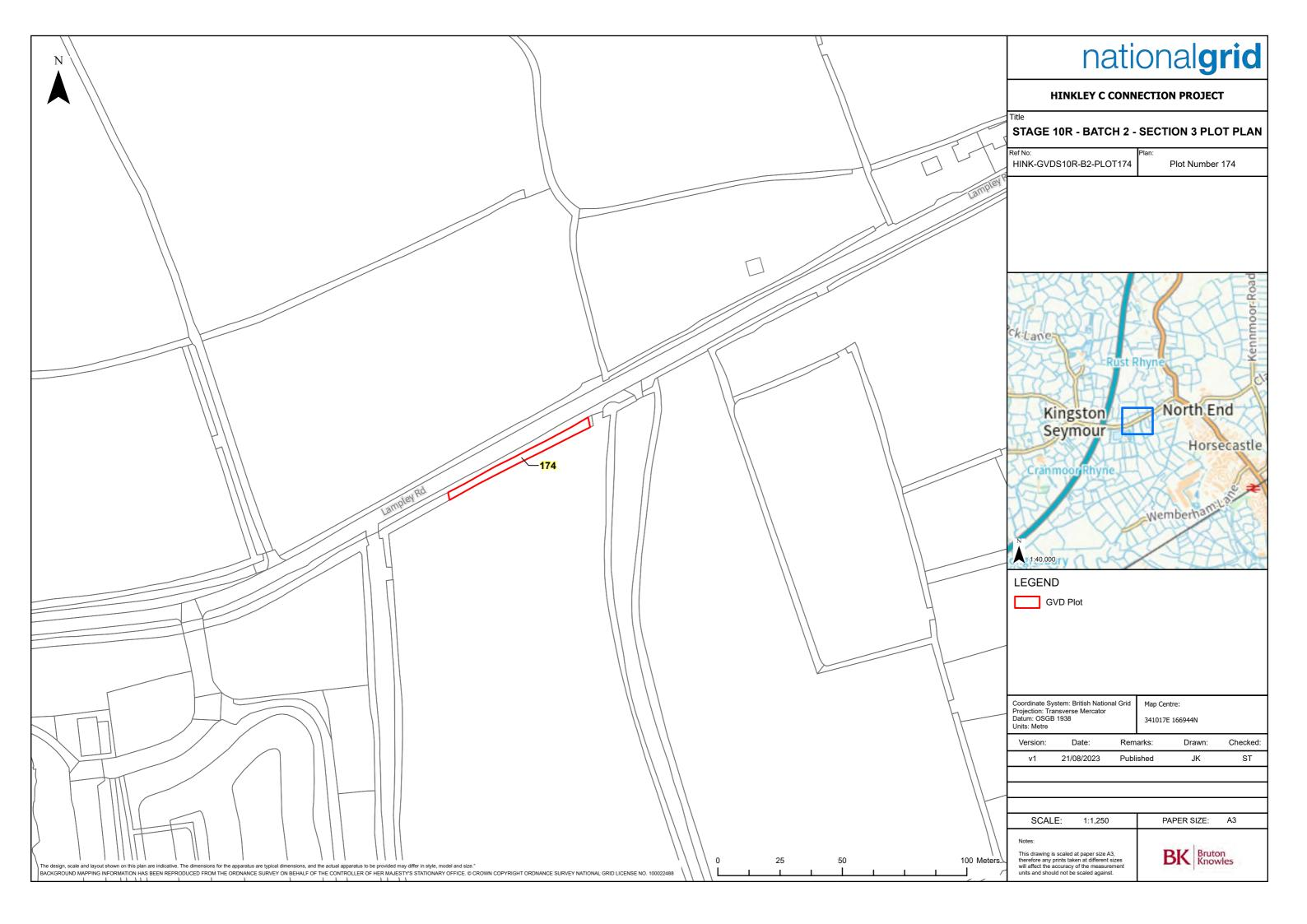


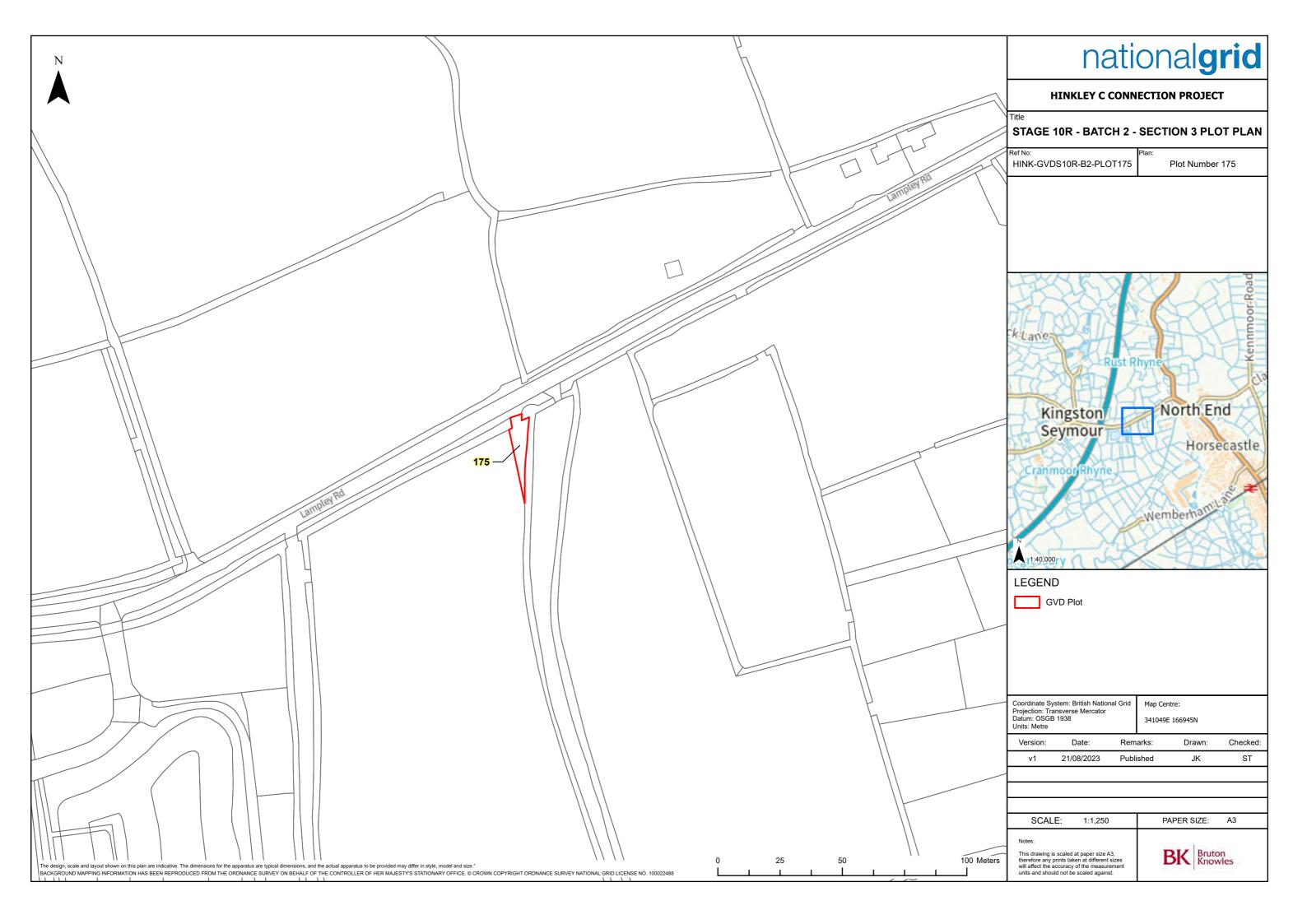


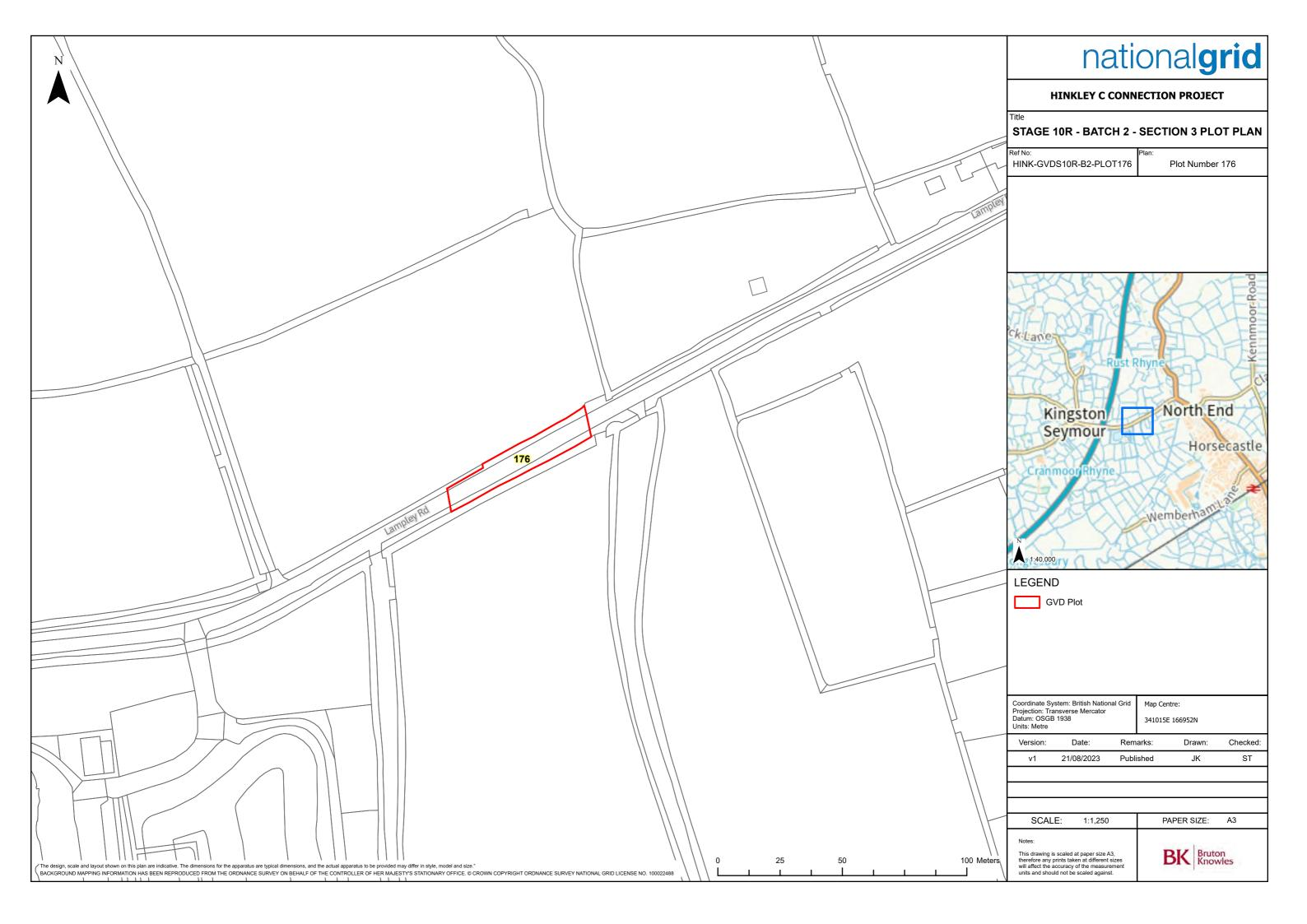


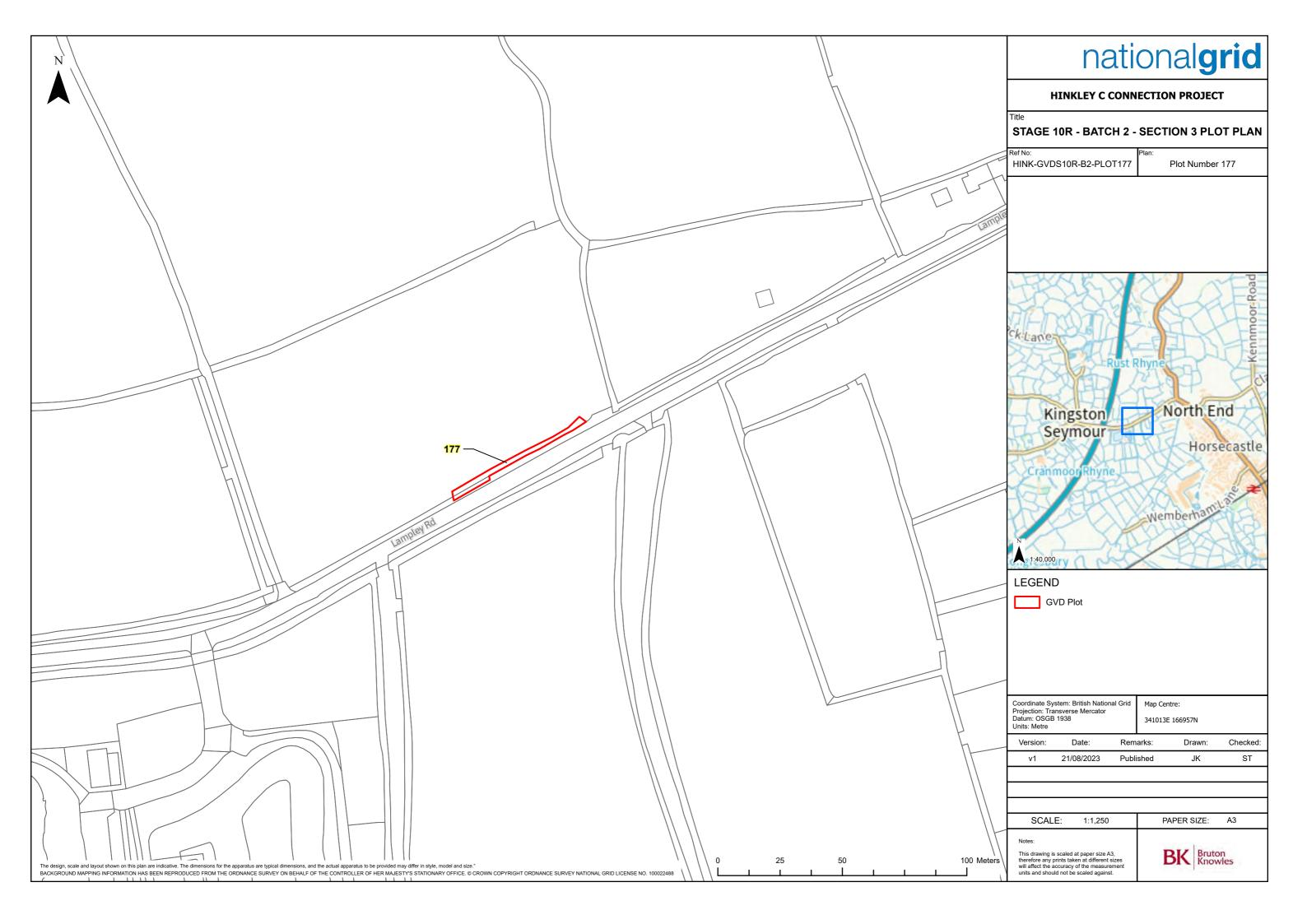


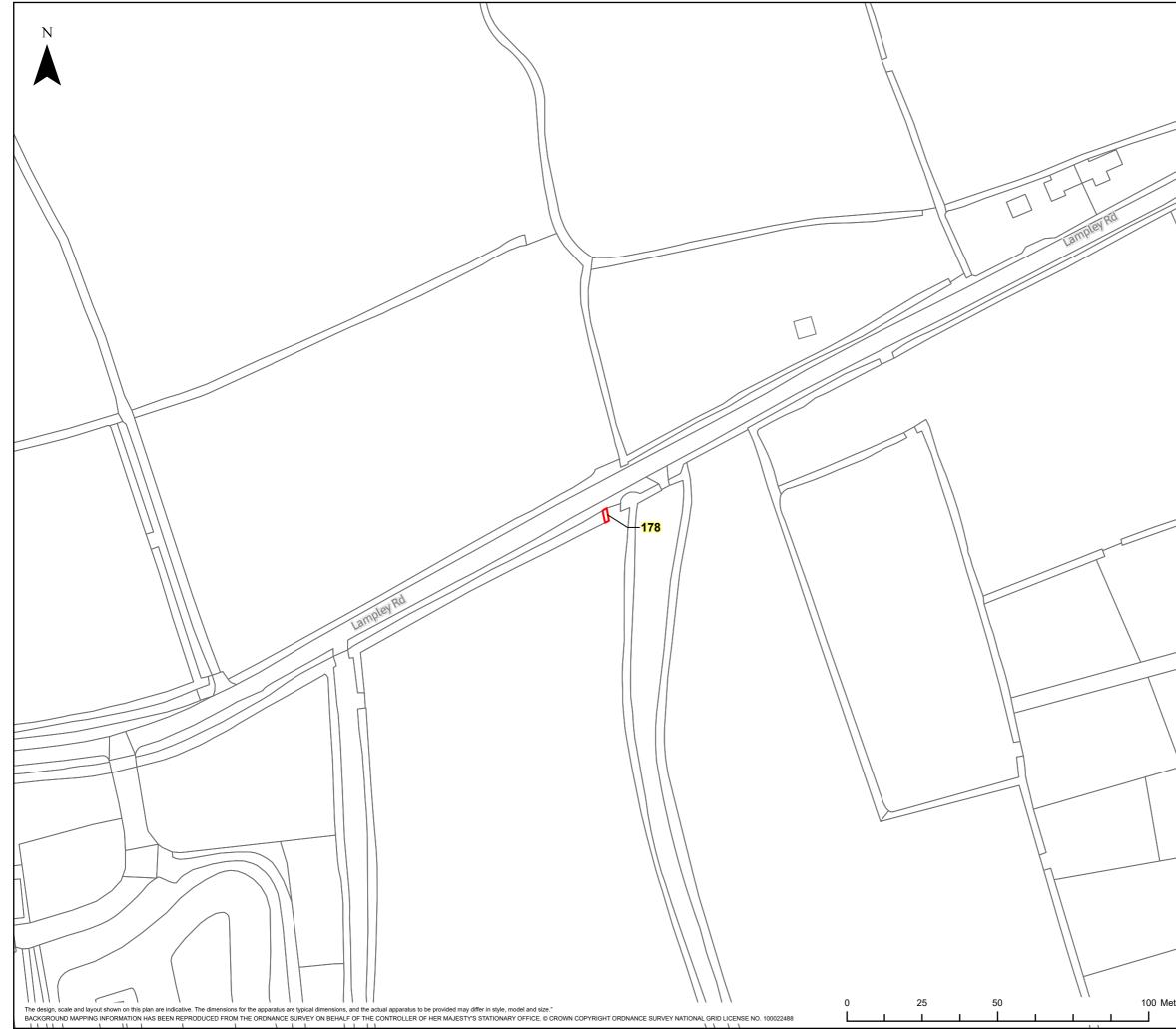












	national <b>grid</b>
	HINKLEY C CONNECTION PROJECT
$\sum$	Title STAGE 10R - BATCH 2 - SECTION 3 PLOT PLAN
	Ref No: HINK-GVDS10R-B2-PLOT178 Plot Number 178
A A	
	Rust Rhyne Rust Rhyne Kingston Seymour Morsecastle
	LEGEND GVD Plot
	Coordinate Sustem: British National Orid
	Coordinate System: British National Grid Projection: Transverse Mercator Datum: OSGB 1938 Units: Metre At 1045E 166960N
_	Version: Date: Remarks: Drawn: Checked:
	v1 21/08/2023 Published JK ST
/	SCALE: 1:1,250 PAPER SIZE: A3
ters	Notes: This drawing is scaled at paper size A3, therefore any prints taken at different sizes will affect the accuracy of the measurement units and should not be scaled against.

