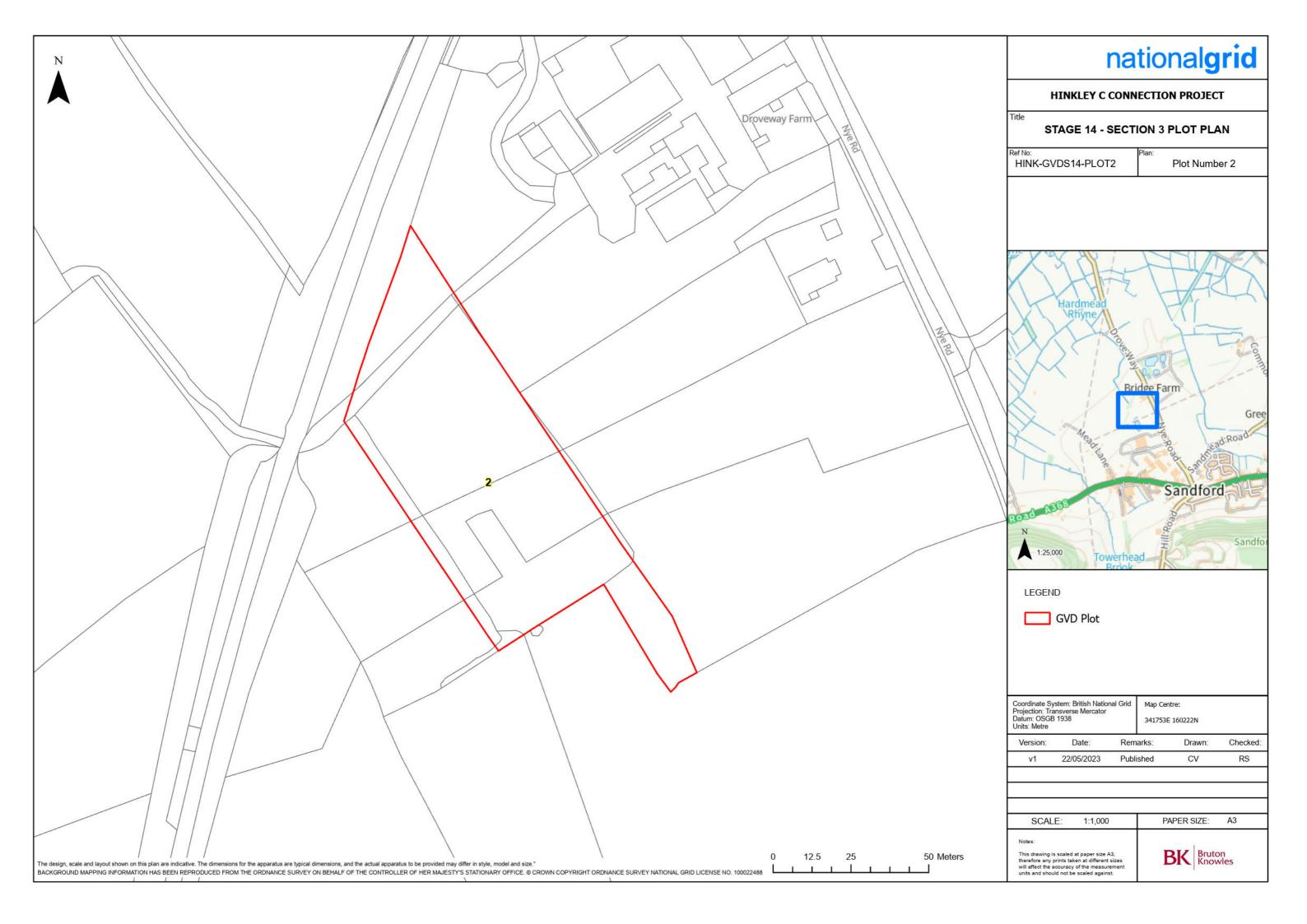
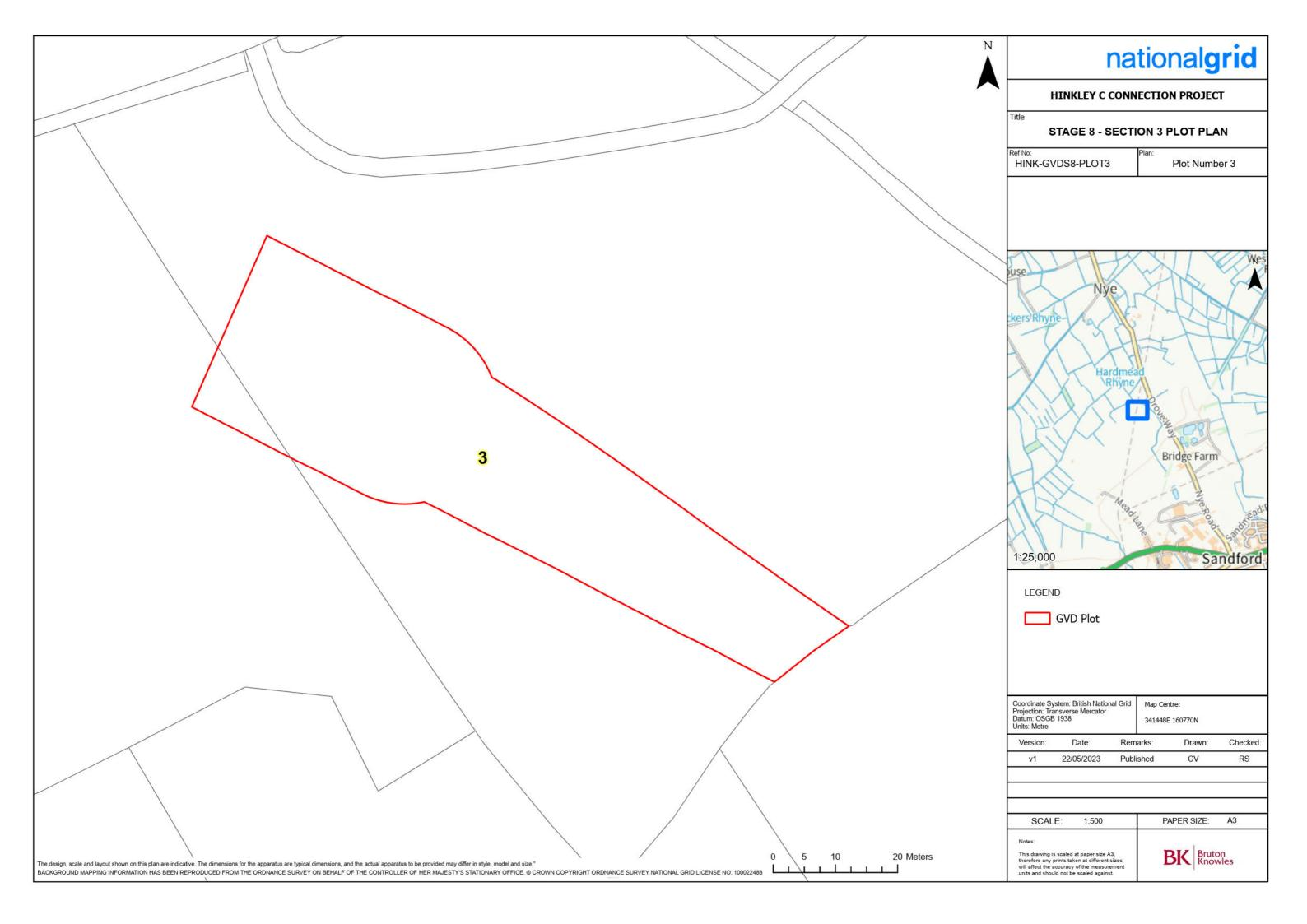
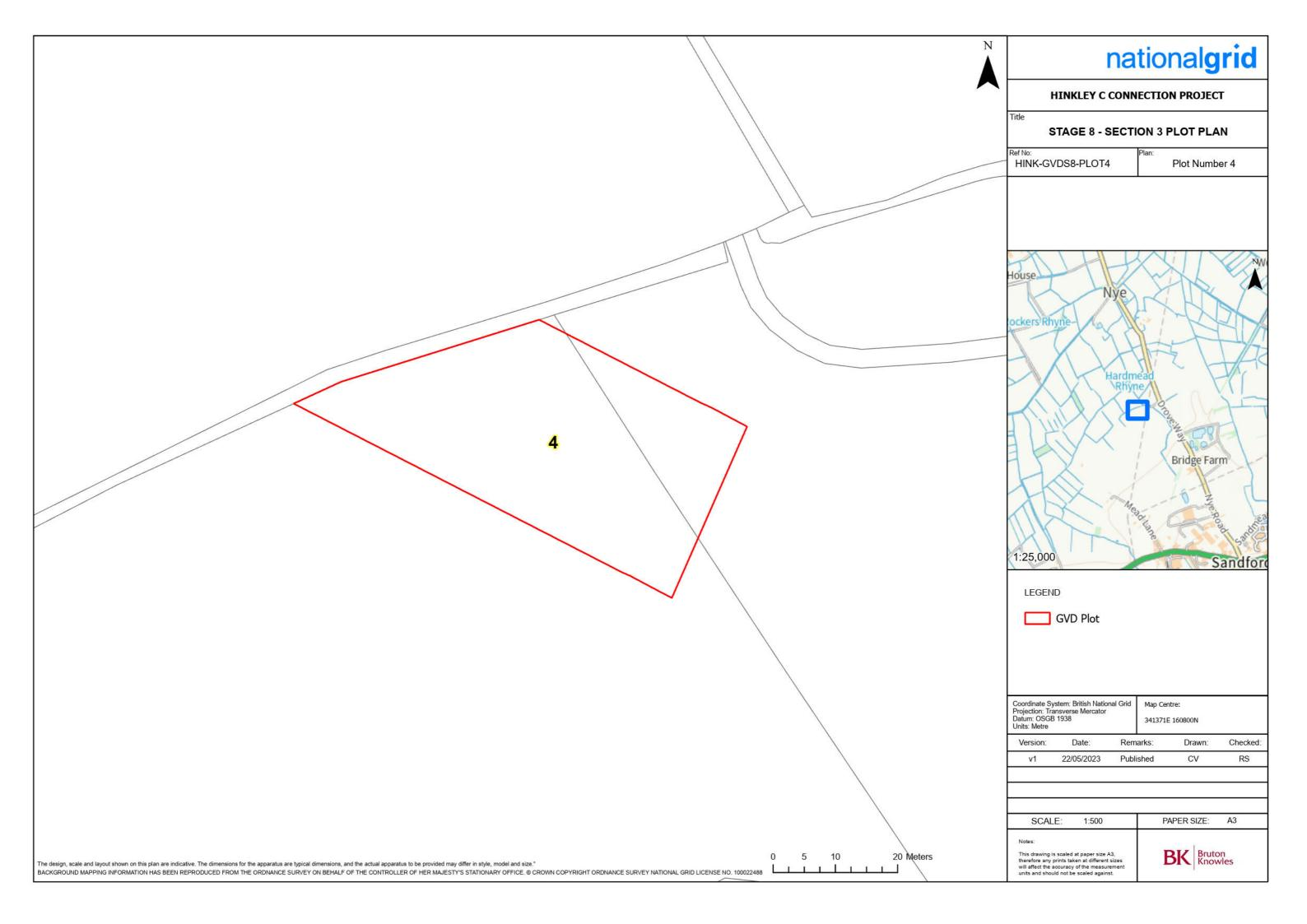
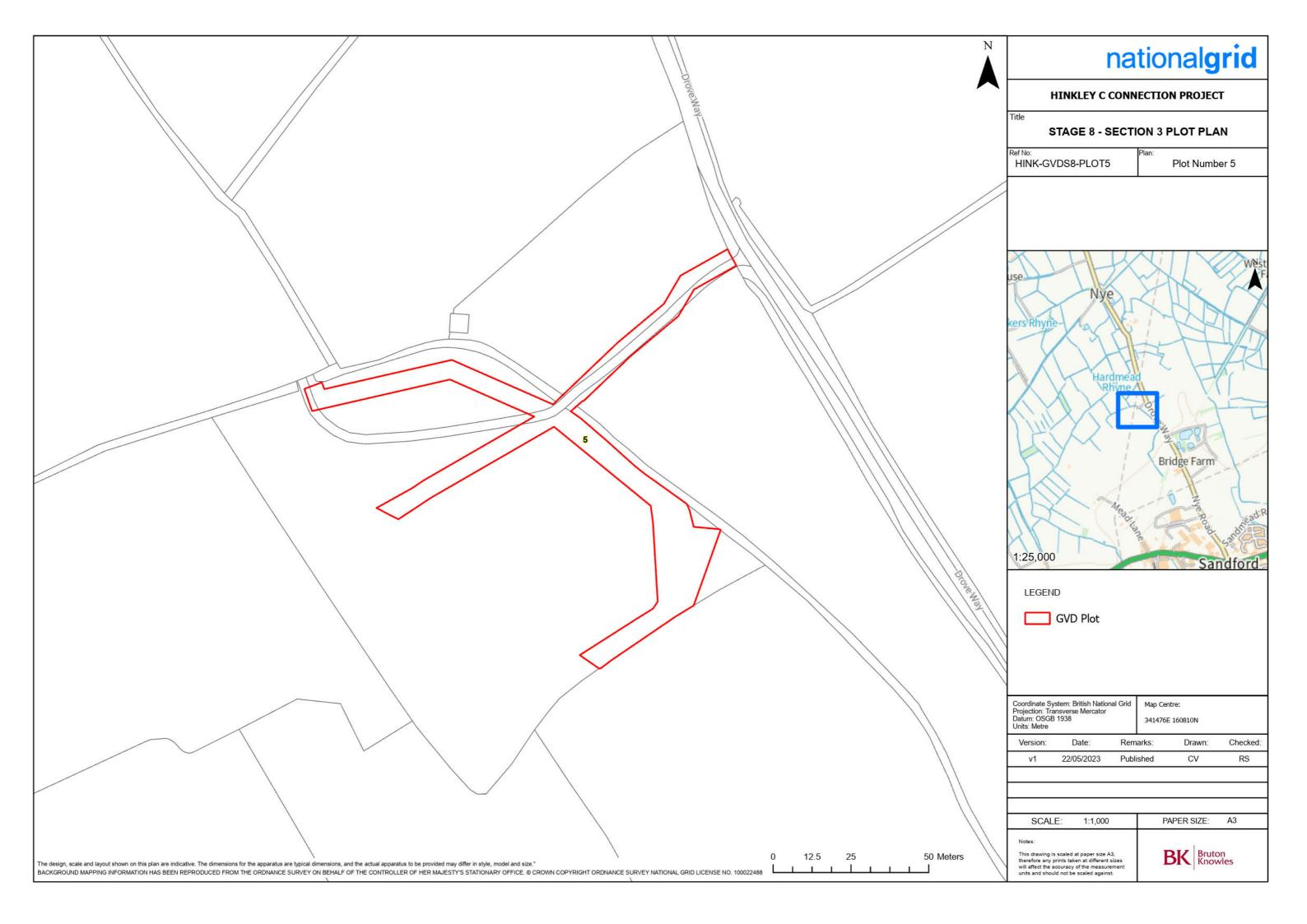


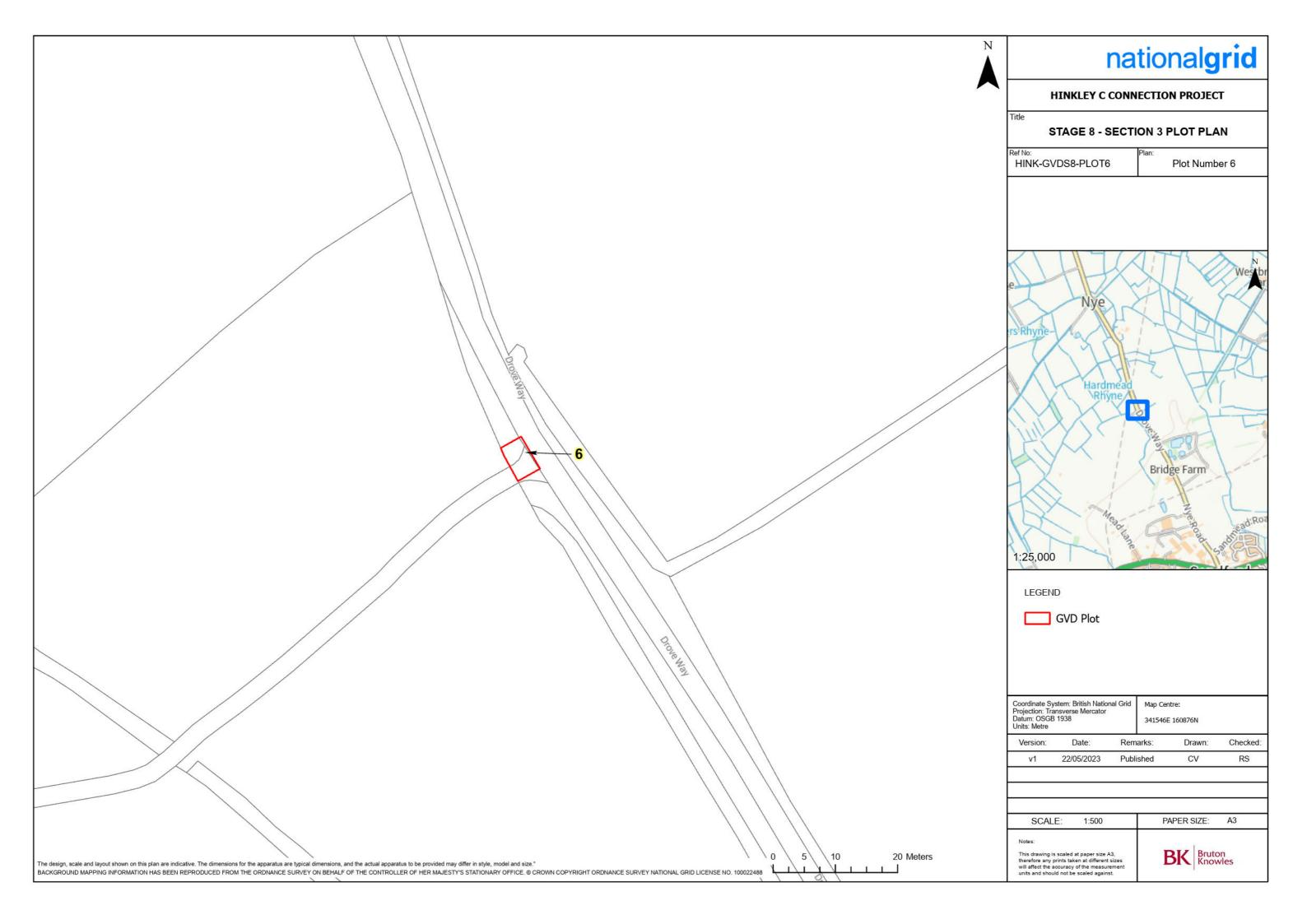
national <b>grid</b>		
HINKLEY C CONNECTION PROJECT		
Title STAGE 14 - SECTION 3 PLOT PLAN		
Ref No: HINK-GVDS14-PLOT1	Plan: Plot Number 1	
Hardmead Rhiyne Bridge Farm Green N Sandford Sandford		
LEGEND GVD Plot Coordinate System: British National Grid Map Centre:		
Projection: Transverse Mercator Datum: OSGB 1938 Units: Metre	341779E 160154N	
	arks: Drawn: Checked:	
v1 22/05/2023 Published CV RS		
SCALE: 1:500	PAPER SIZE: A3	
Notes: This drawing is scaled at paper size A3, therefore any prints taken at different sizes will affect the accuracy of the measurement units and should not be scaled against.	BK Bruton Knowles	

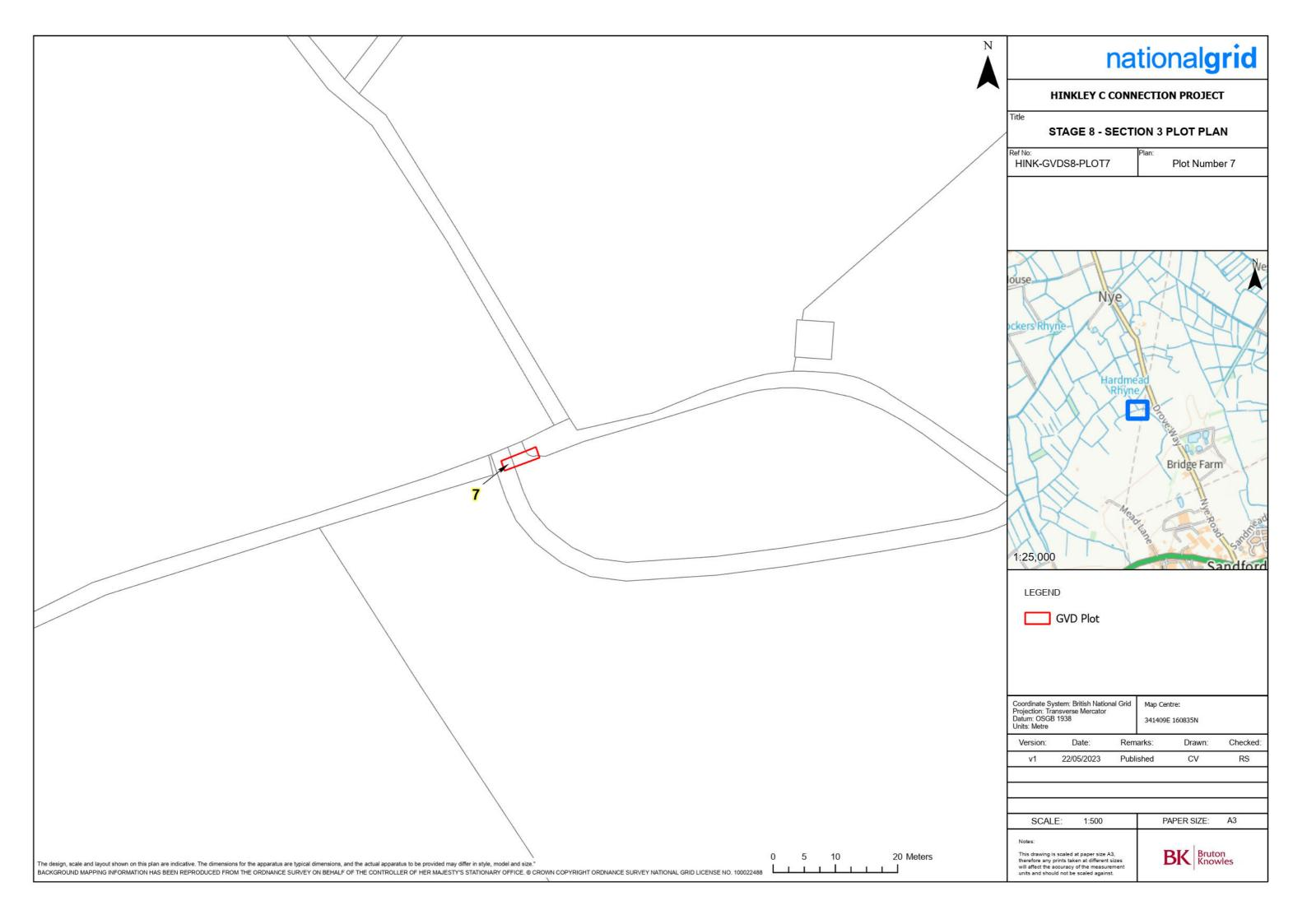


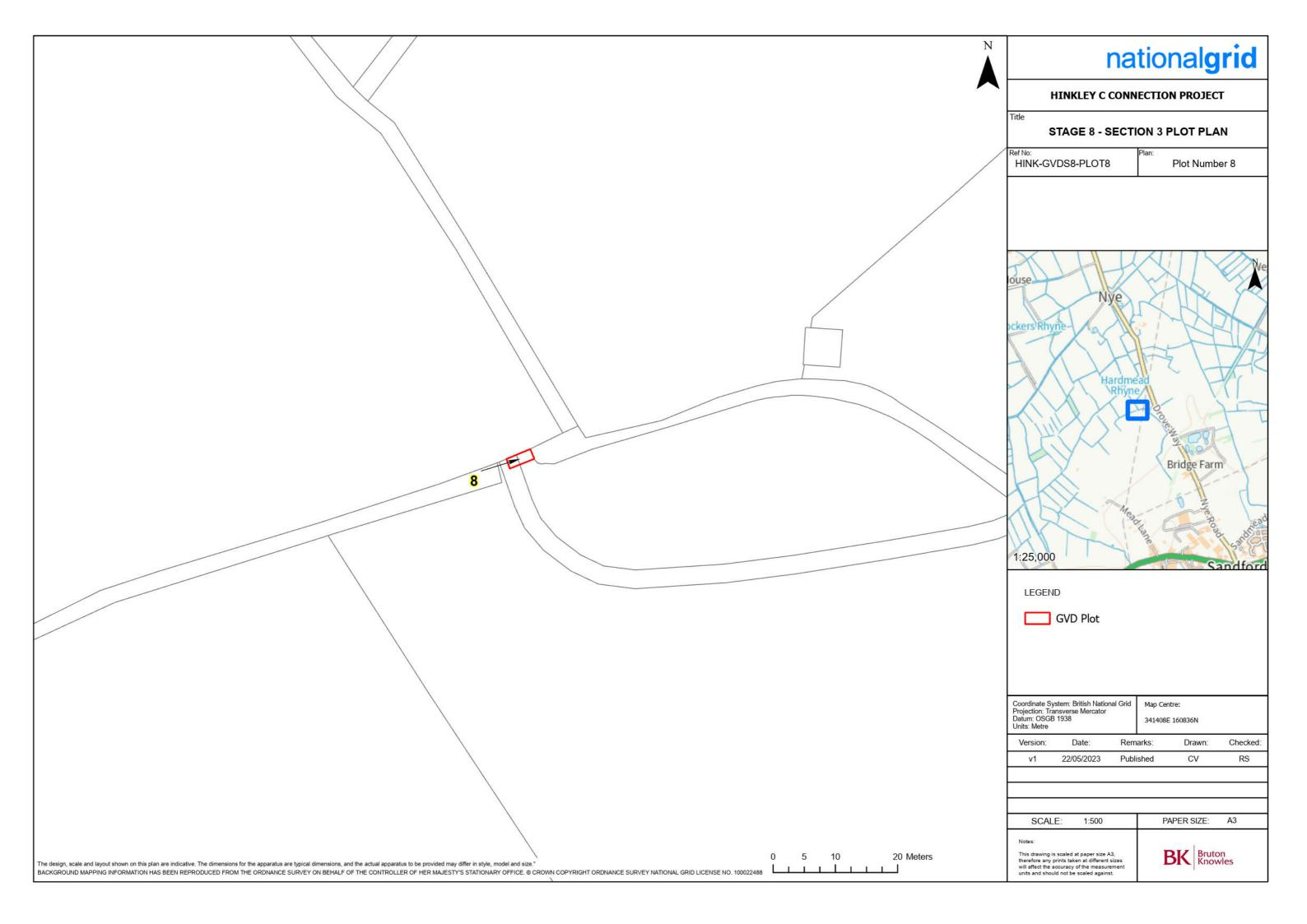


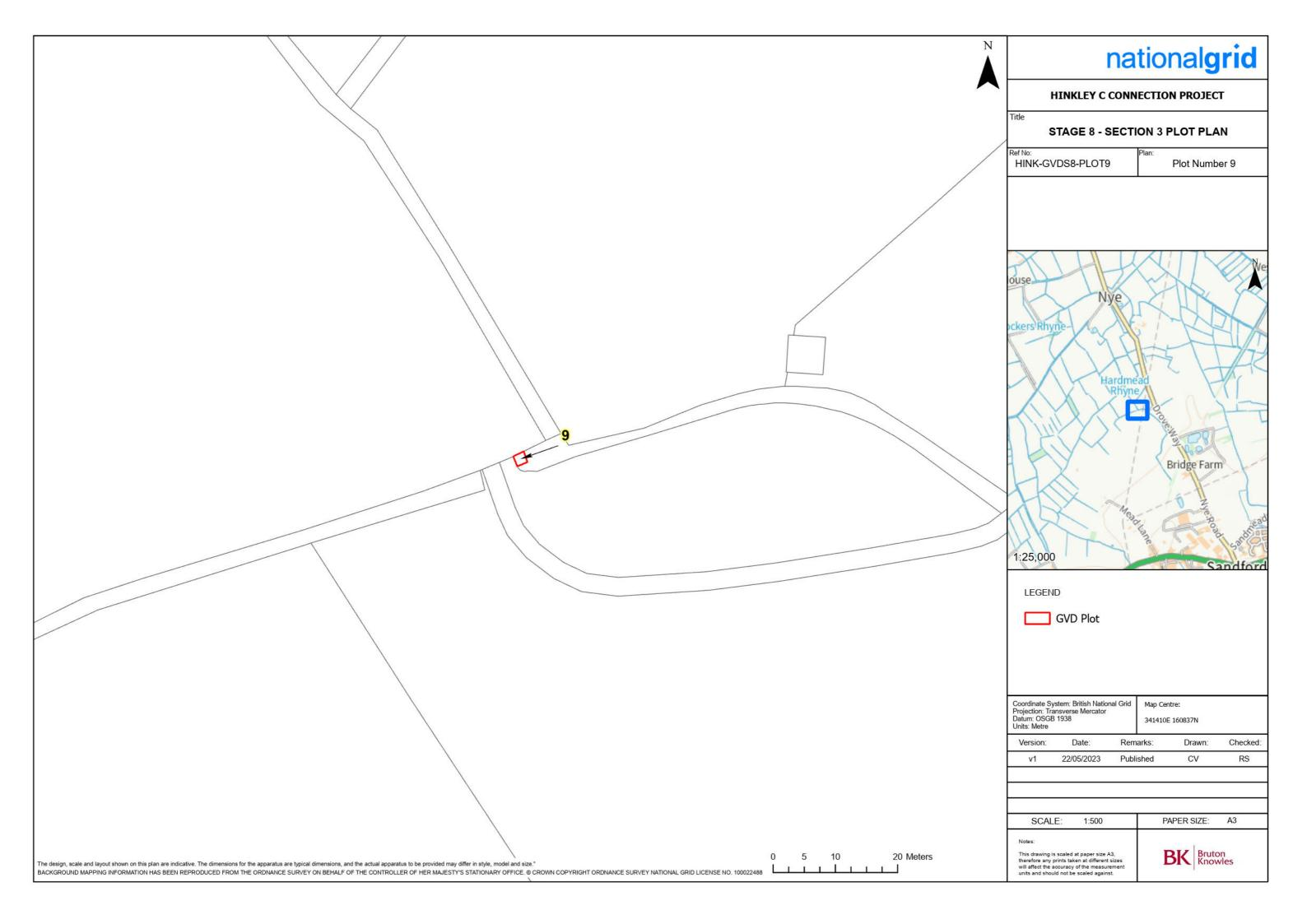


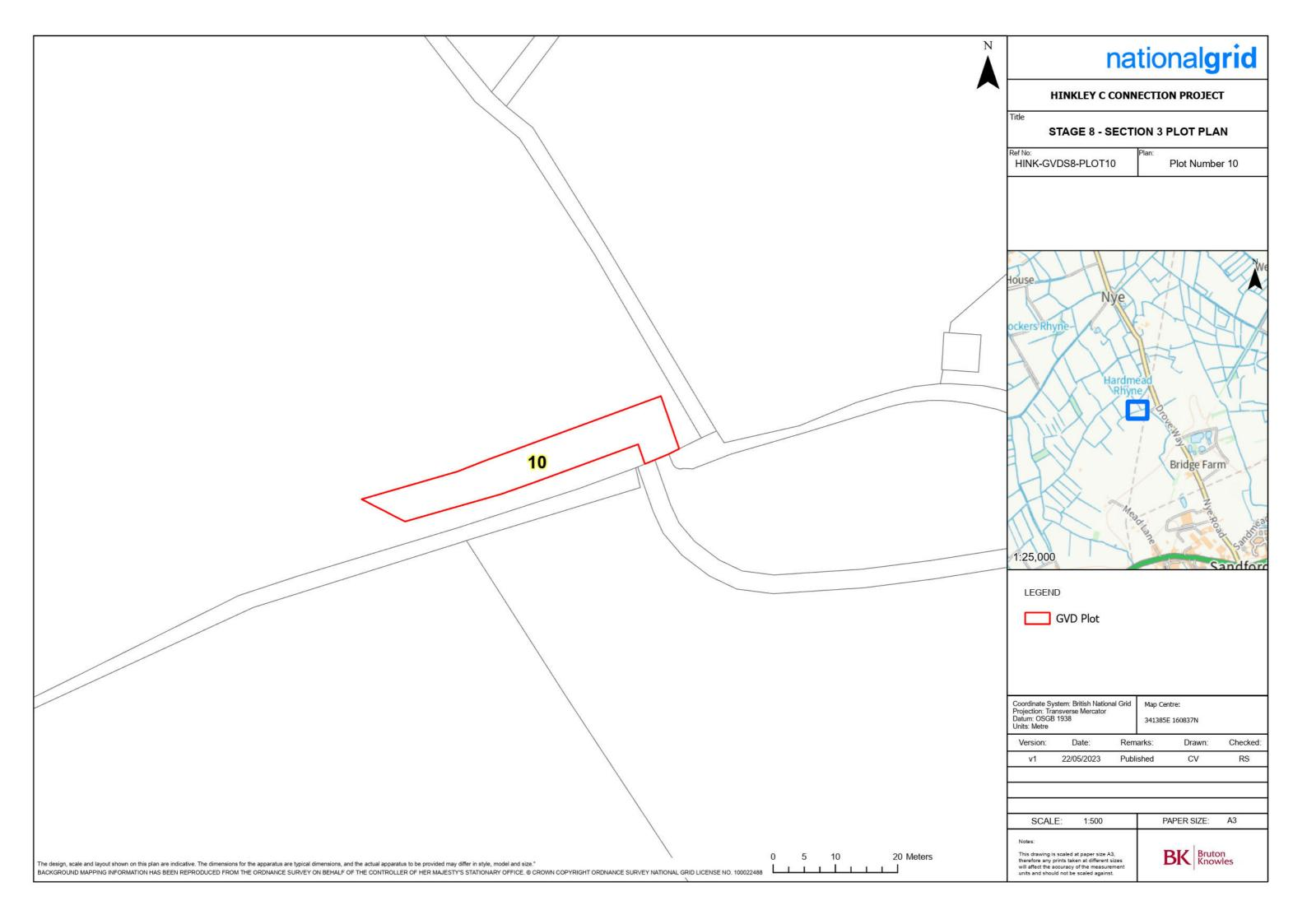


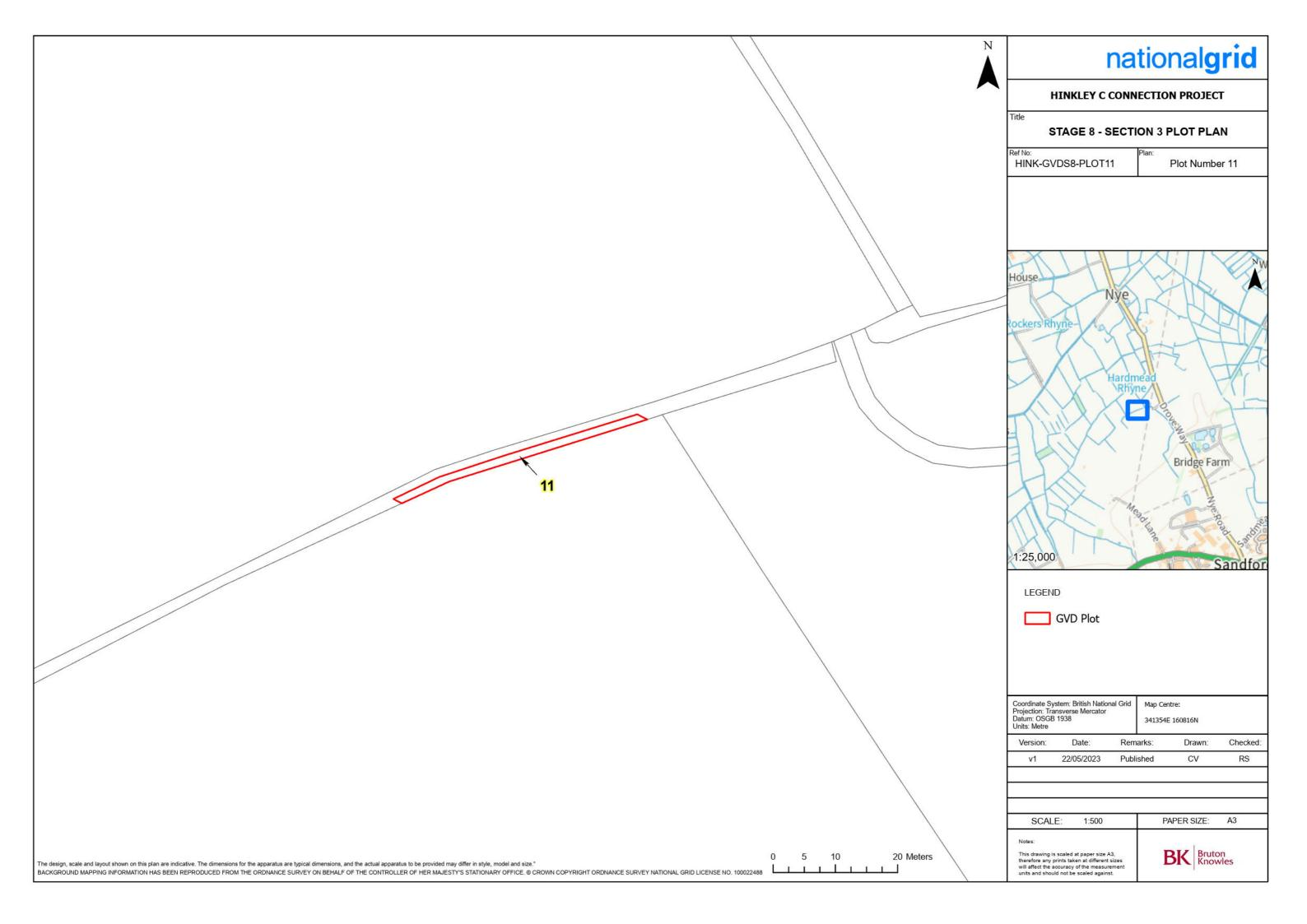




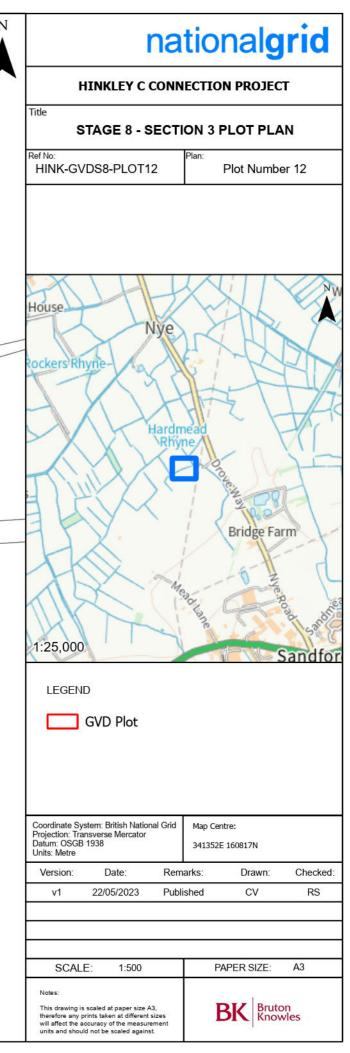


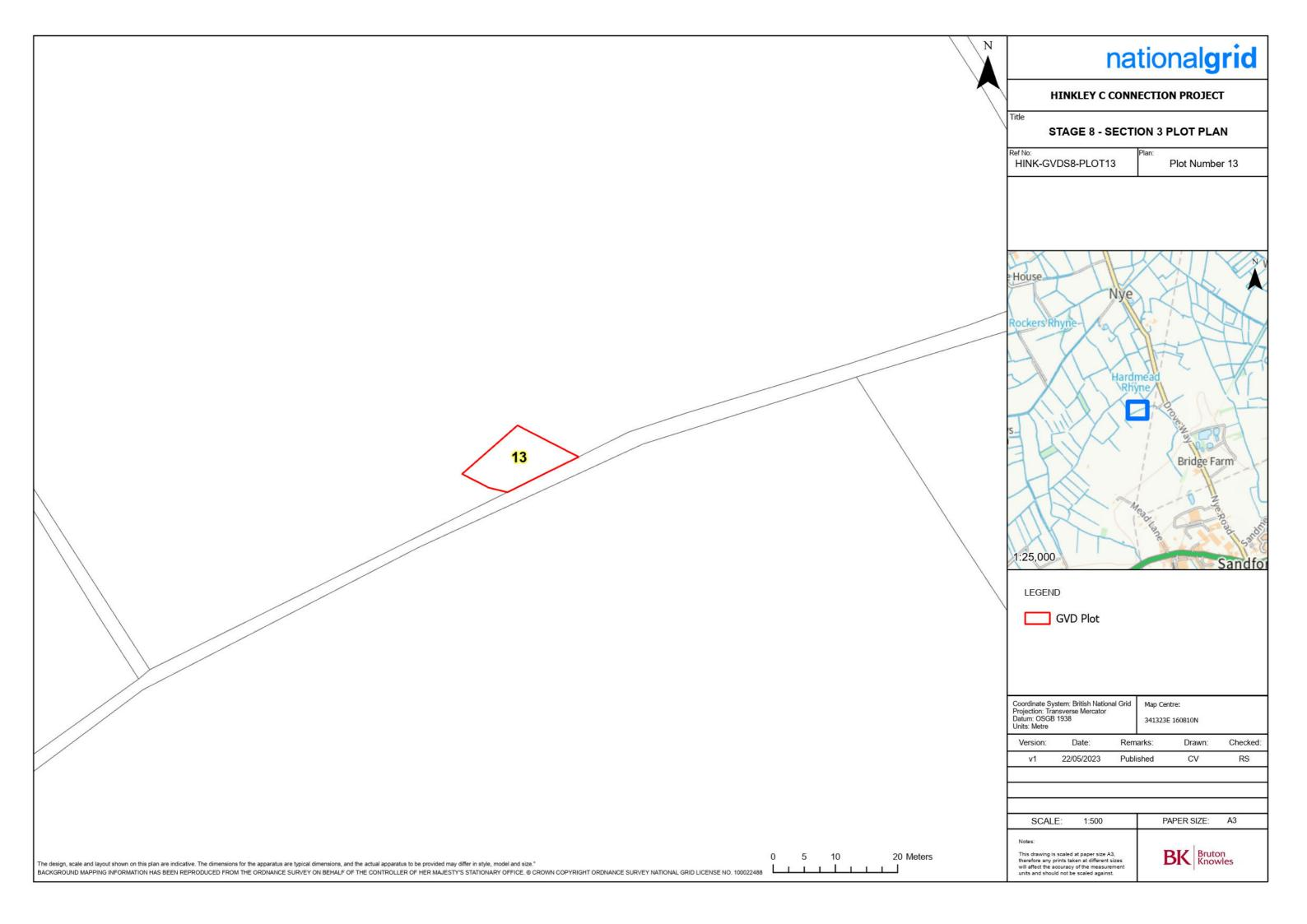


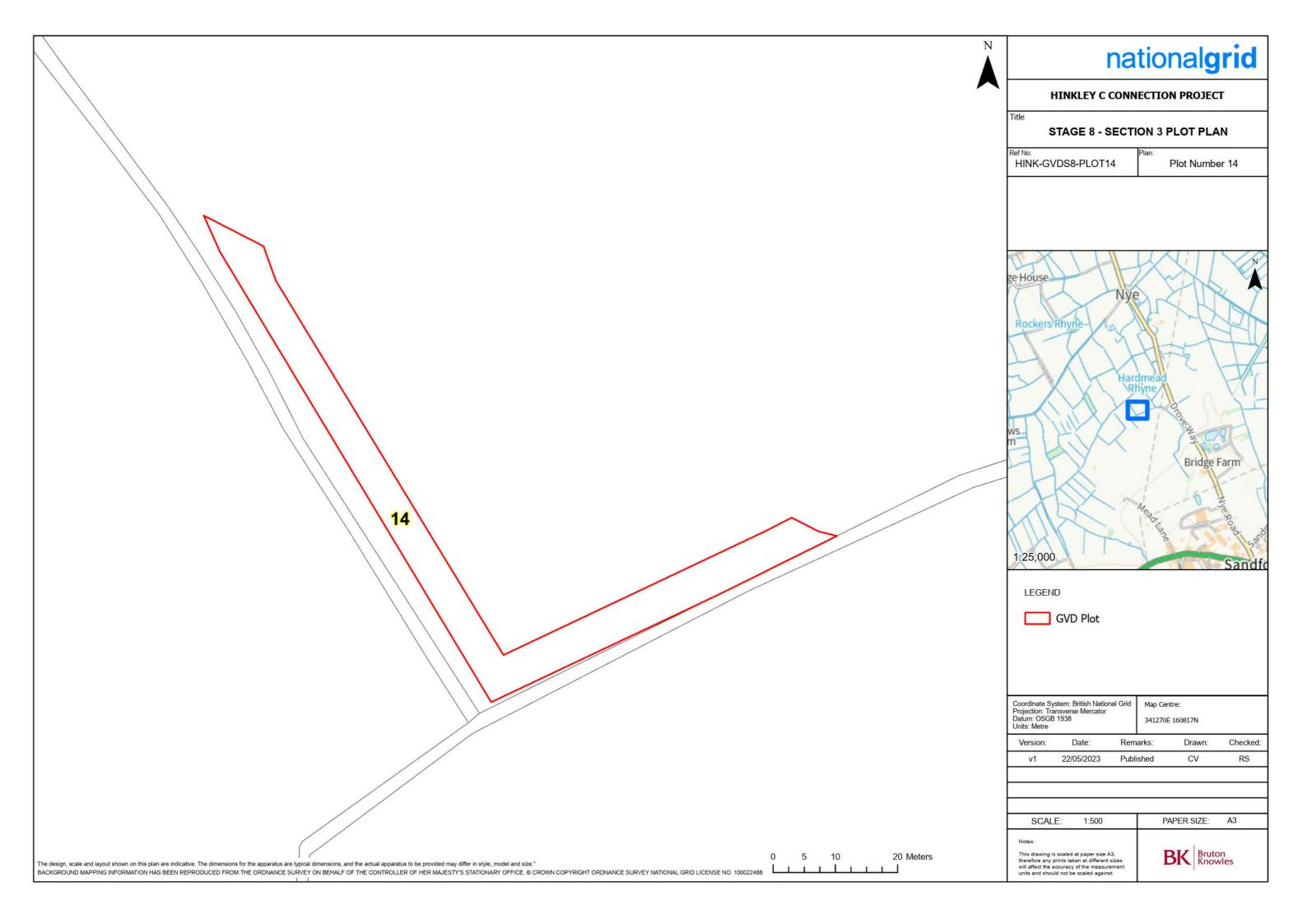


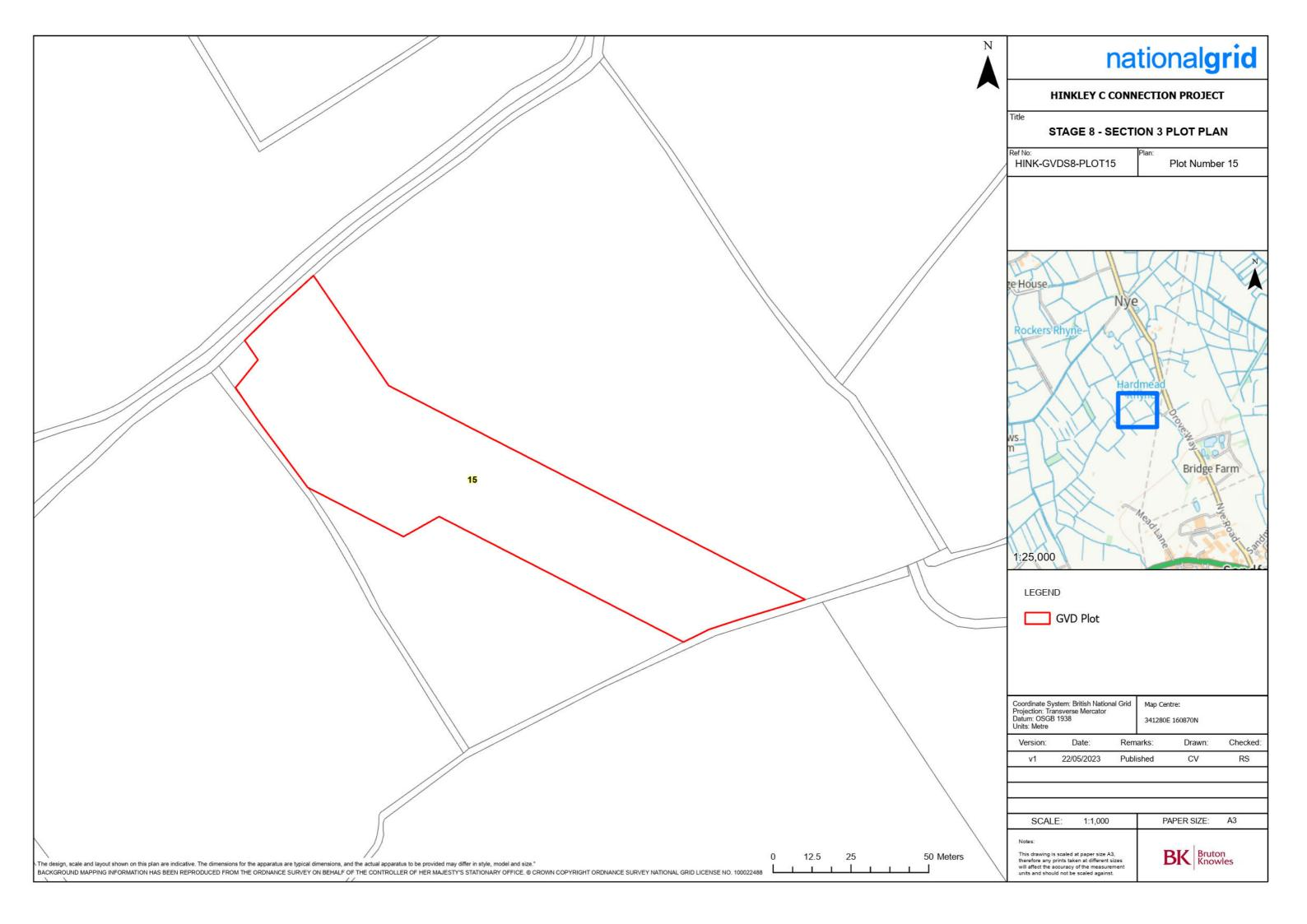


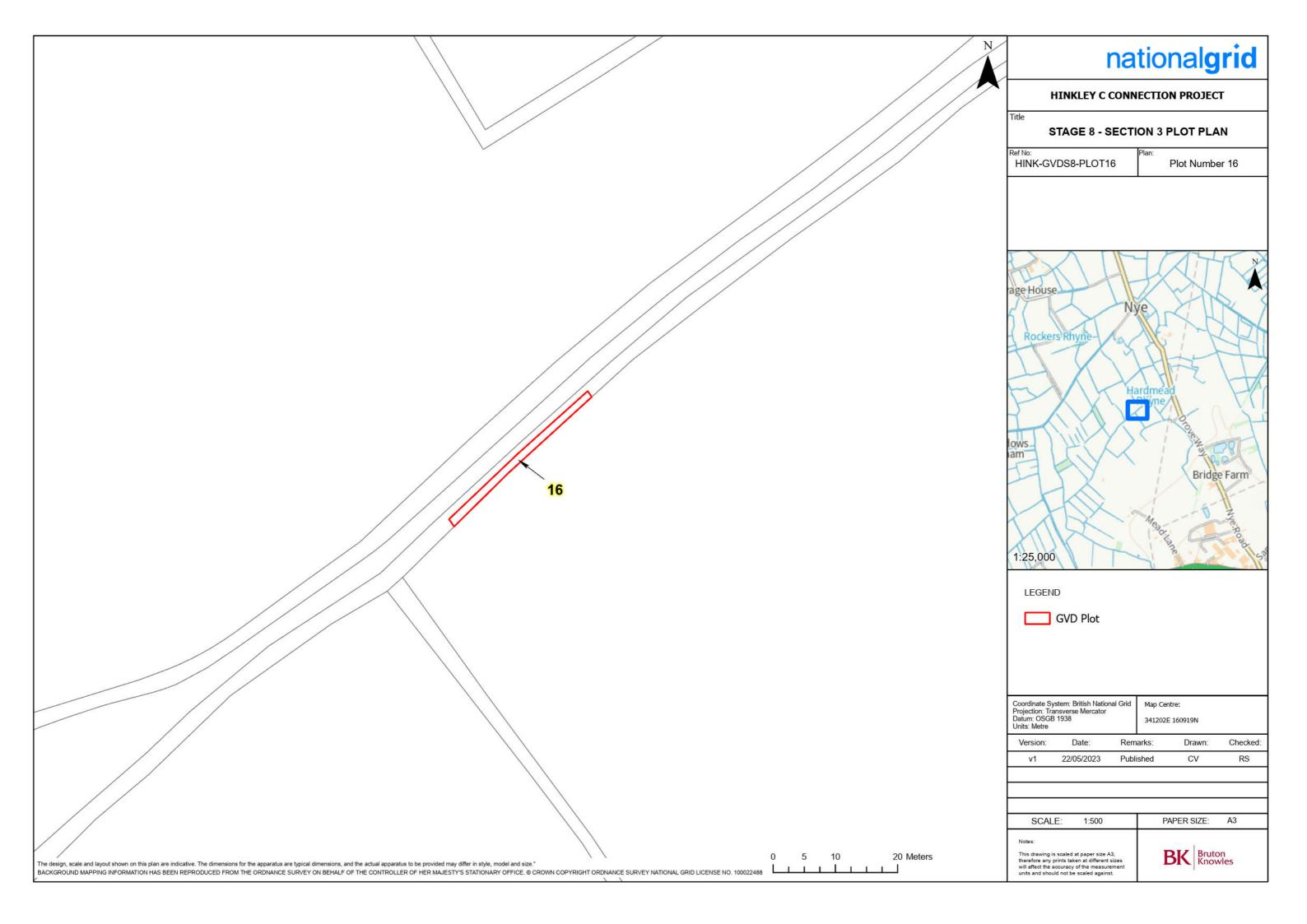
12	
The design, scale and layout shown on this plan are indicative. The dimensions for the apparatus are typical dimensions, and the actual apparatus to be provided may differ in style, model and size." BACKGROUND MAPPING INFORMATION HAS BEEN REPRODUCED FROM THE ORDNANCE SURVEY ON BEHALF OF THE CONTROLLER OF HER MAJESTY'S STATIONARY OFFICE. © CROWN COPYRIGHT ORDNANCE SURVEY NATION	0 5 10 20 Meters

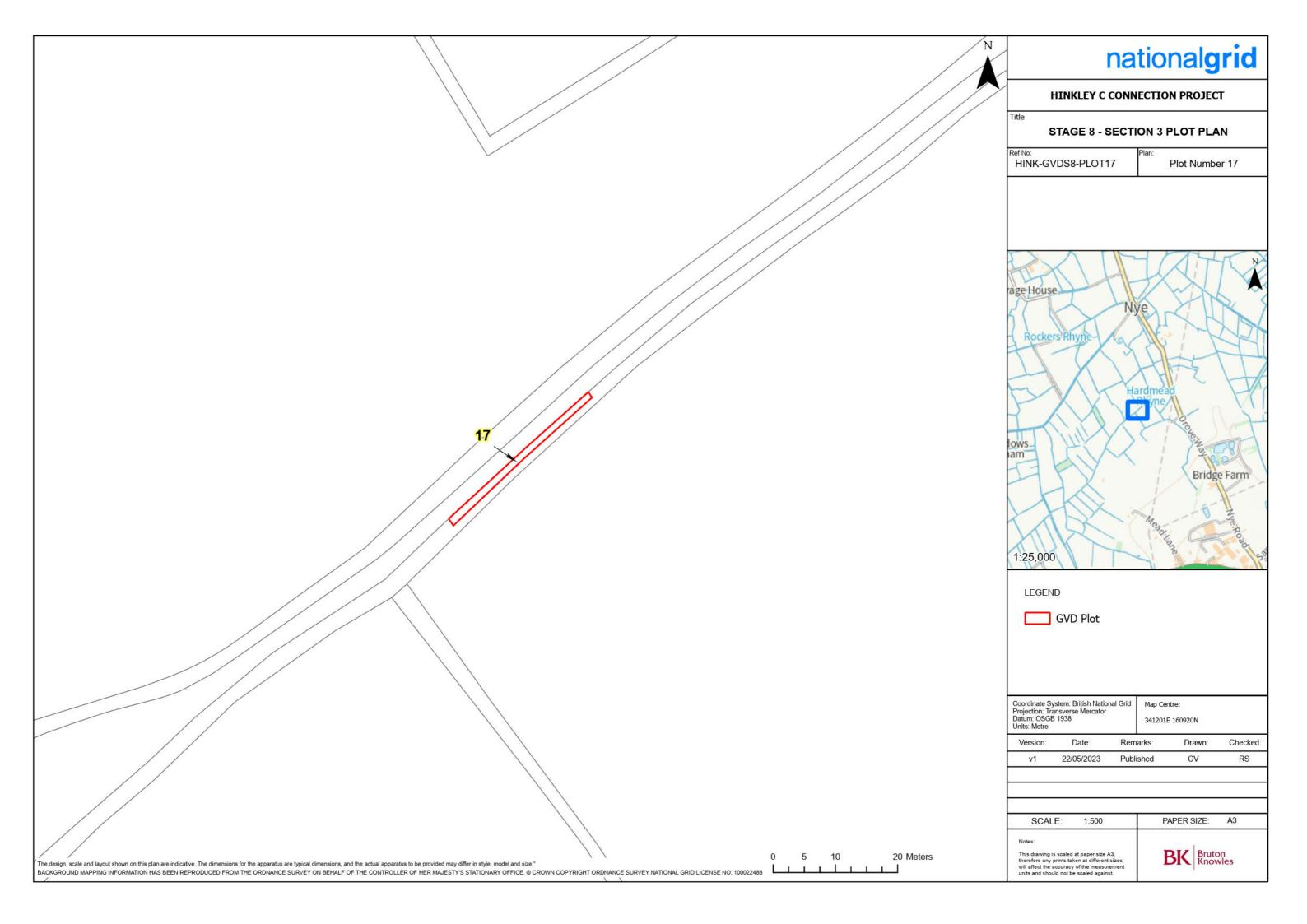


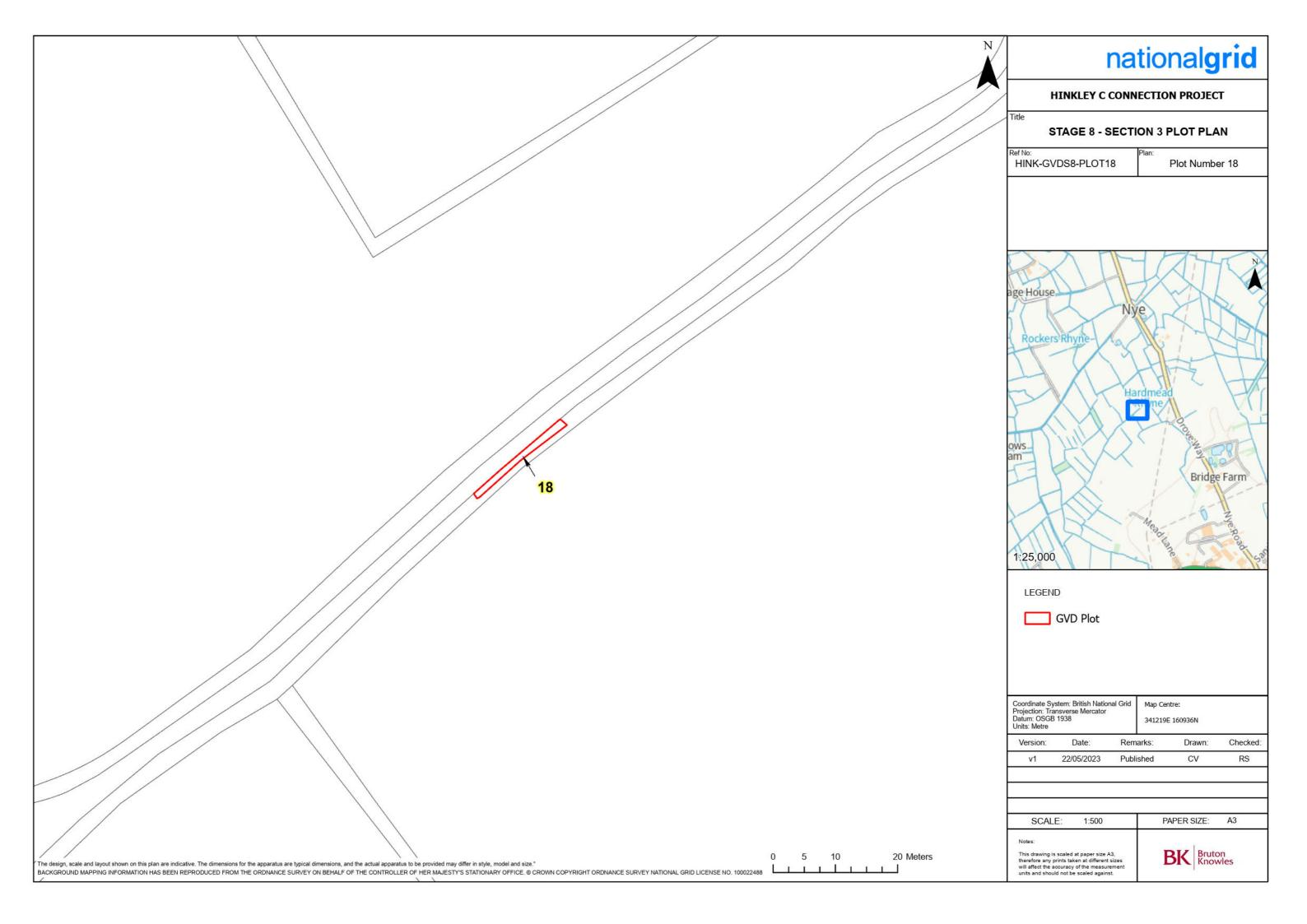


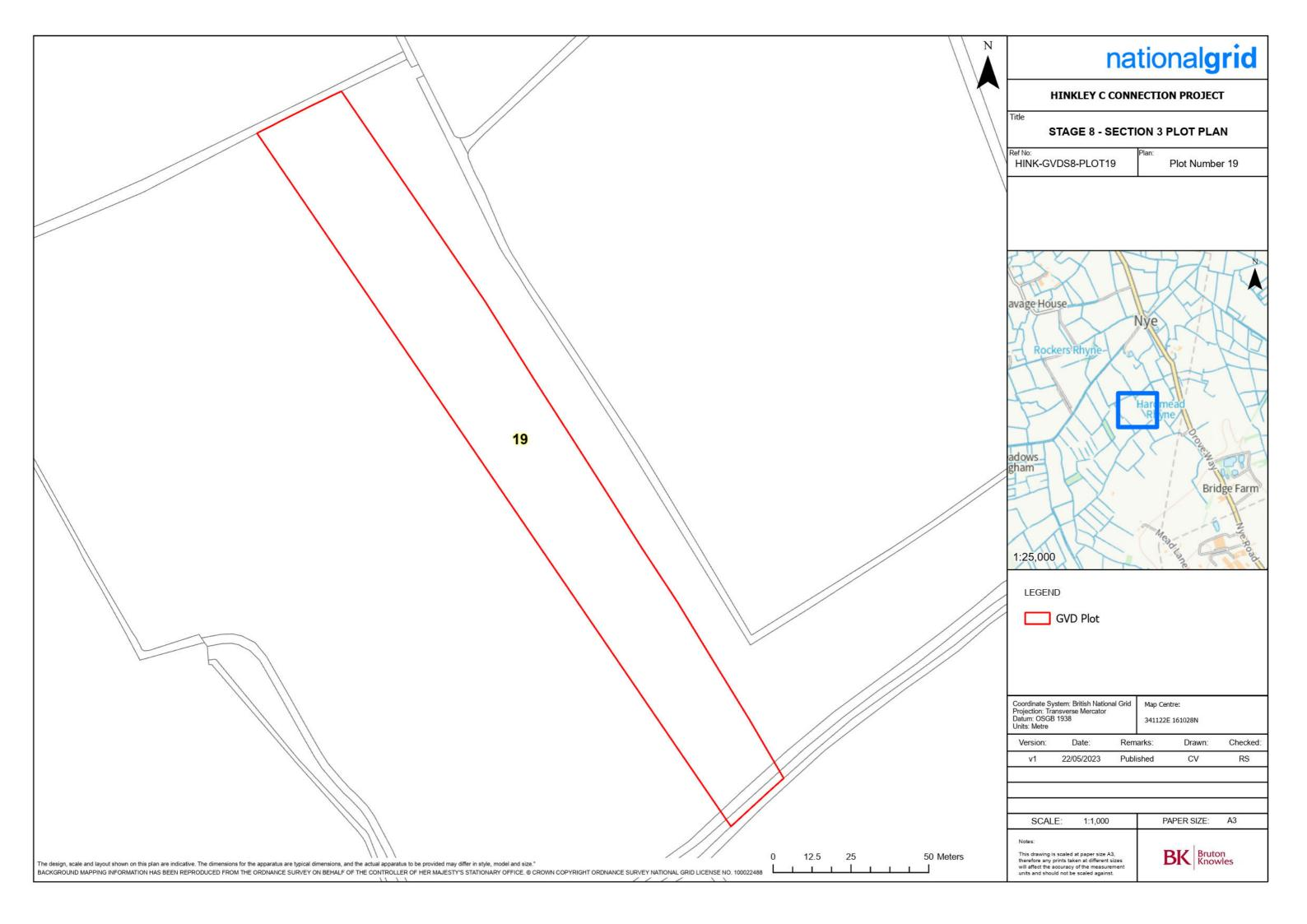


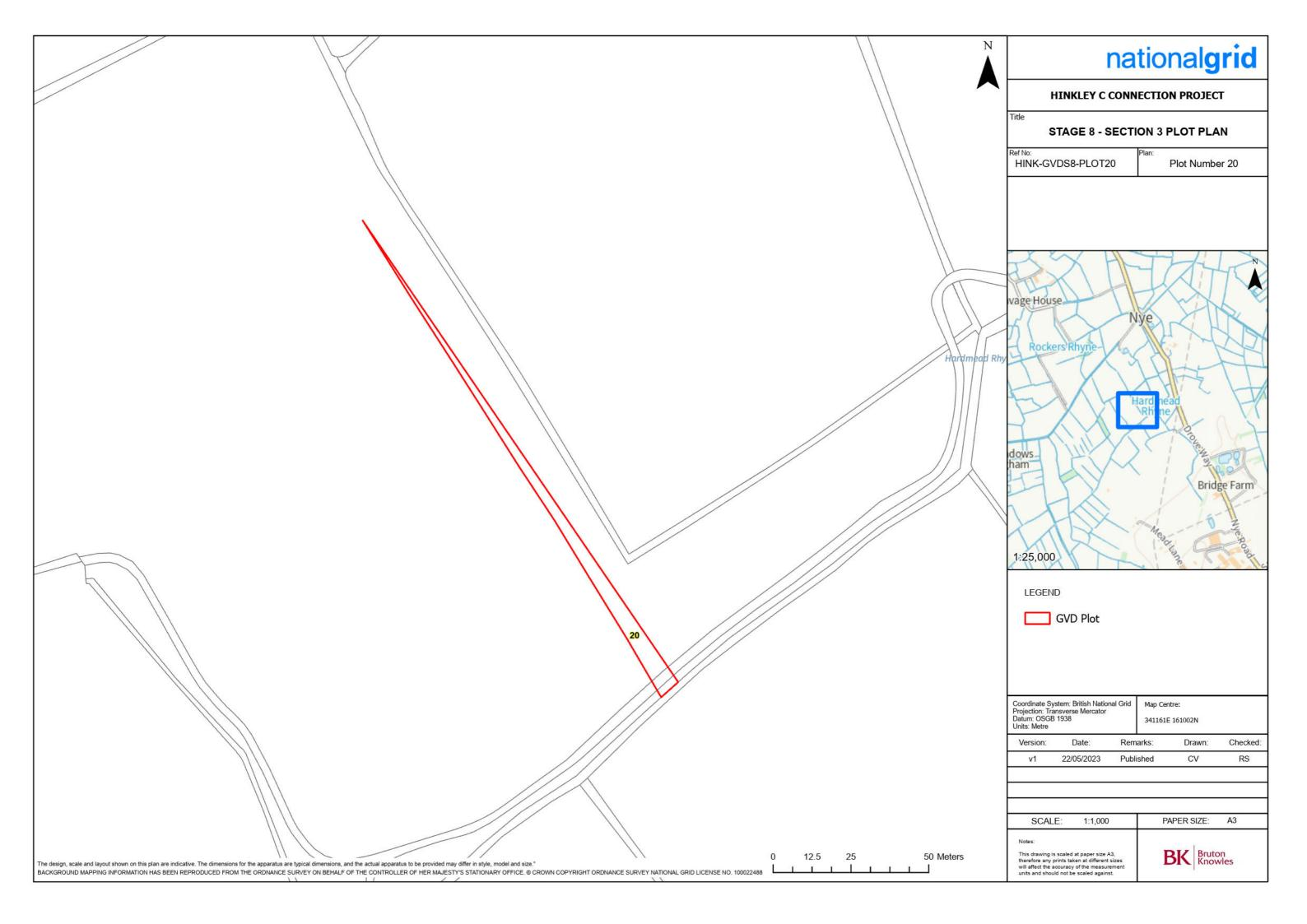


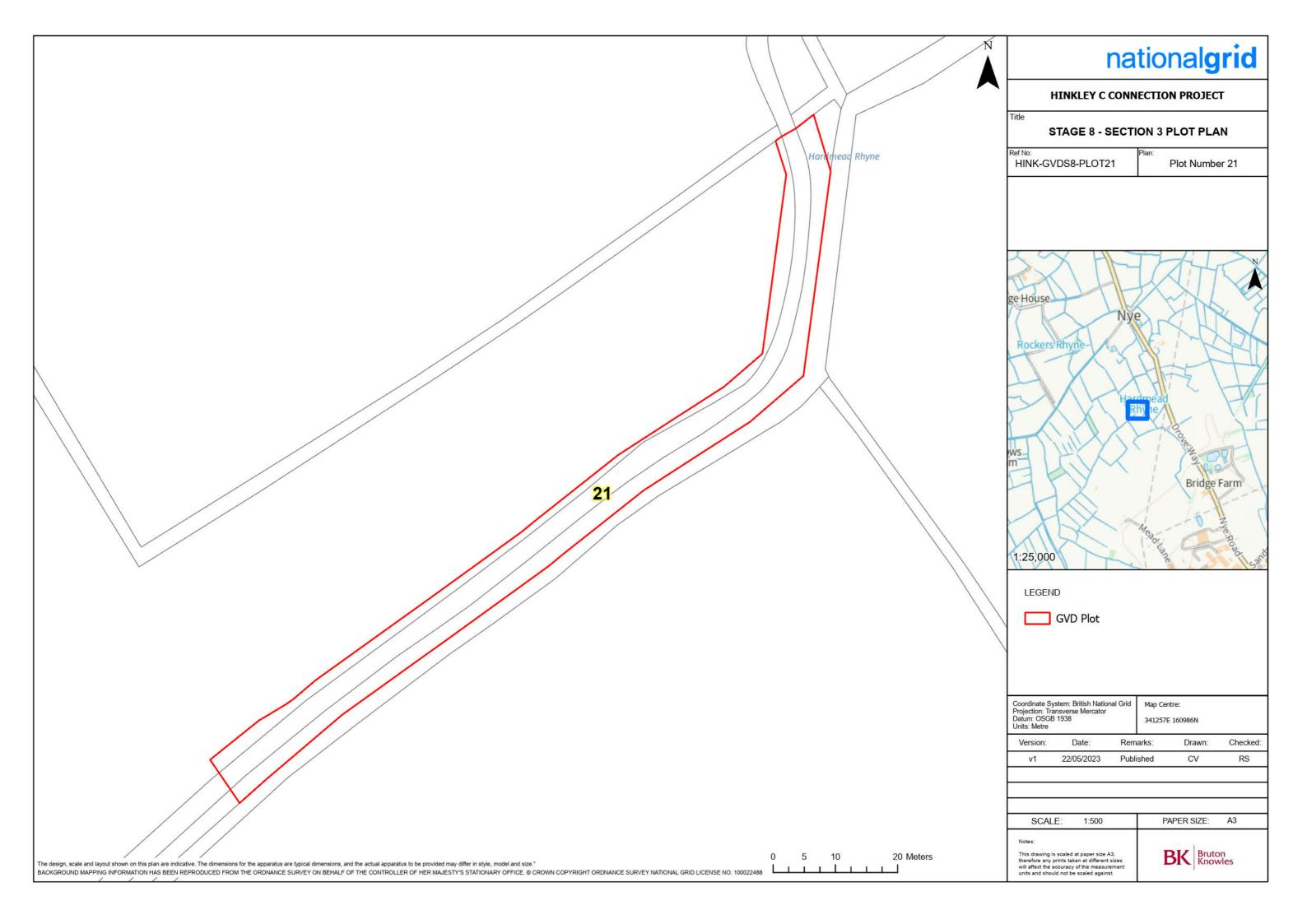


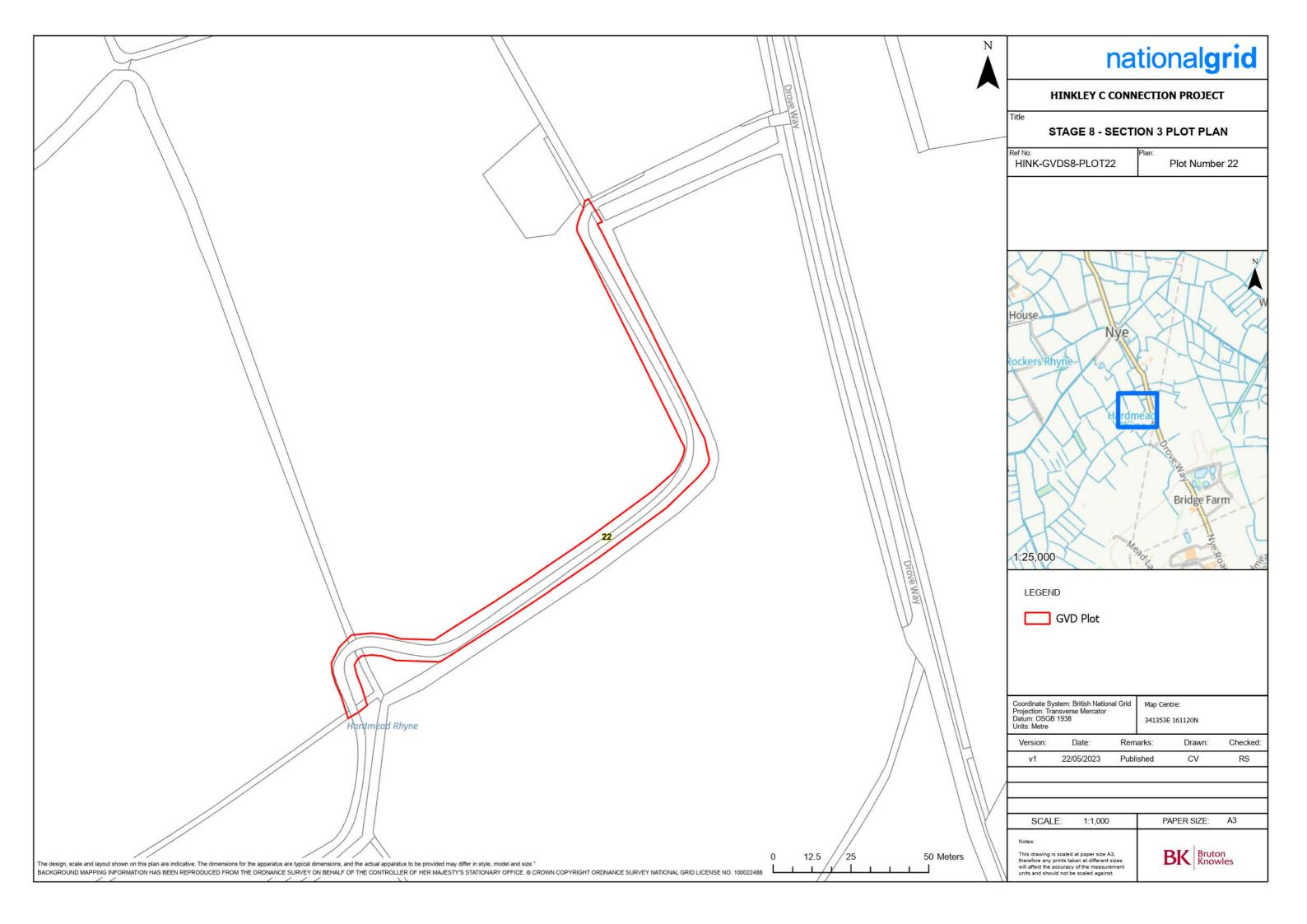


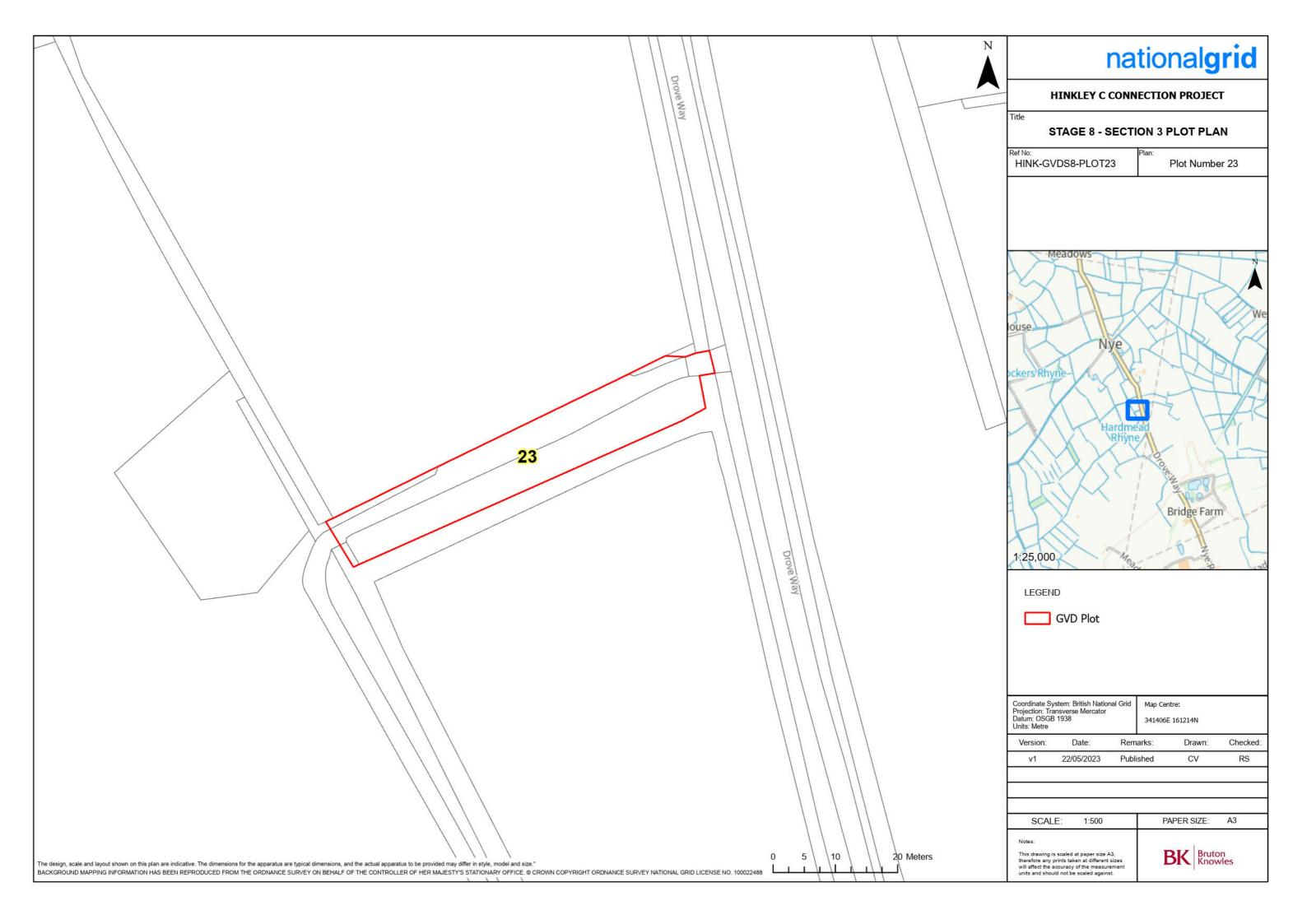


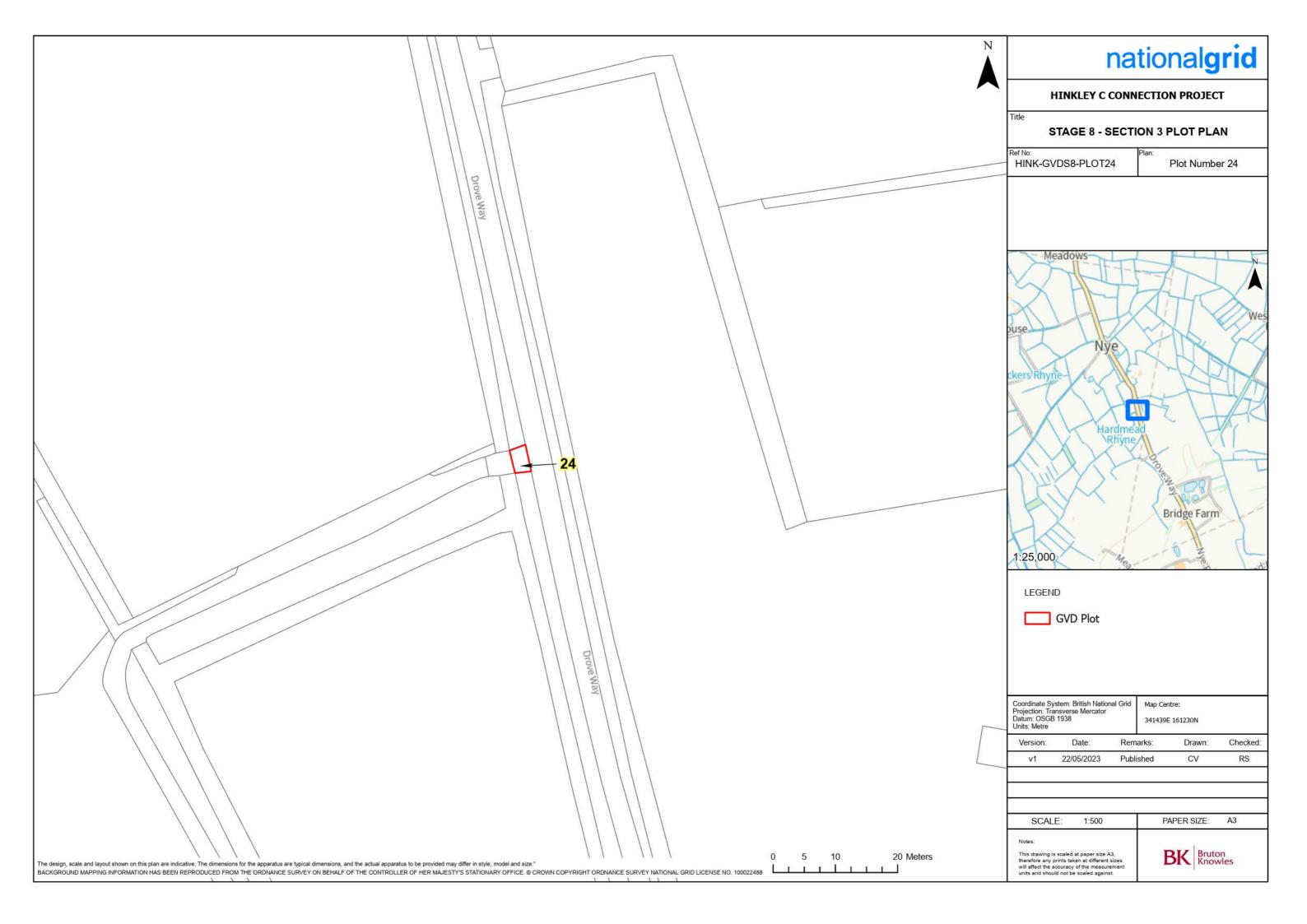


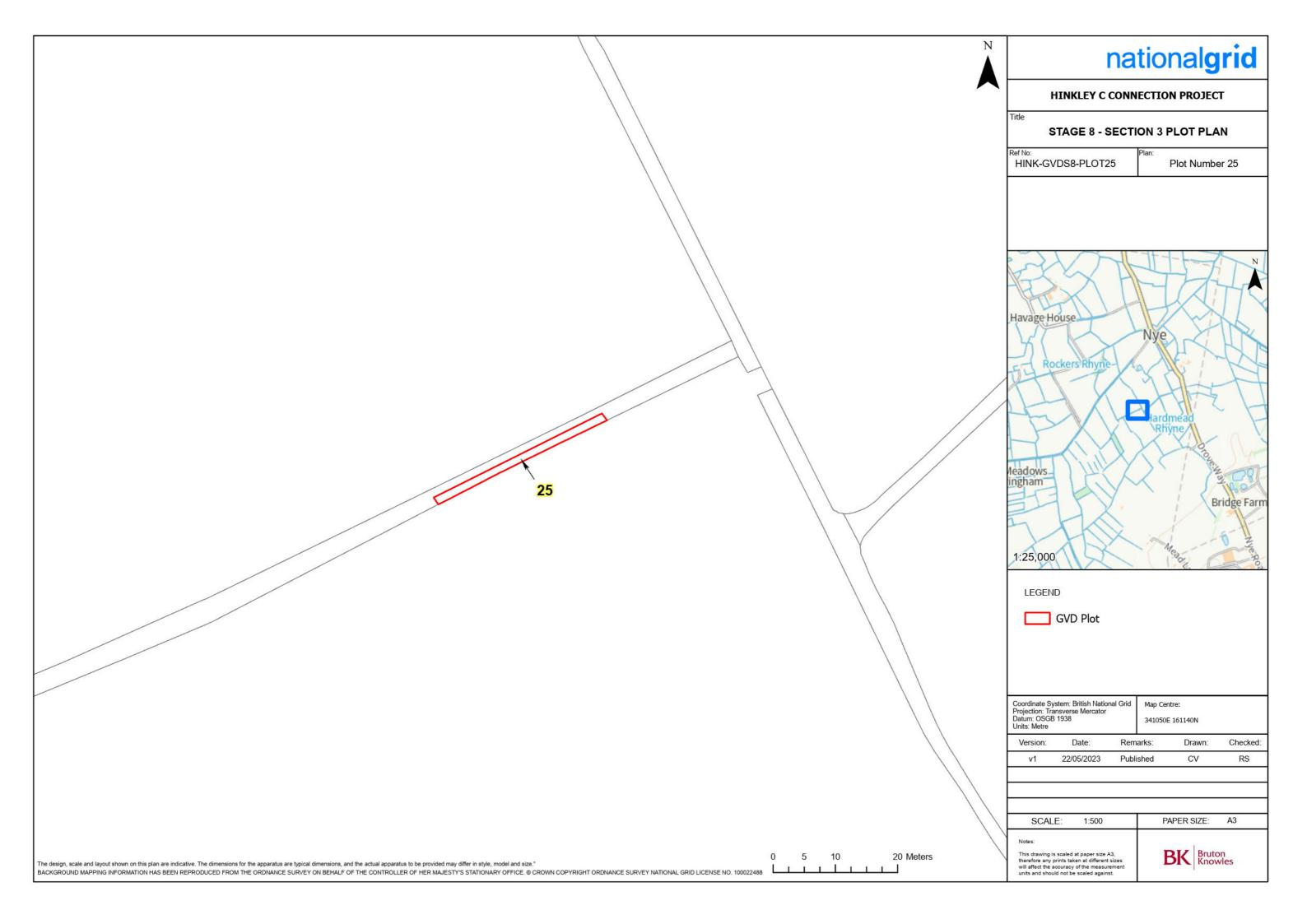




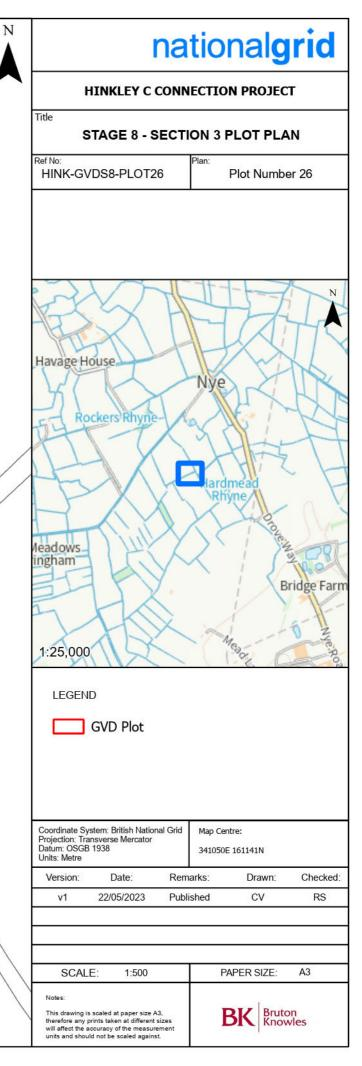


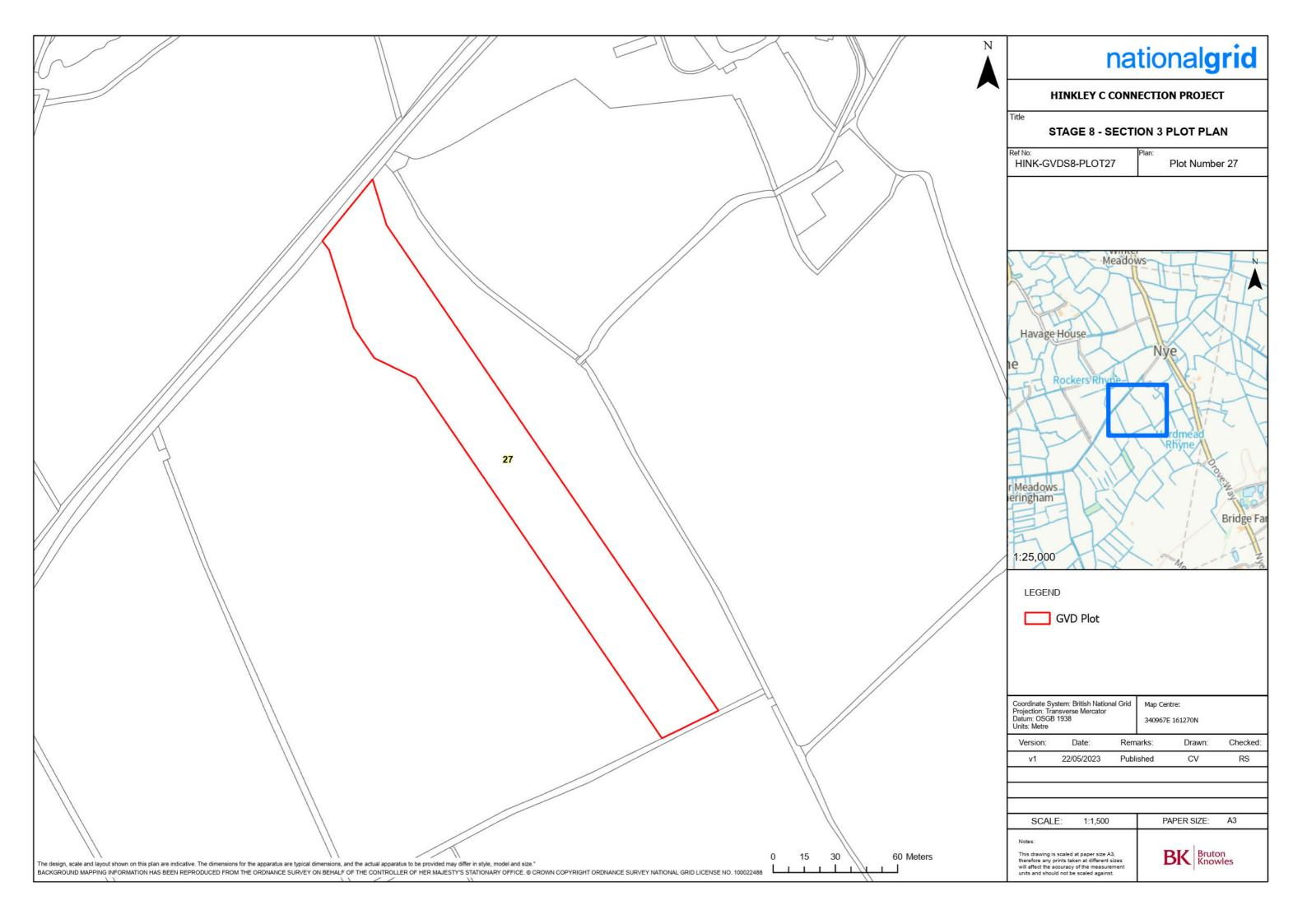


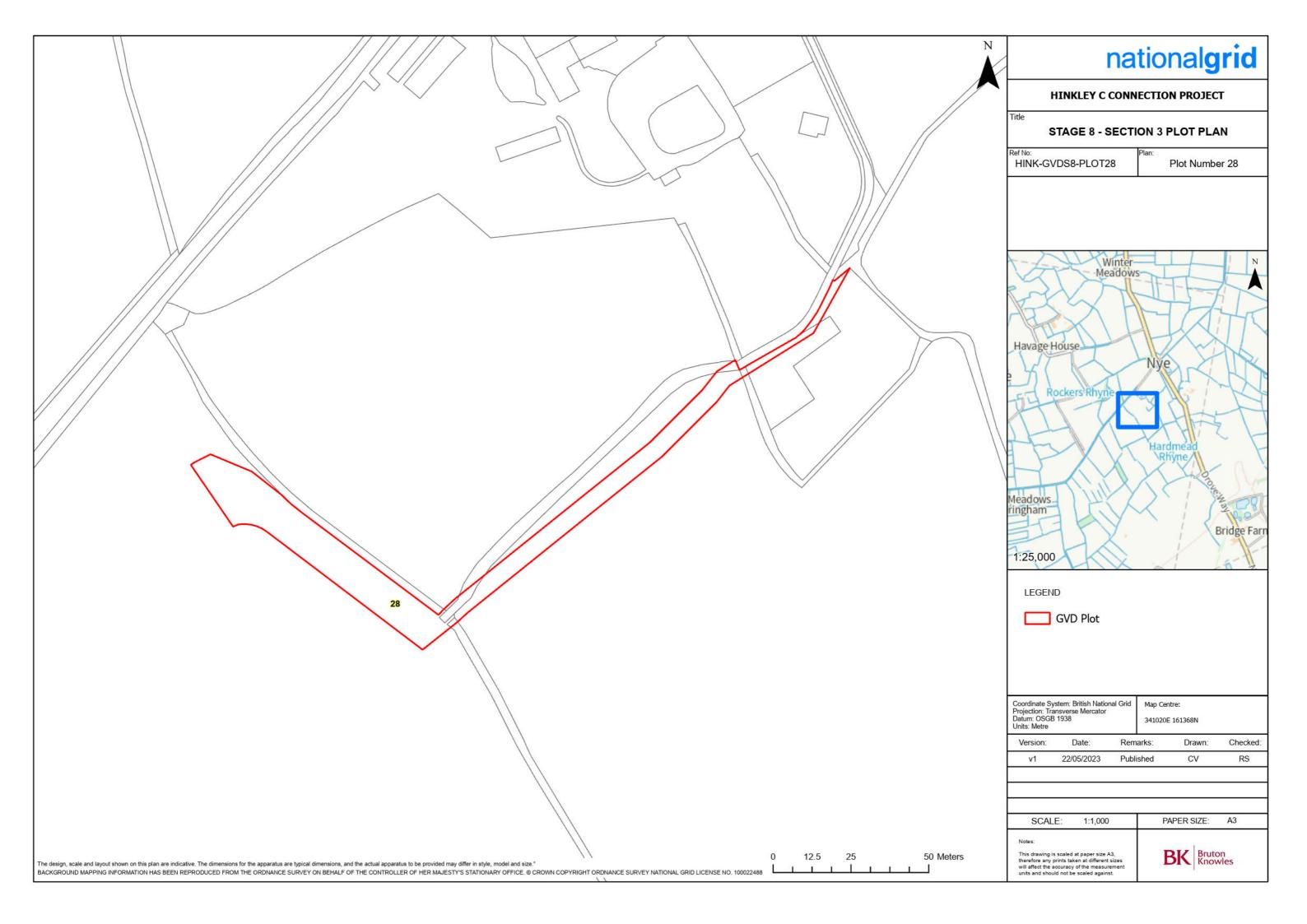


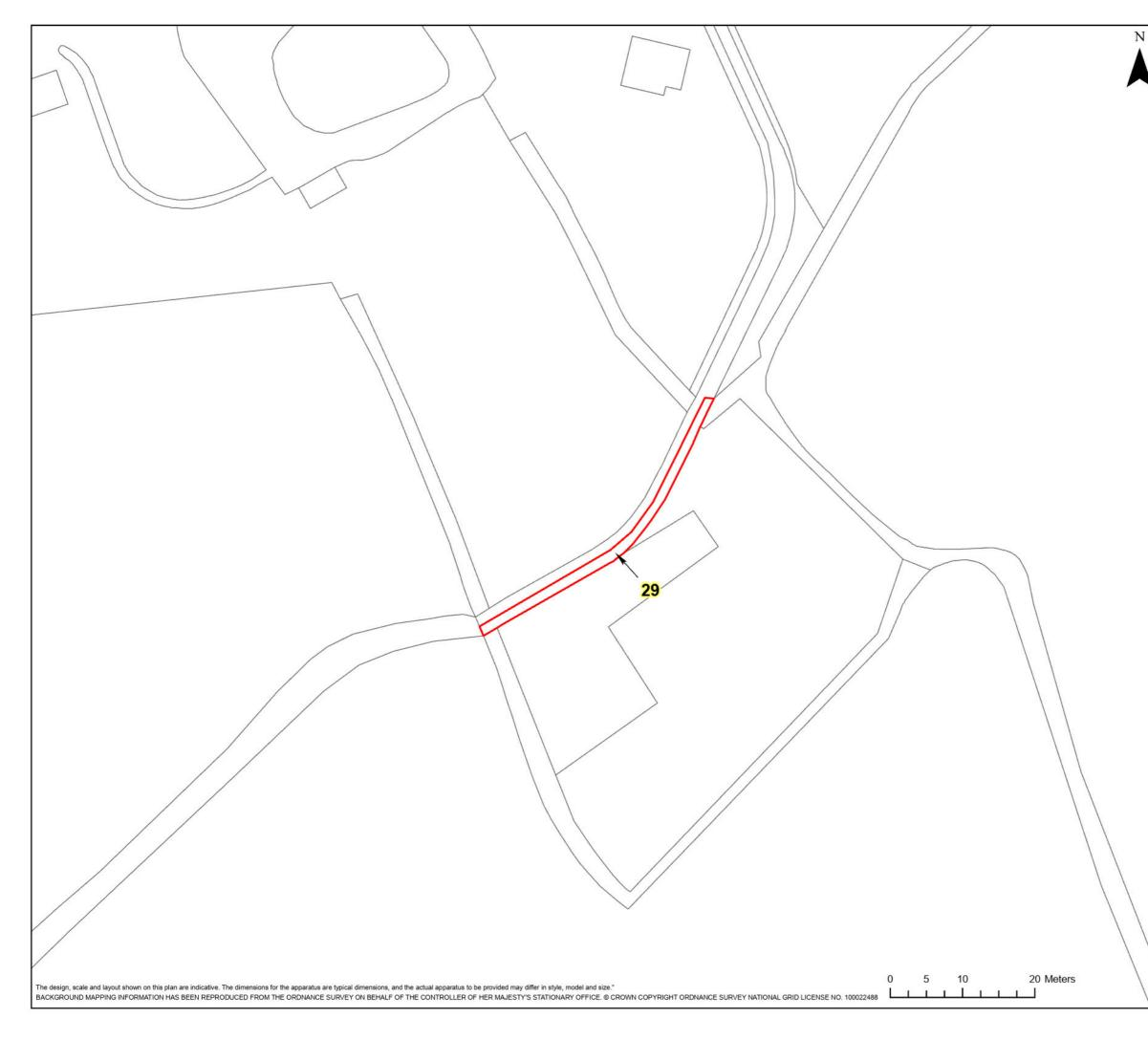


26	
esign, scale and layout shown on this plan are indicative. The dimensions for the apparatus are typical dimensions, and the actual apparatus to be provided may differ in style, model and size.* GROUND MAPPING INFORMATION HAS BEEN REPRODUCED FROM THE ORDNANCE SURVEY ON BEHALF OF THE CONTROLLER OF HER MAJESTY'S STATIONARY OFFICE. © CROWN COPYRIGHT ORDNANCE SURVEY NATIONAL GRID LICEN	0 5 10 20 Meters

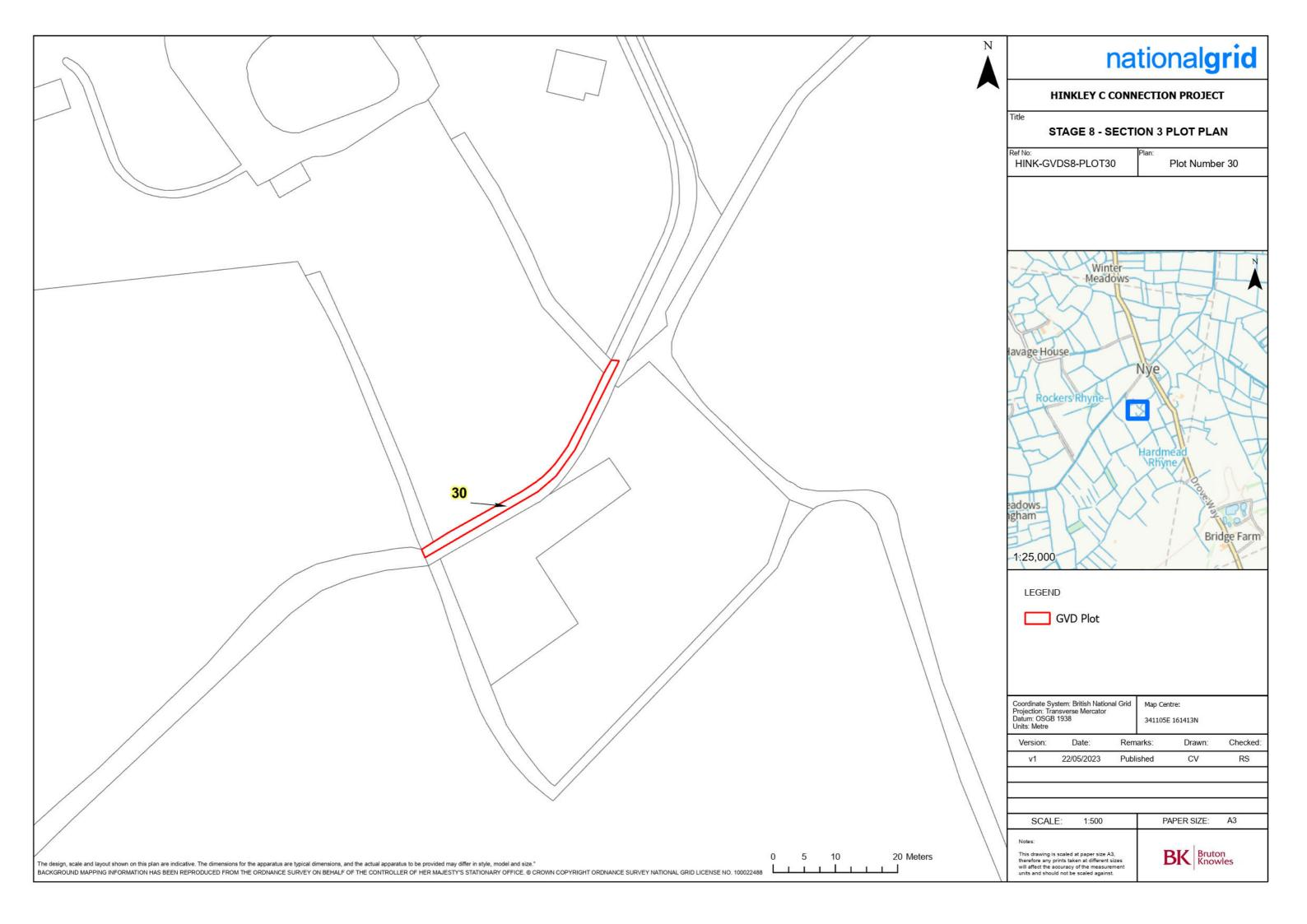


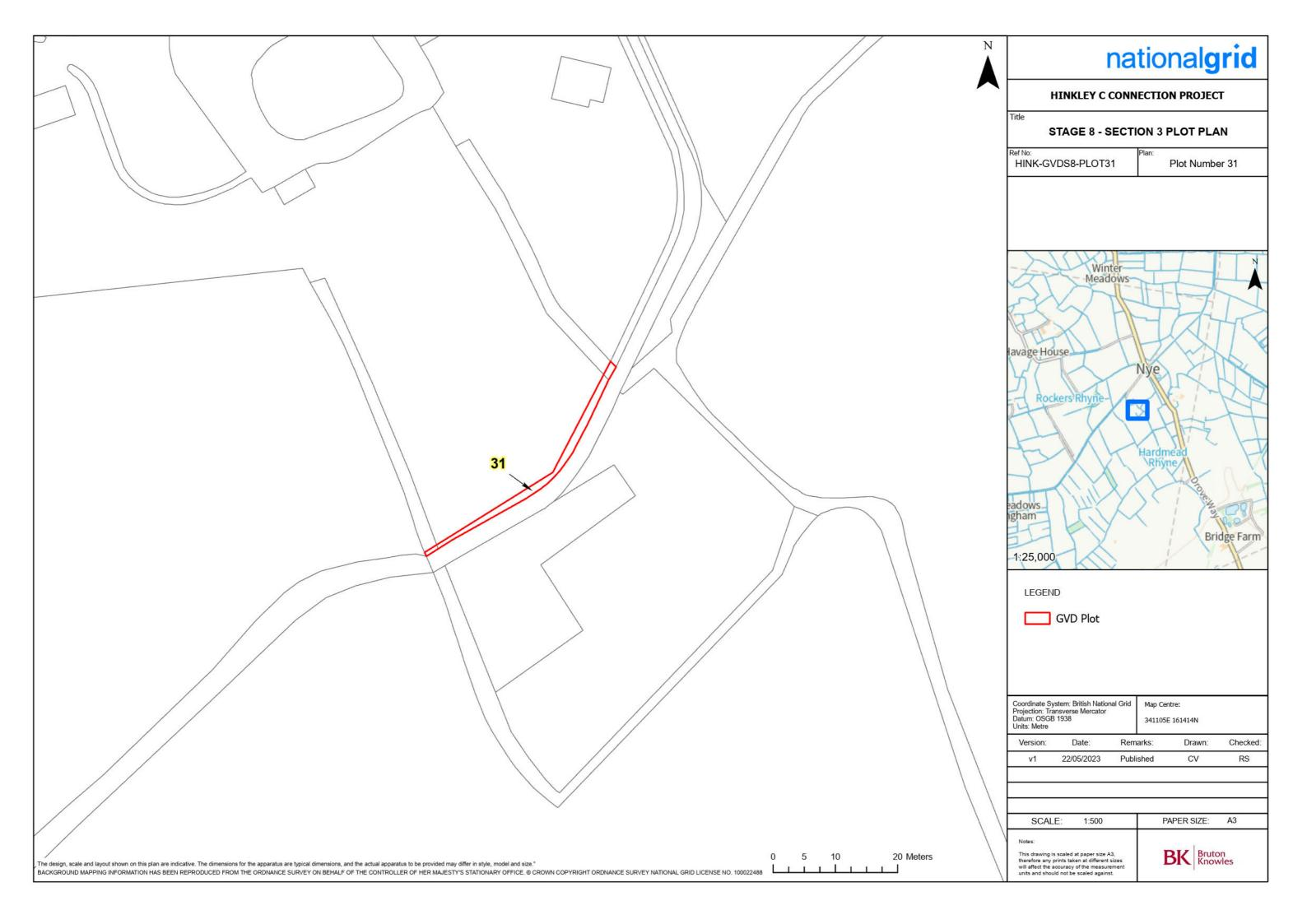


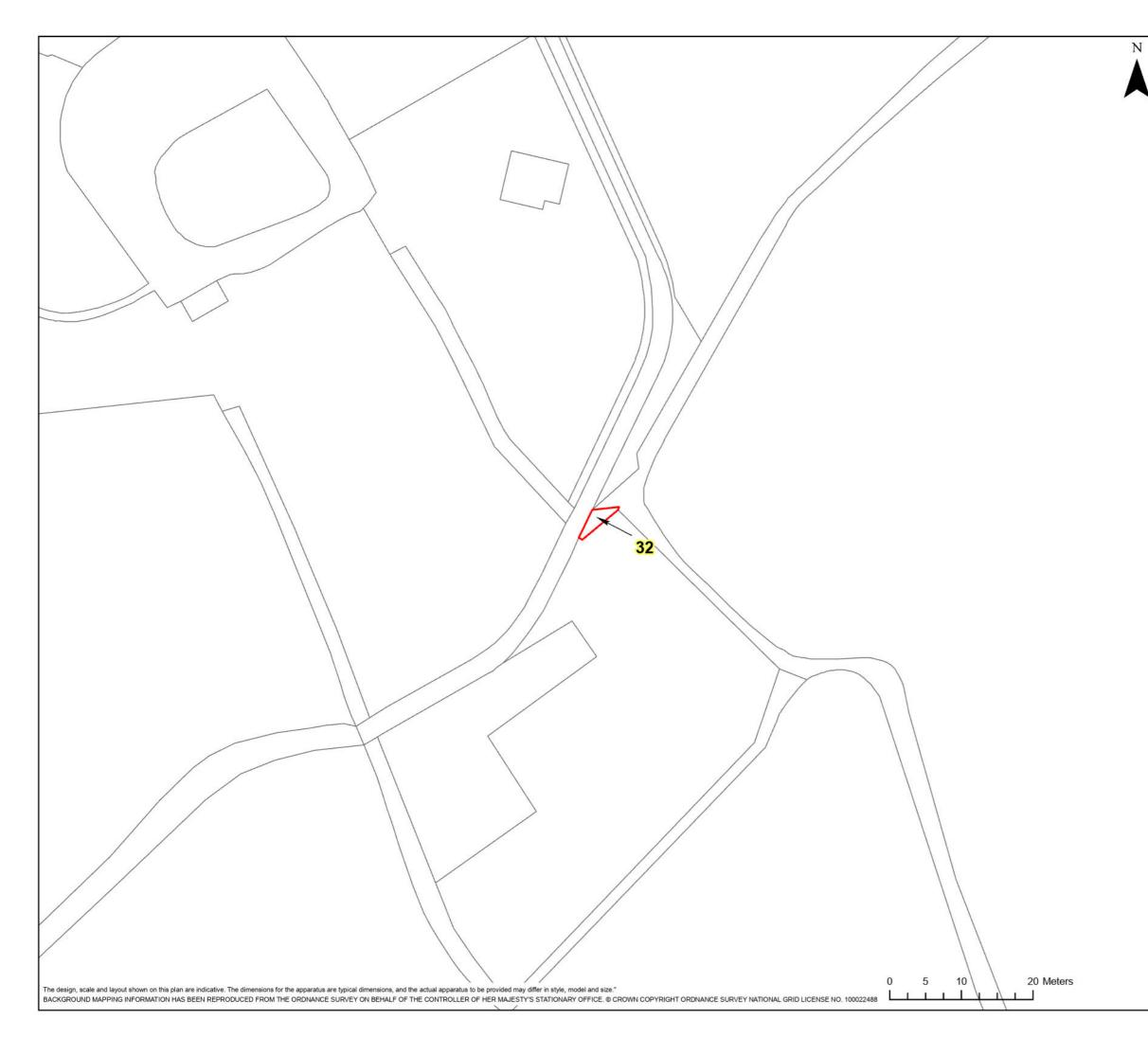


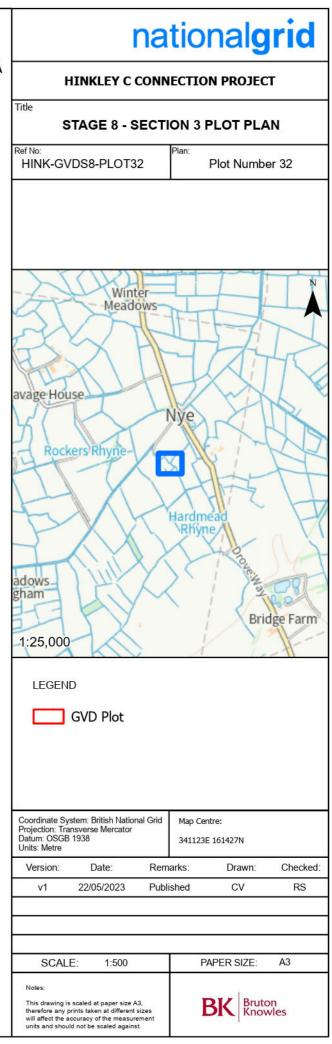


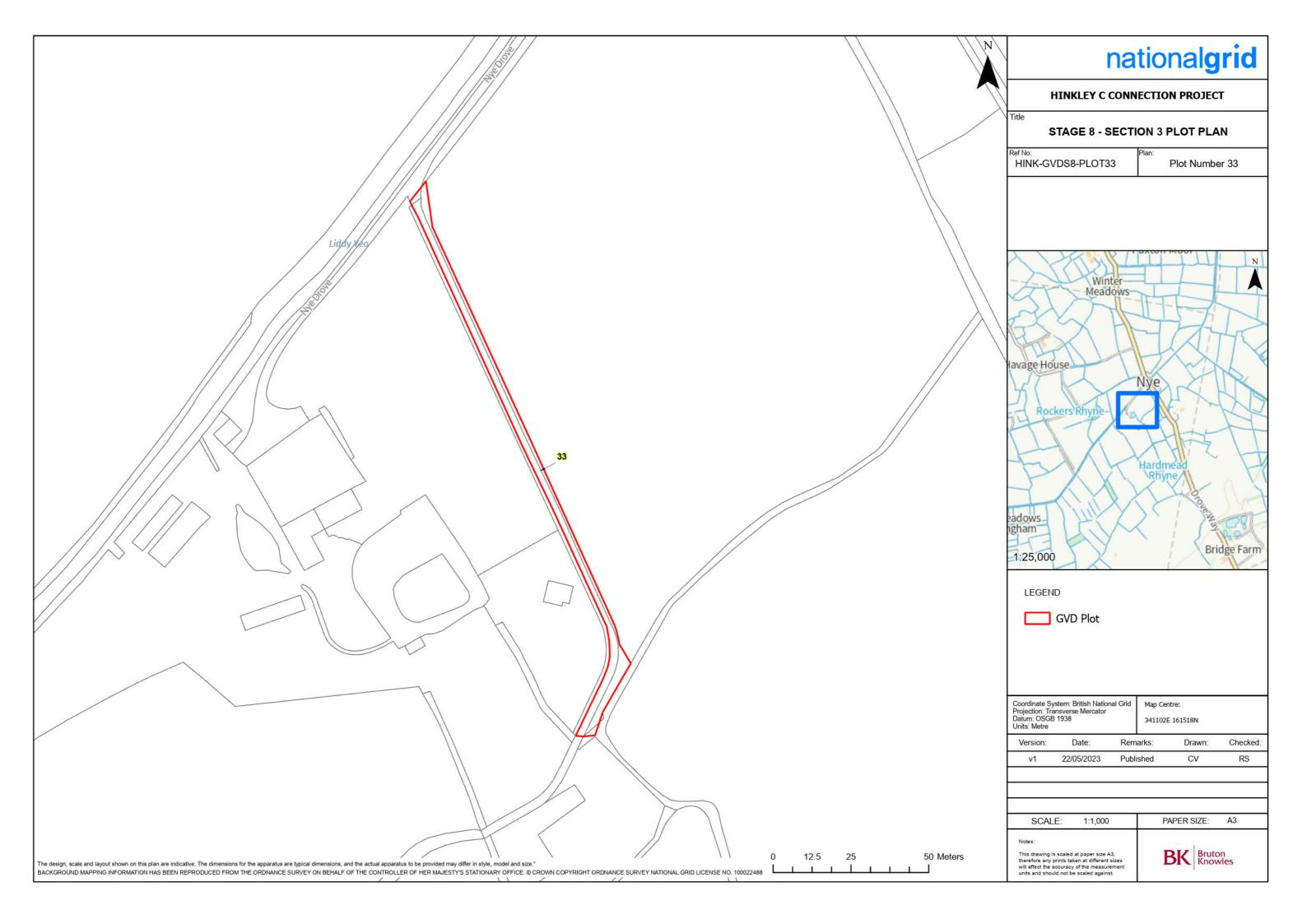


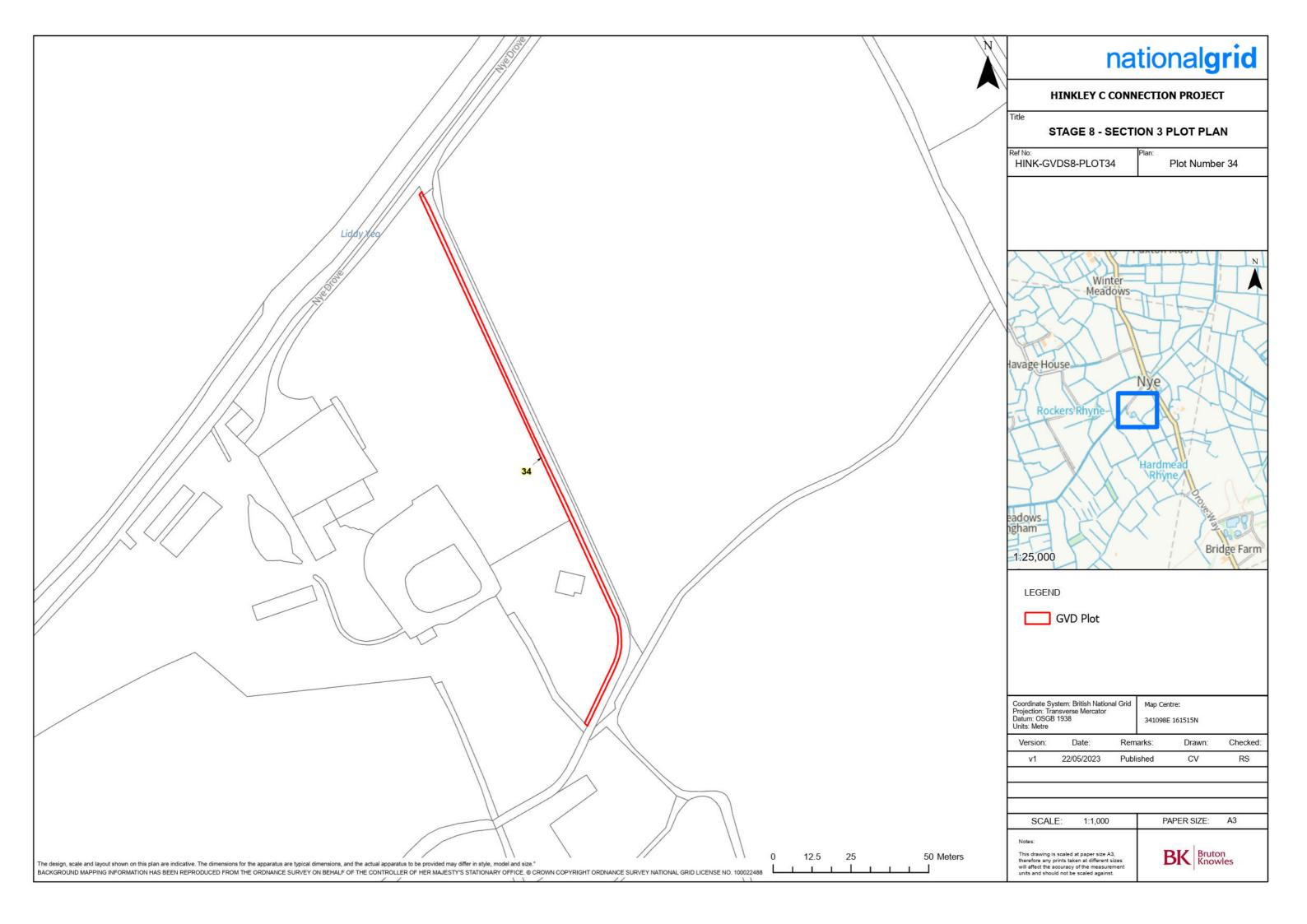


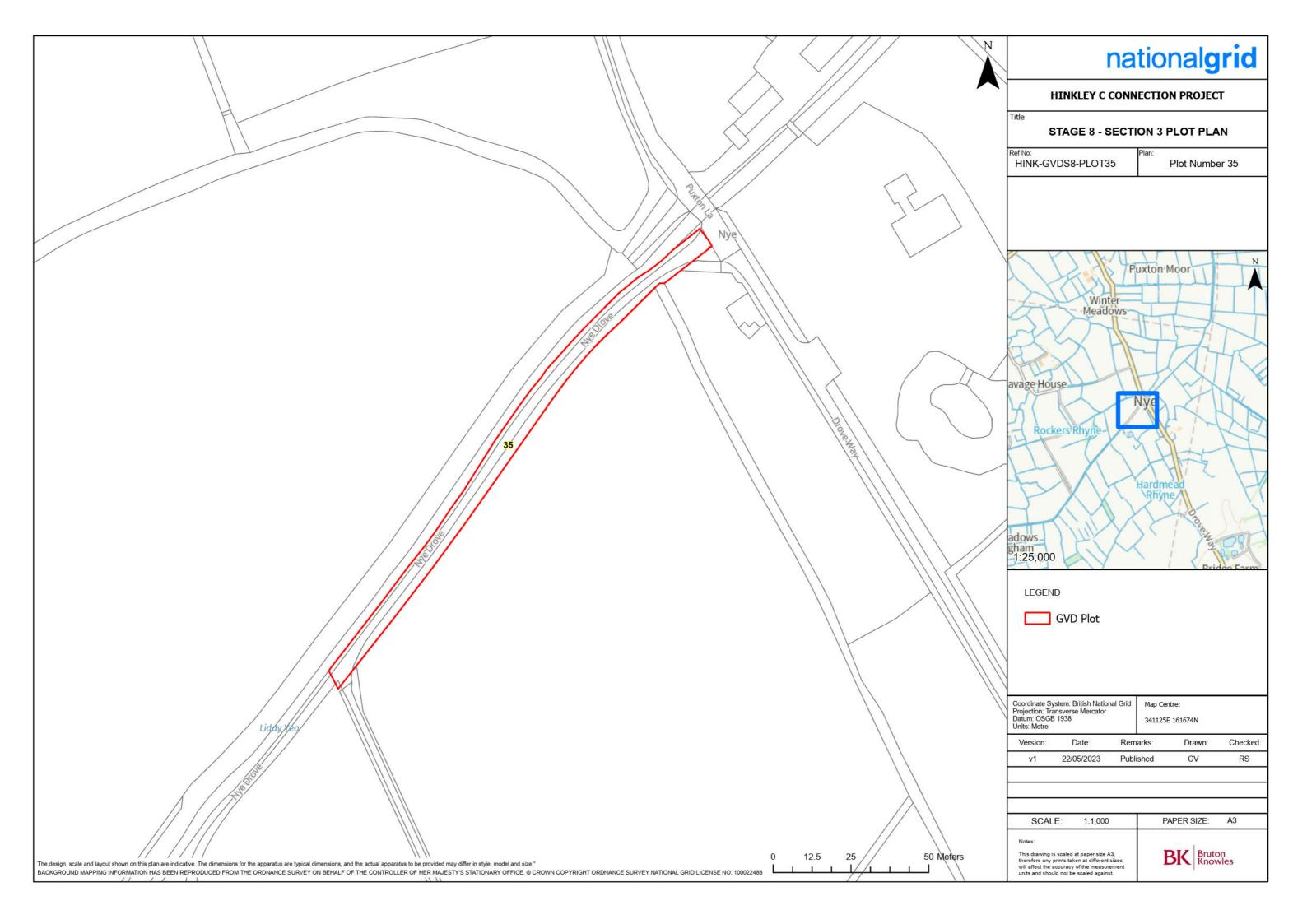


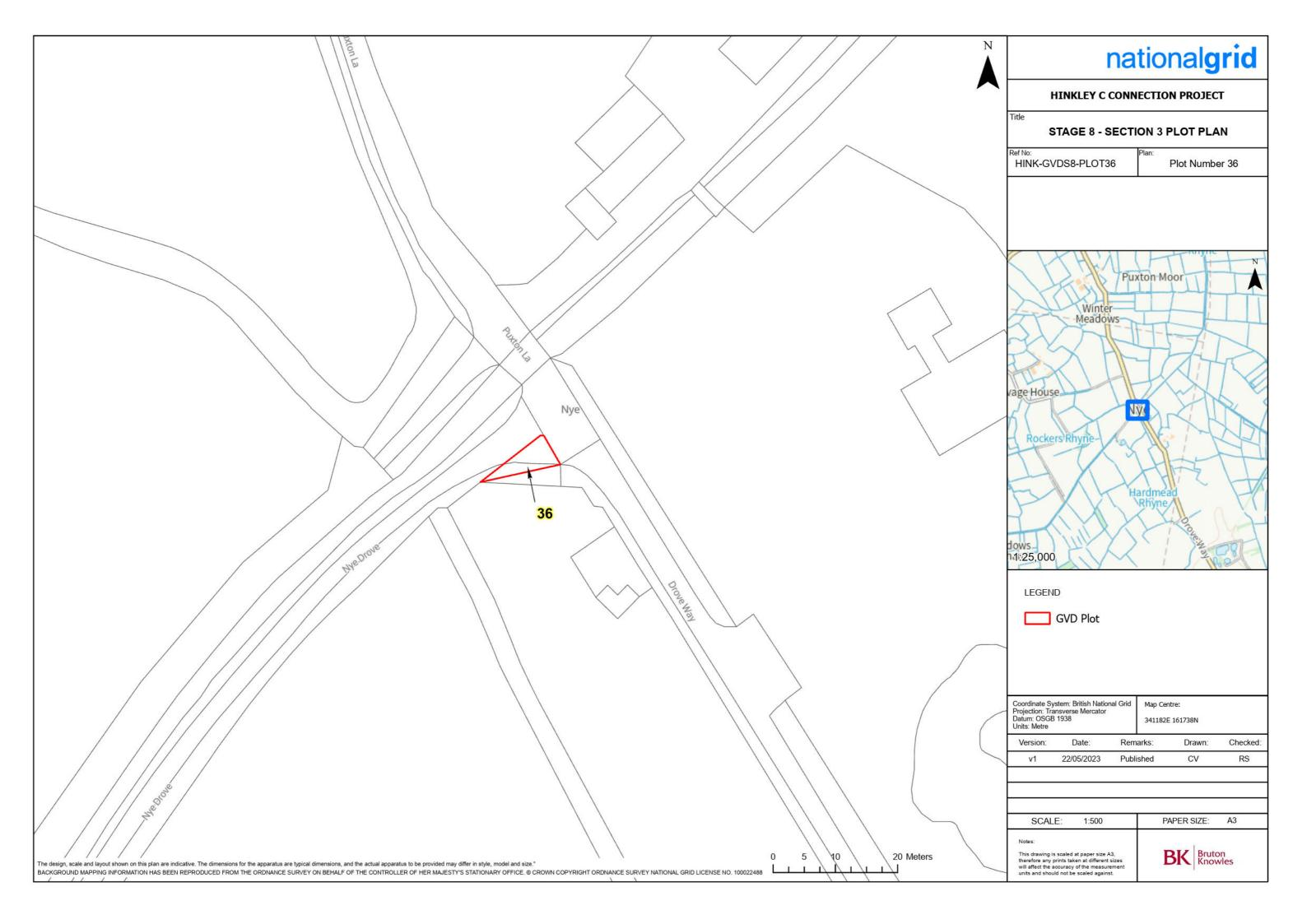


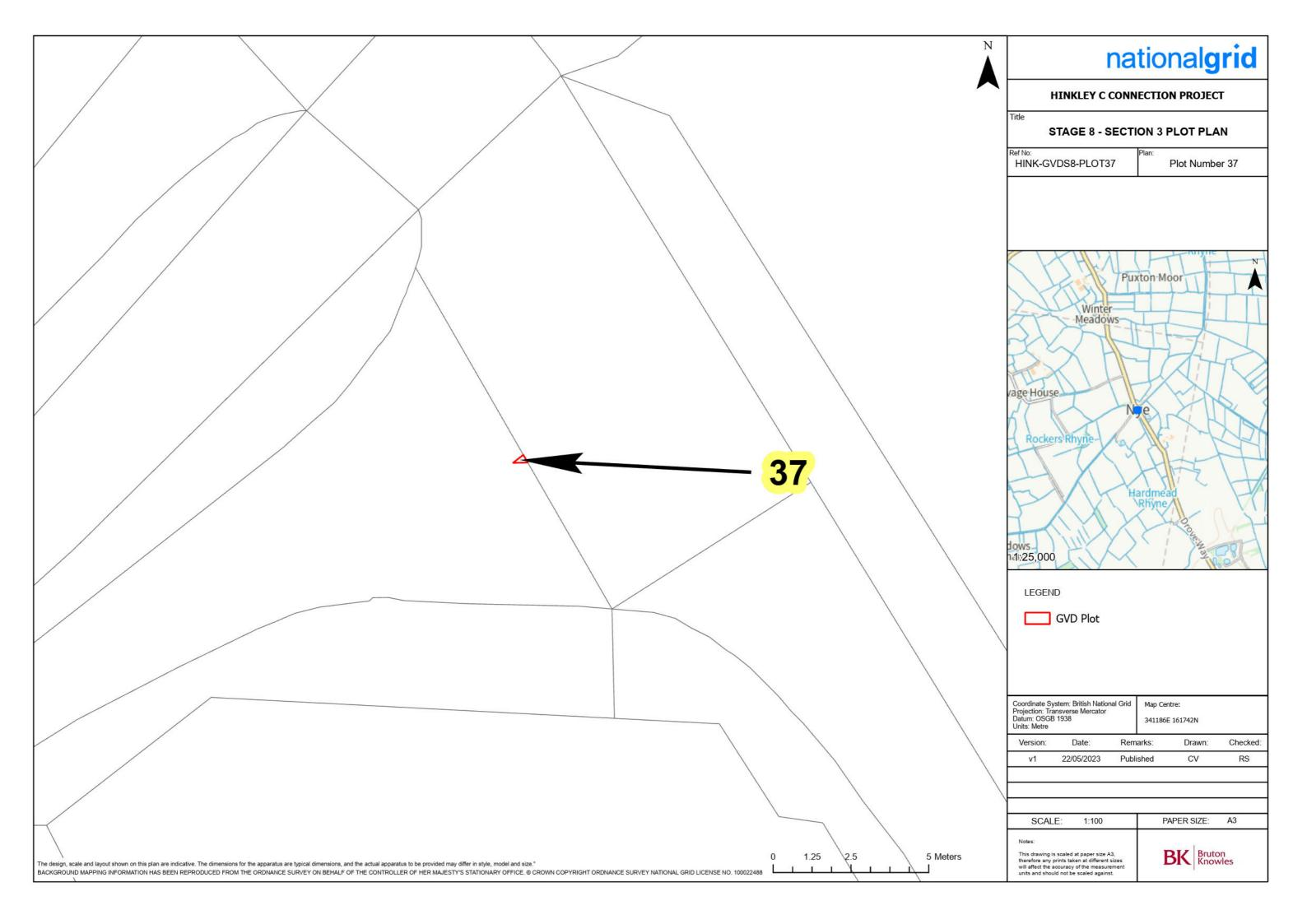


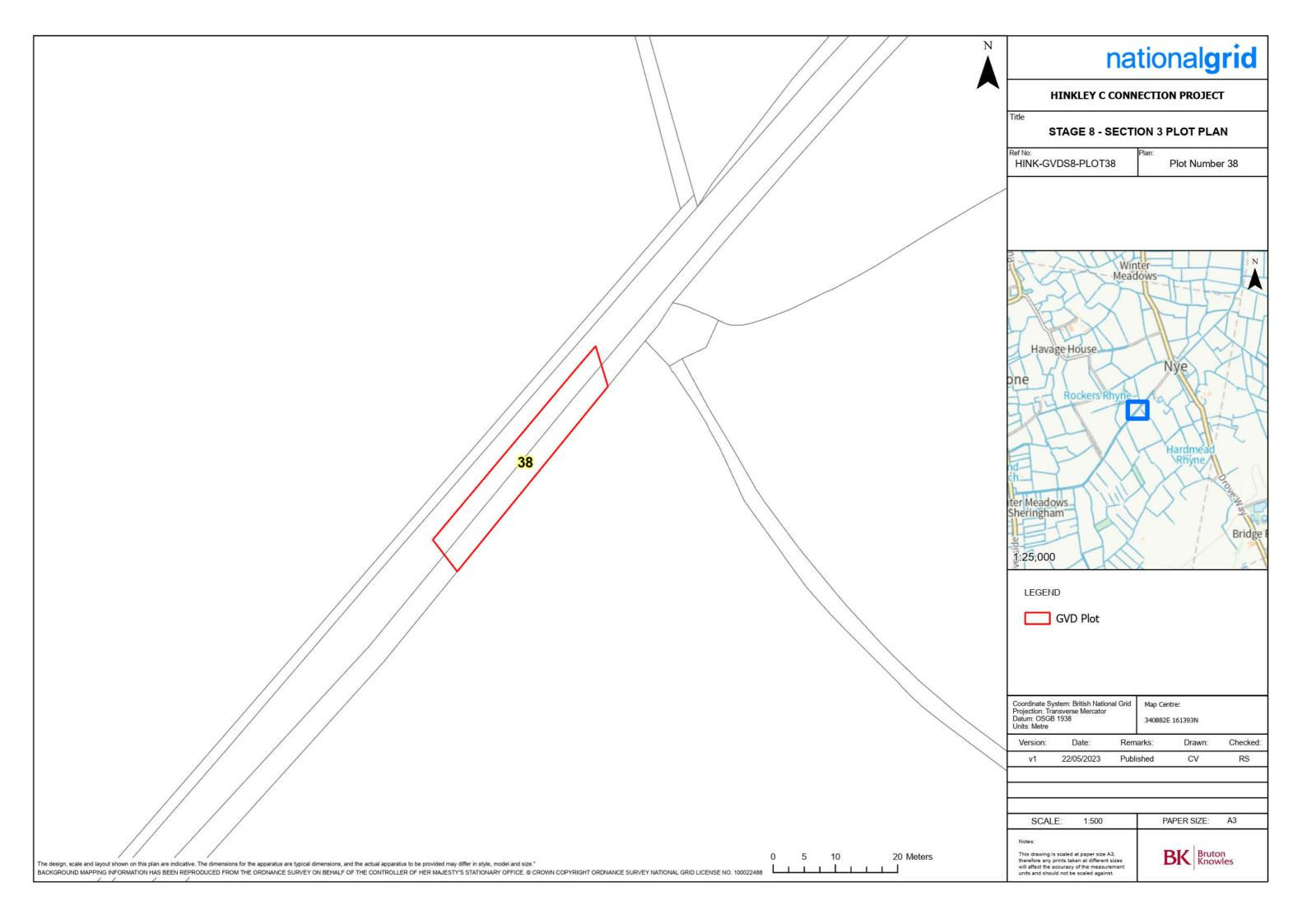


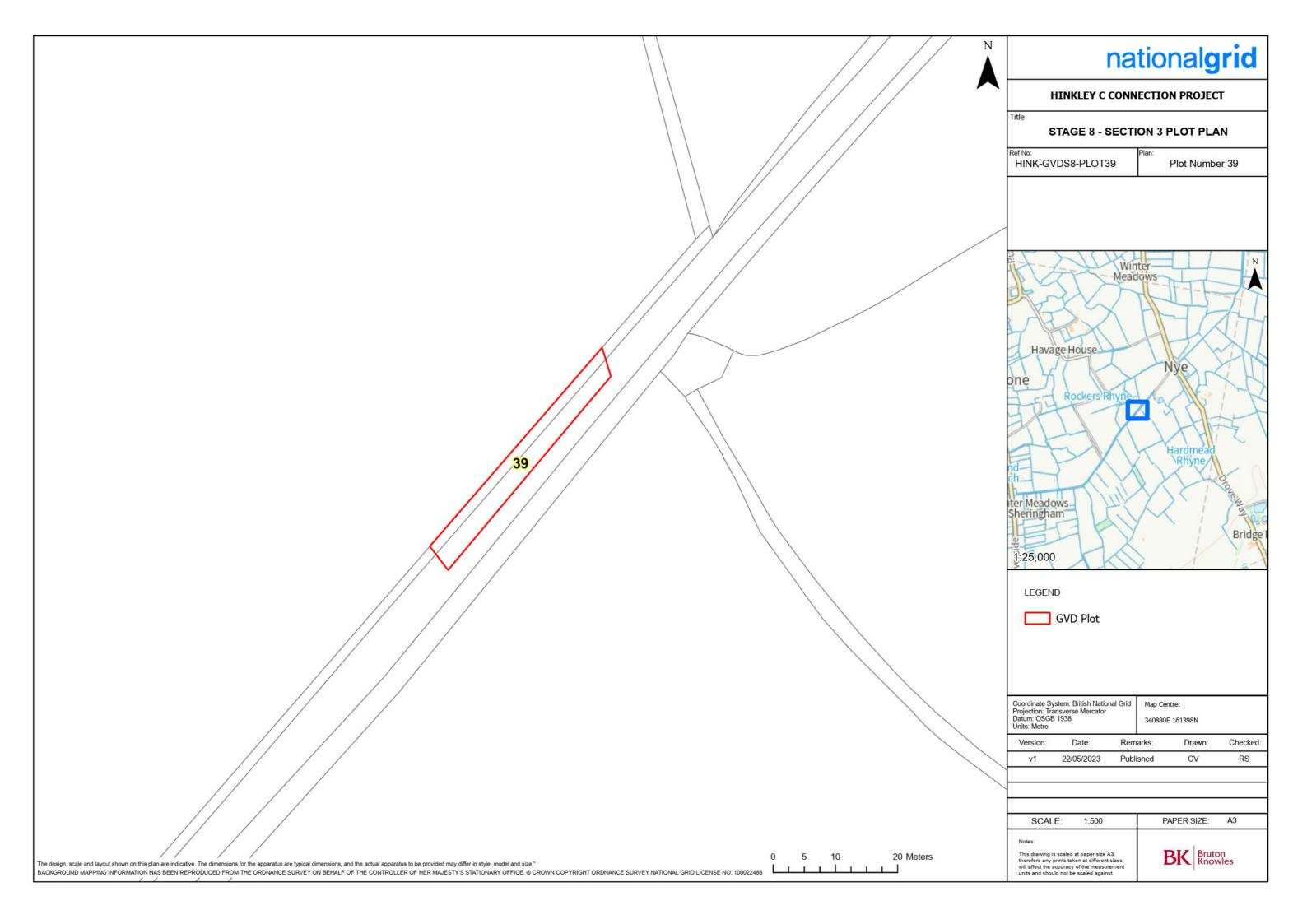


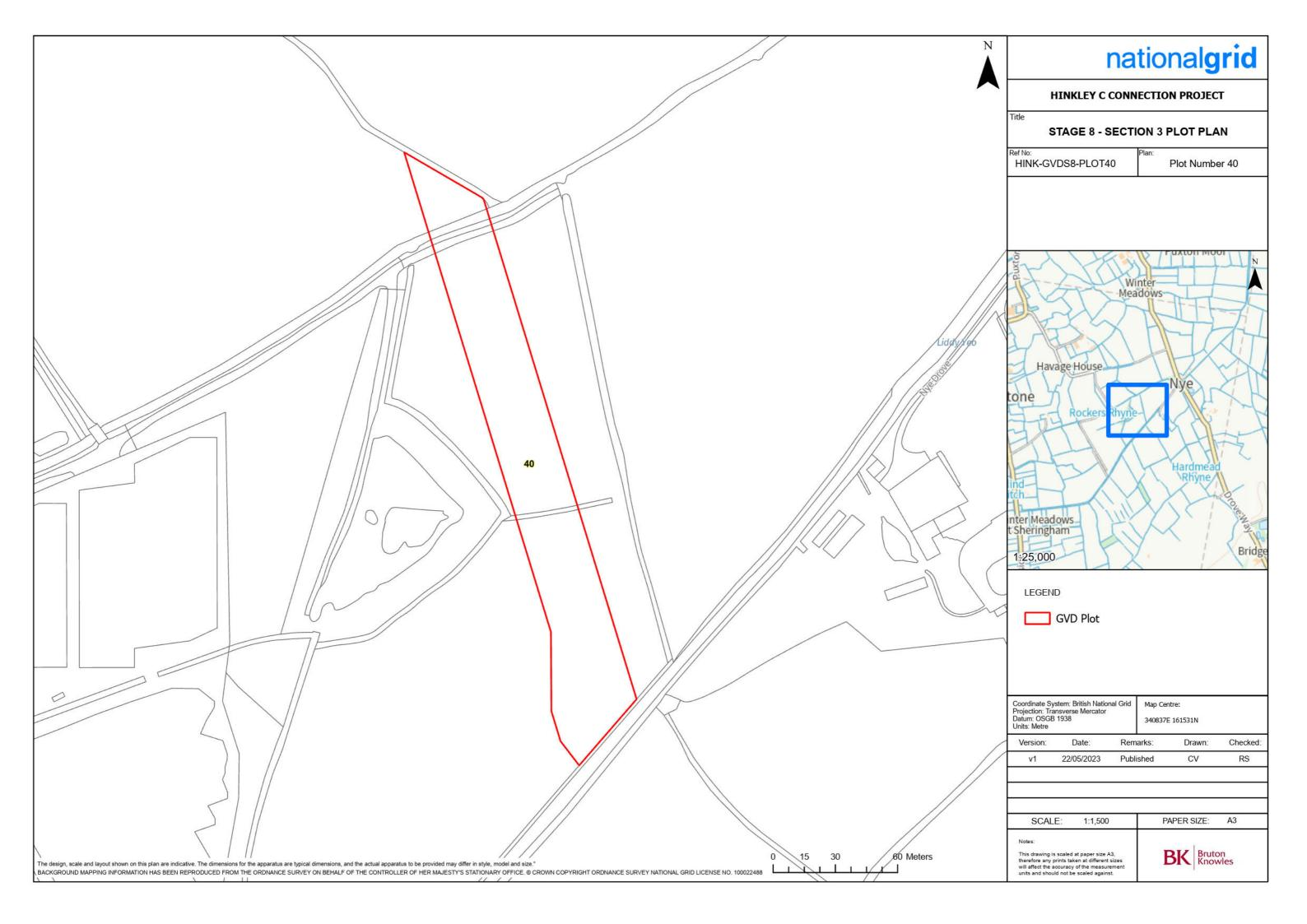


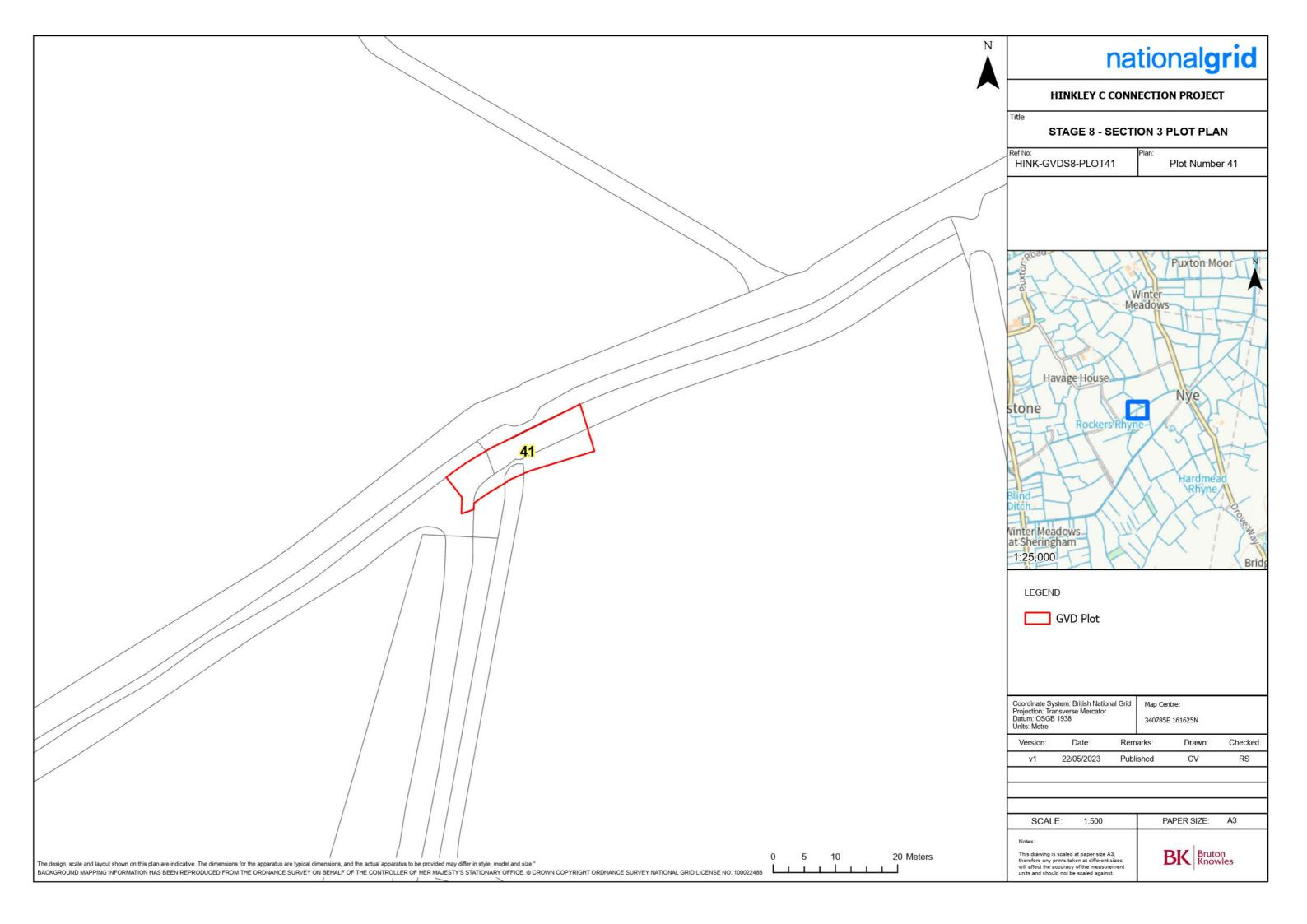


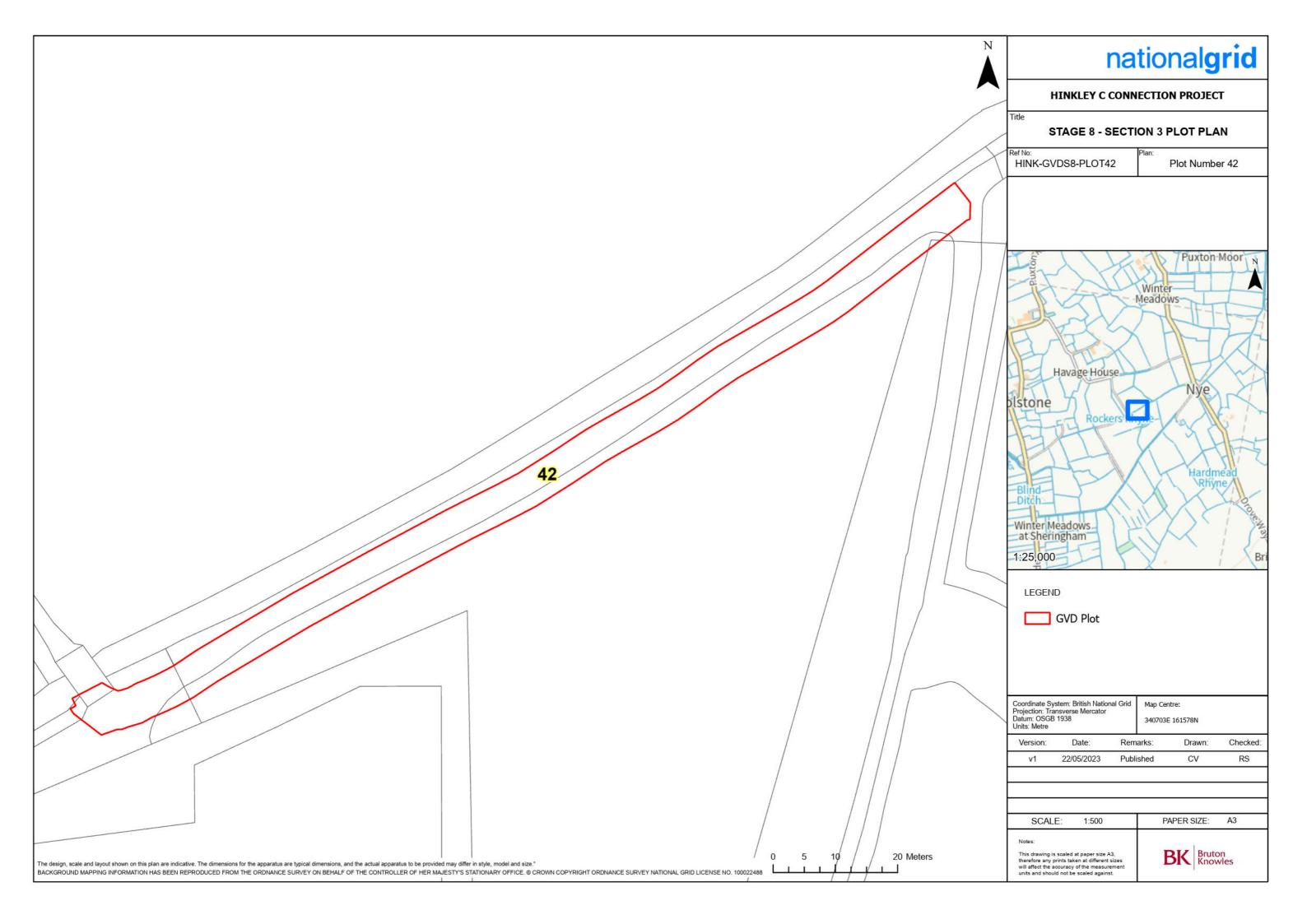


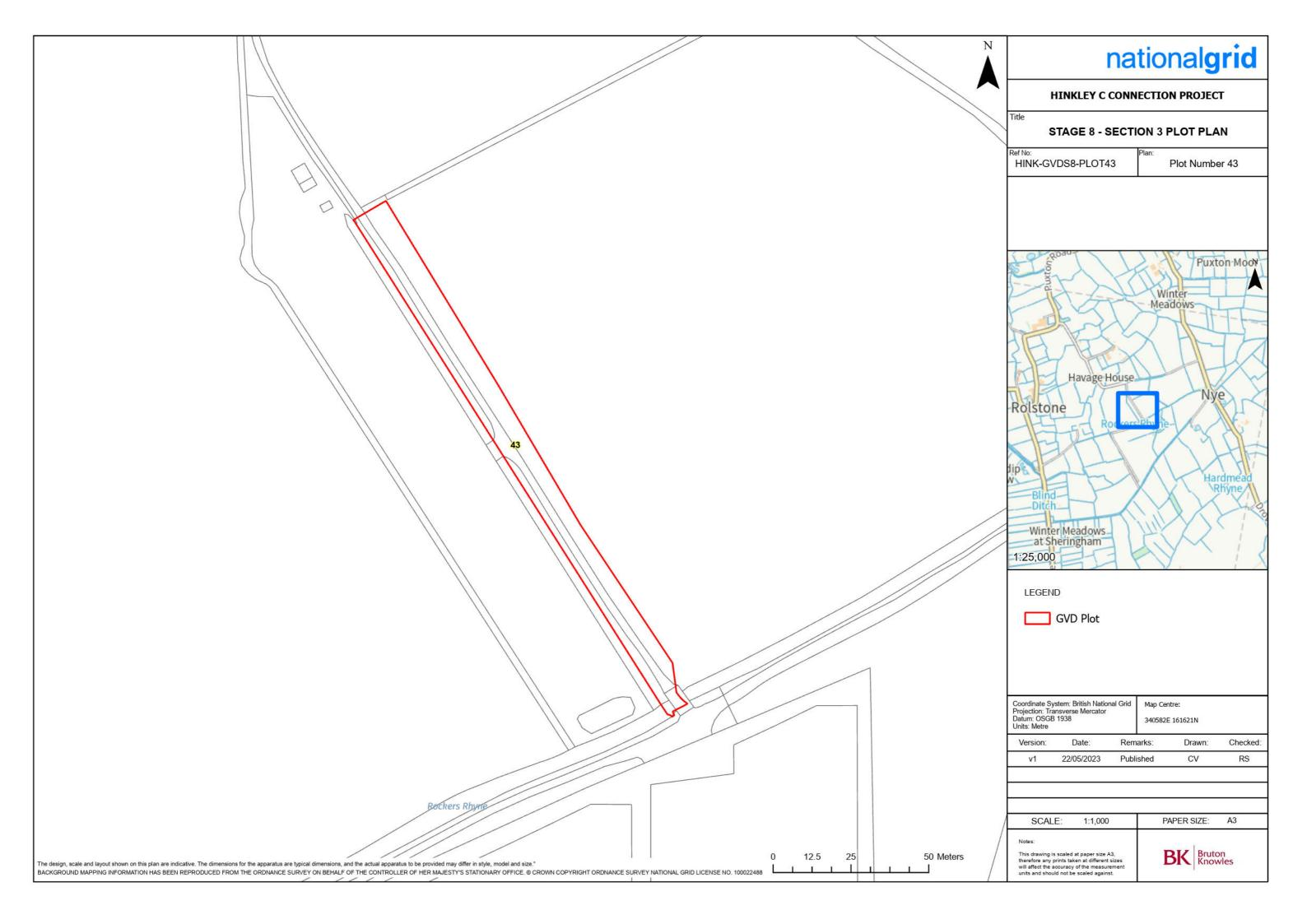


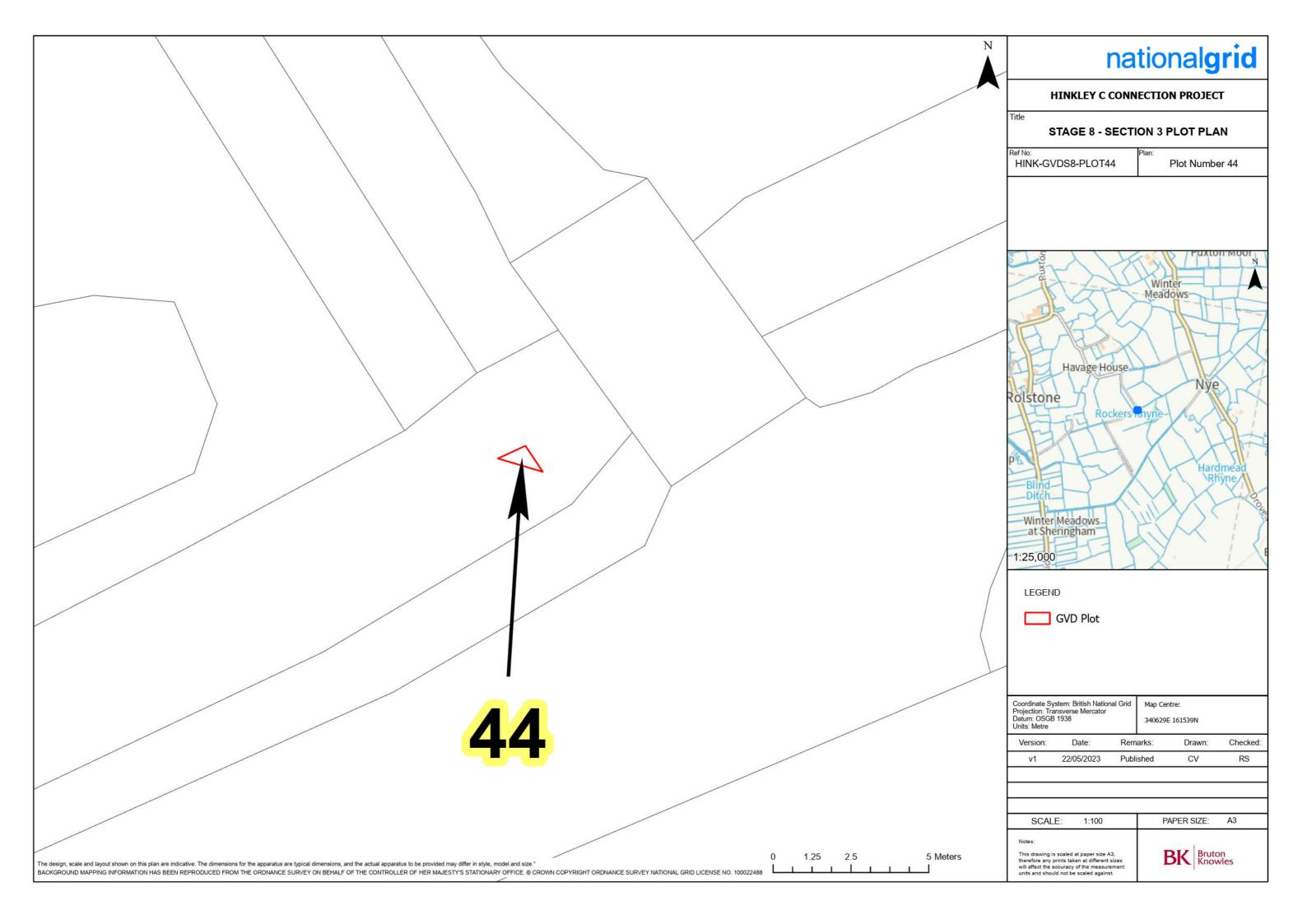


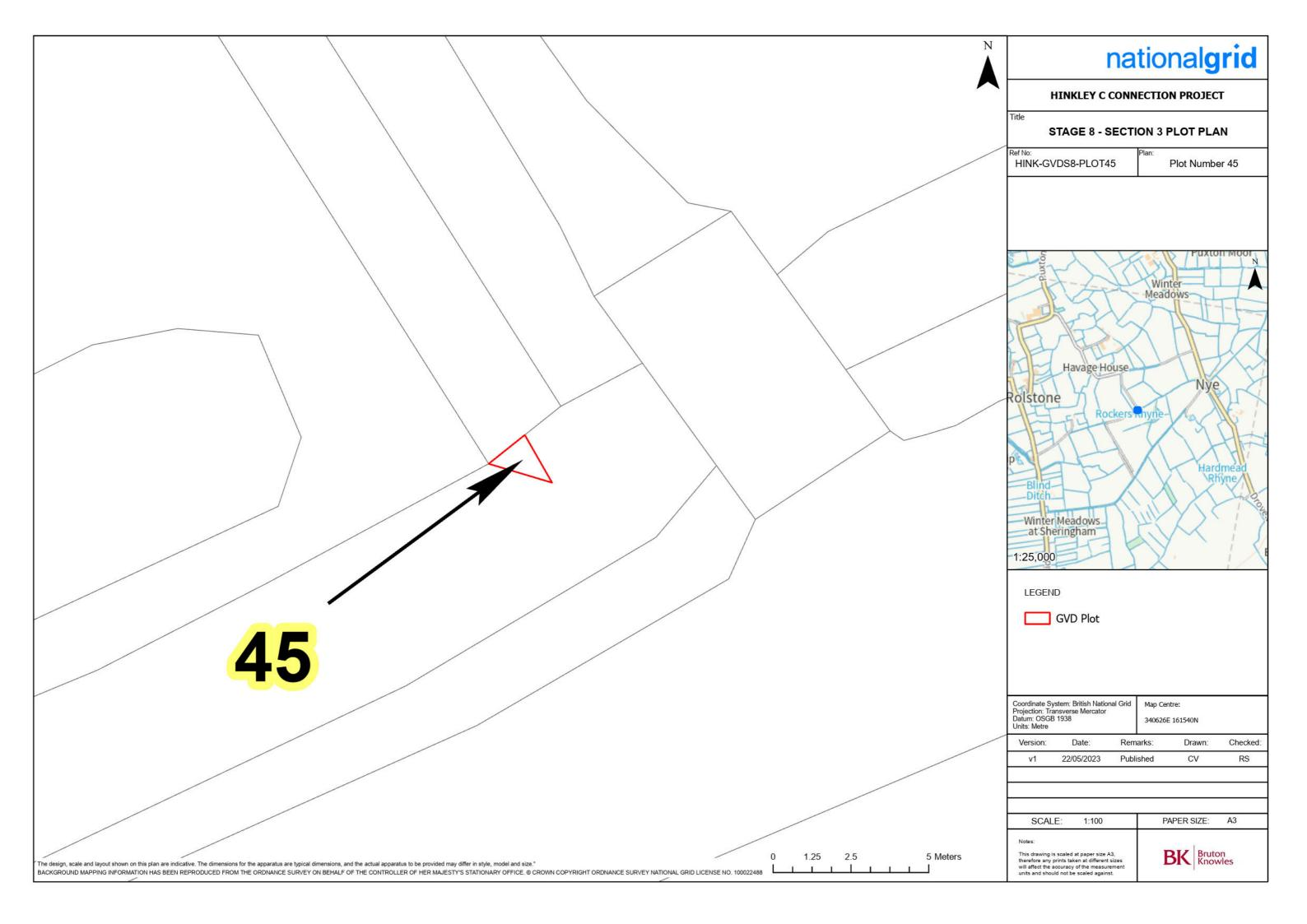


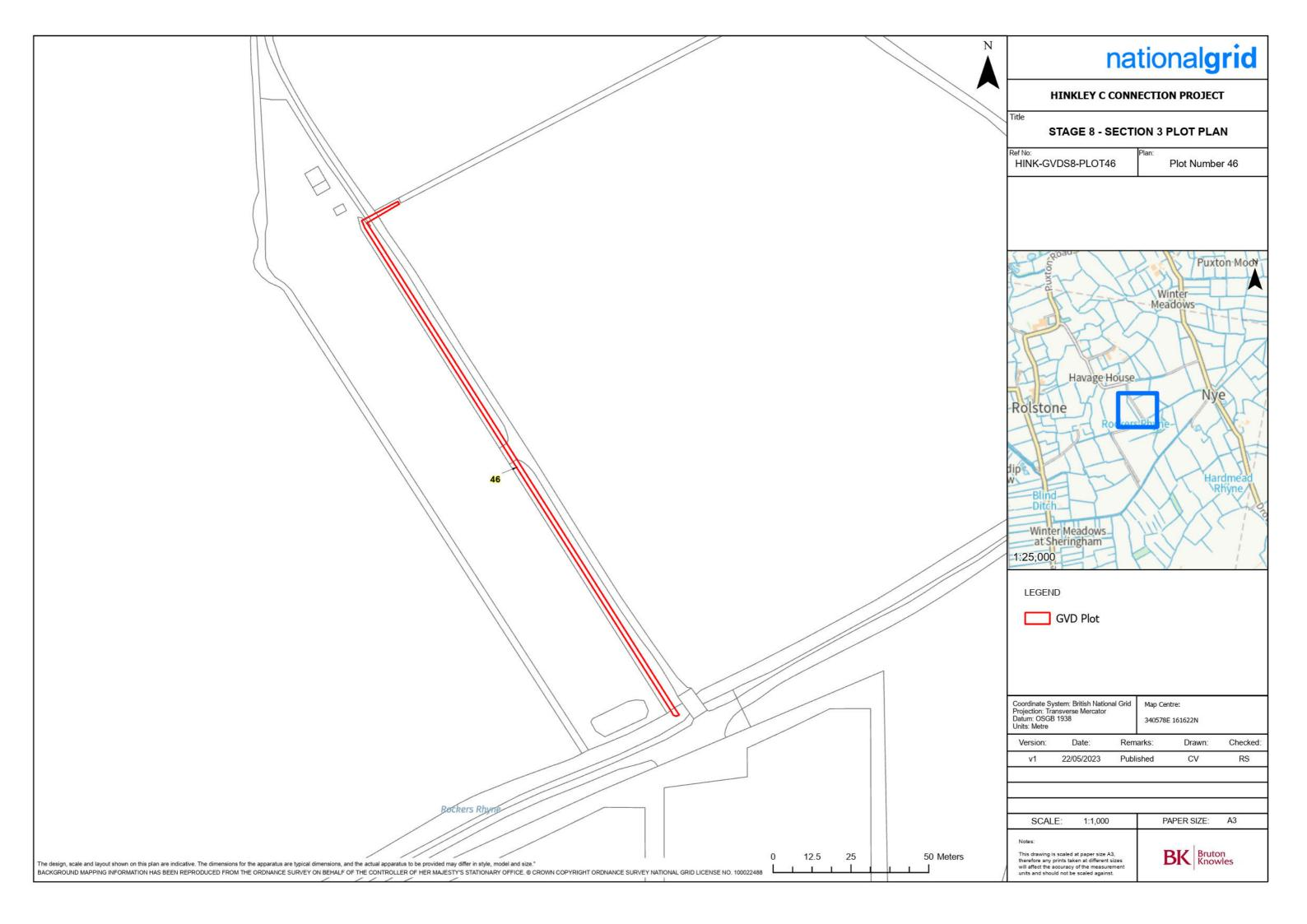


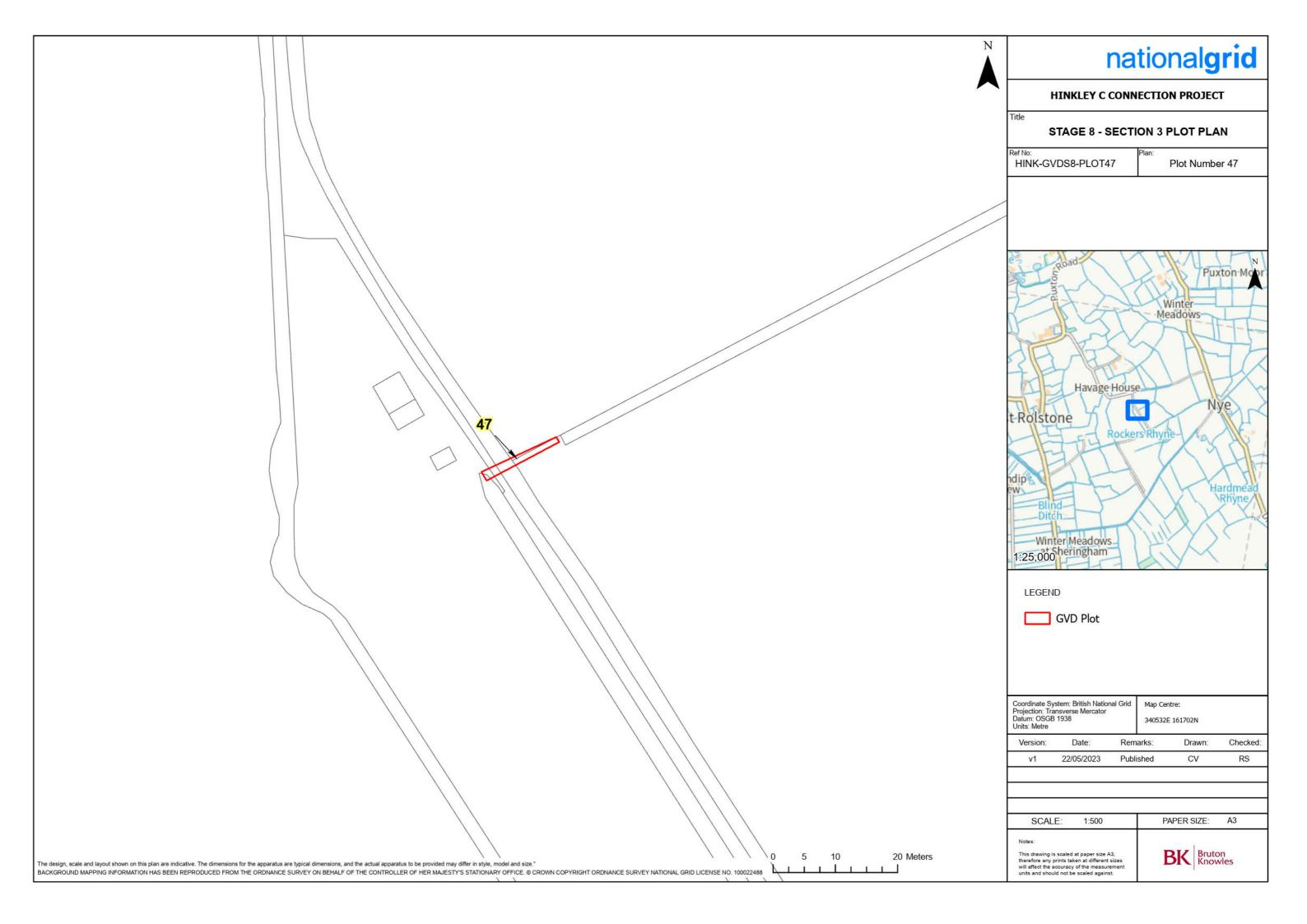


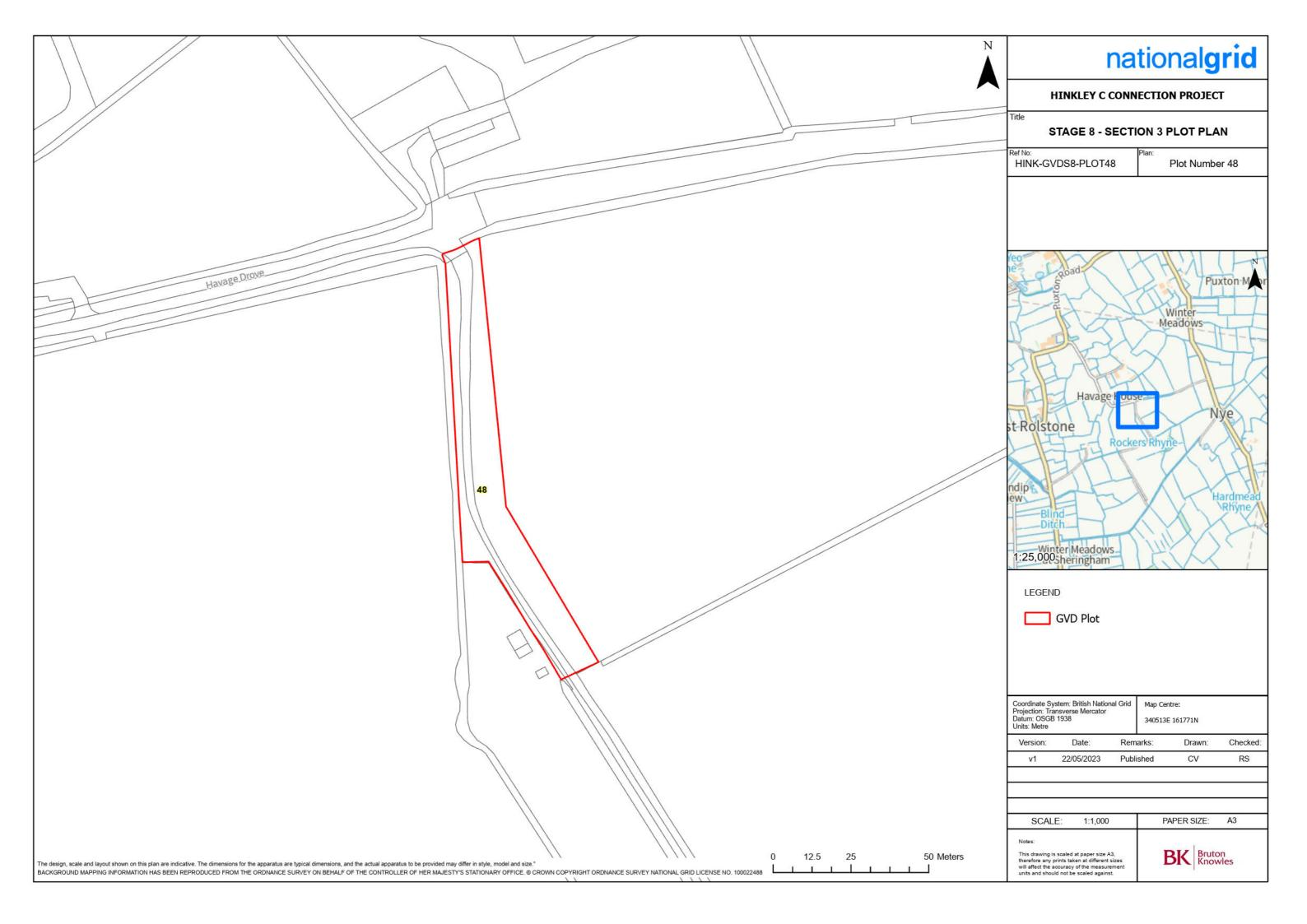


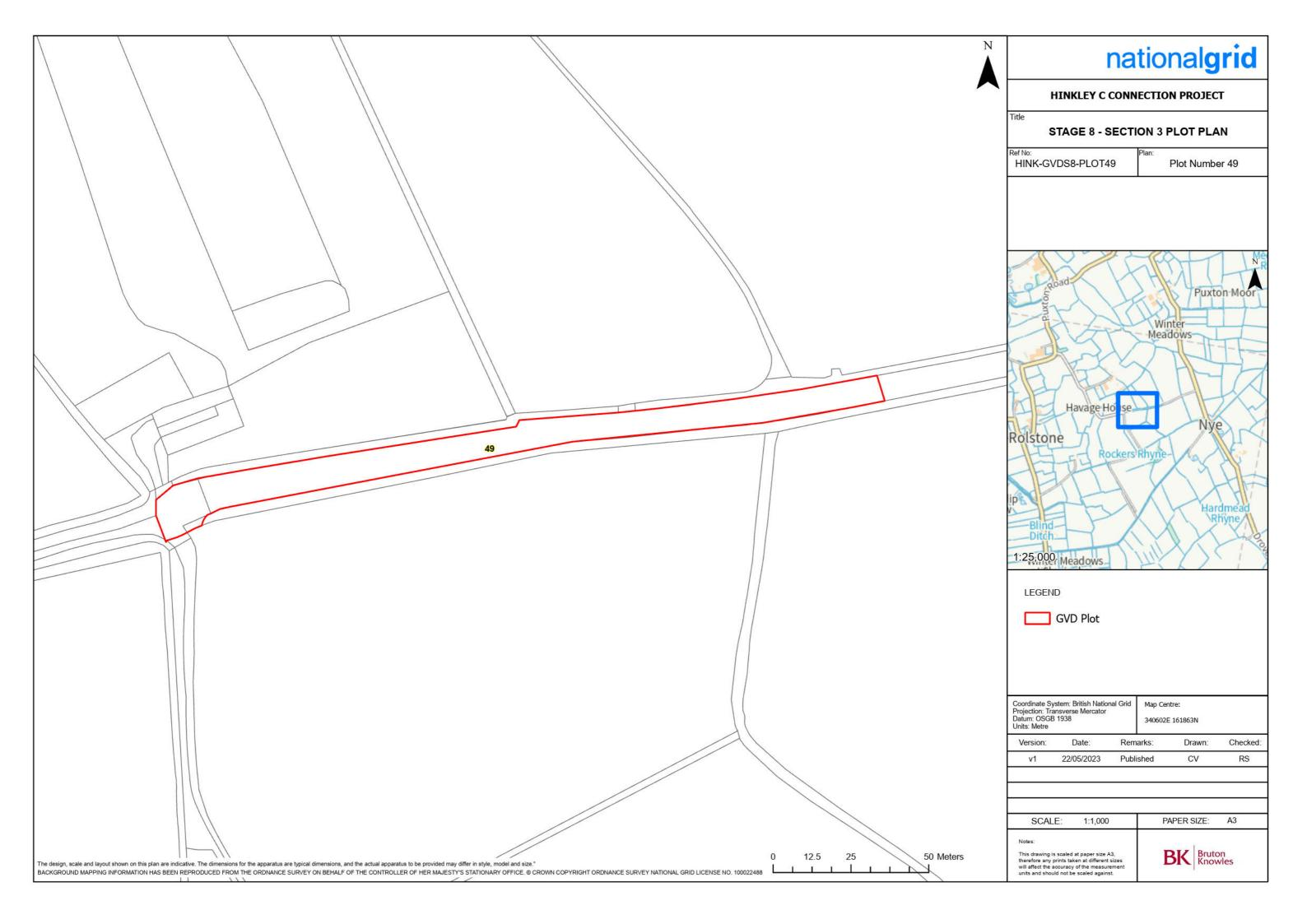


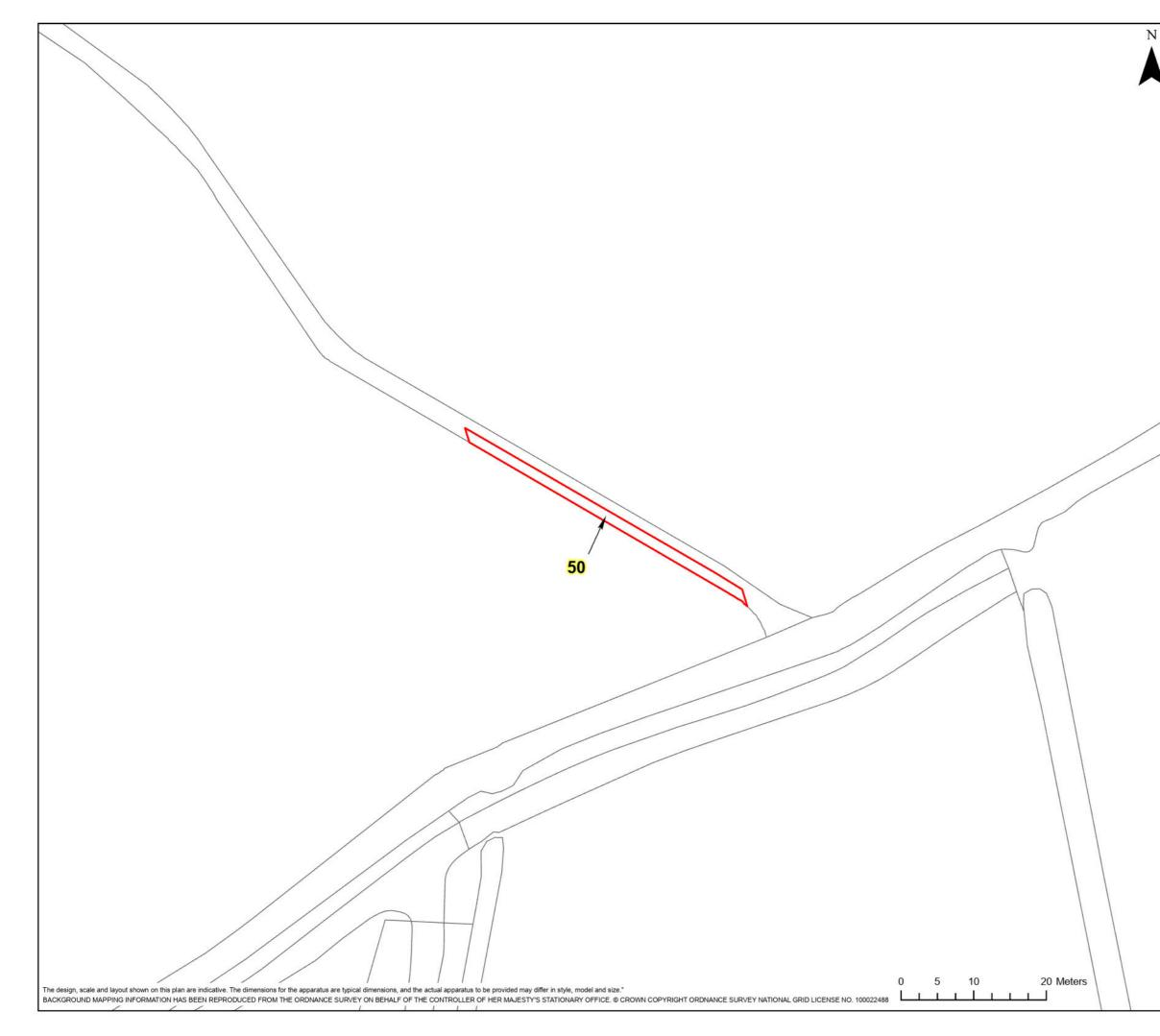




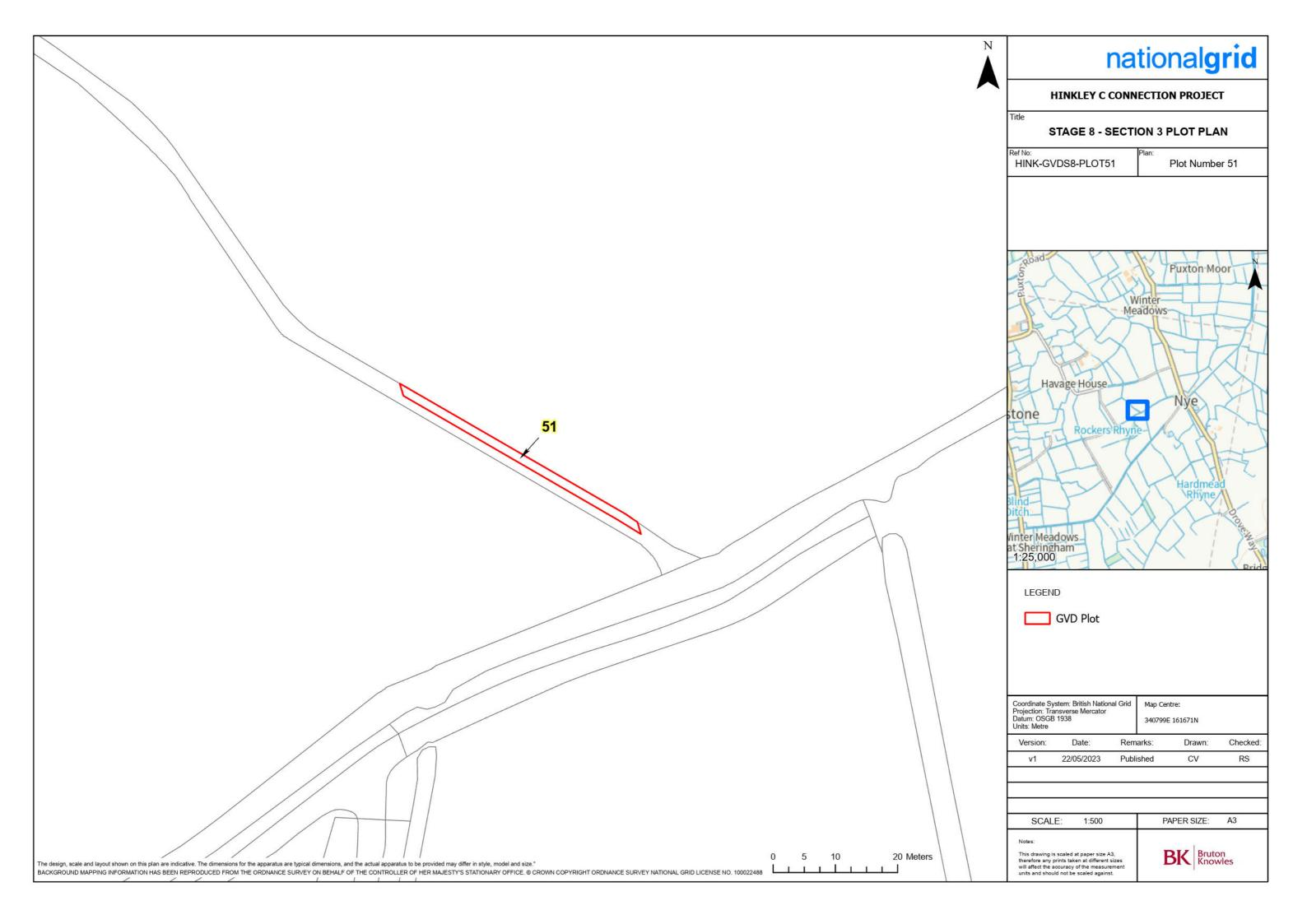


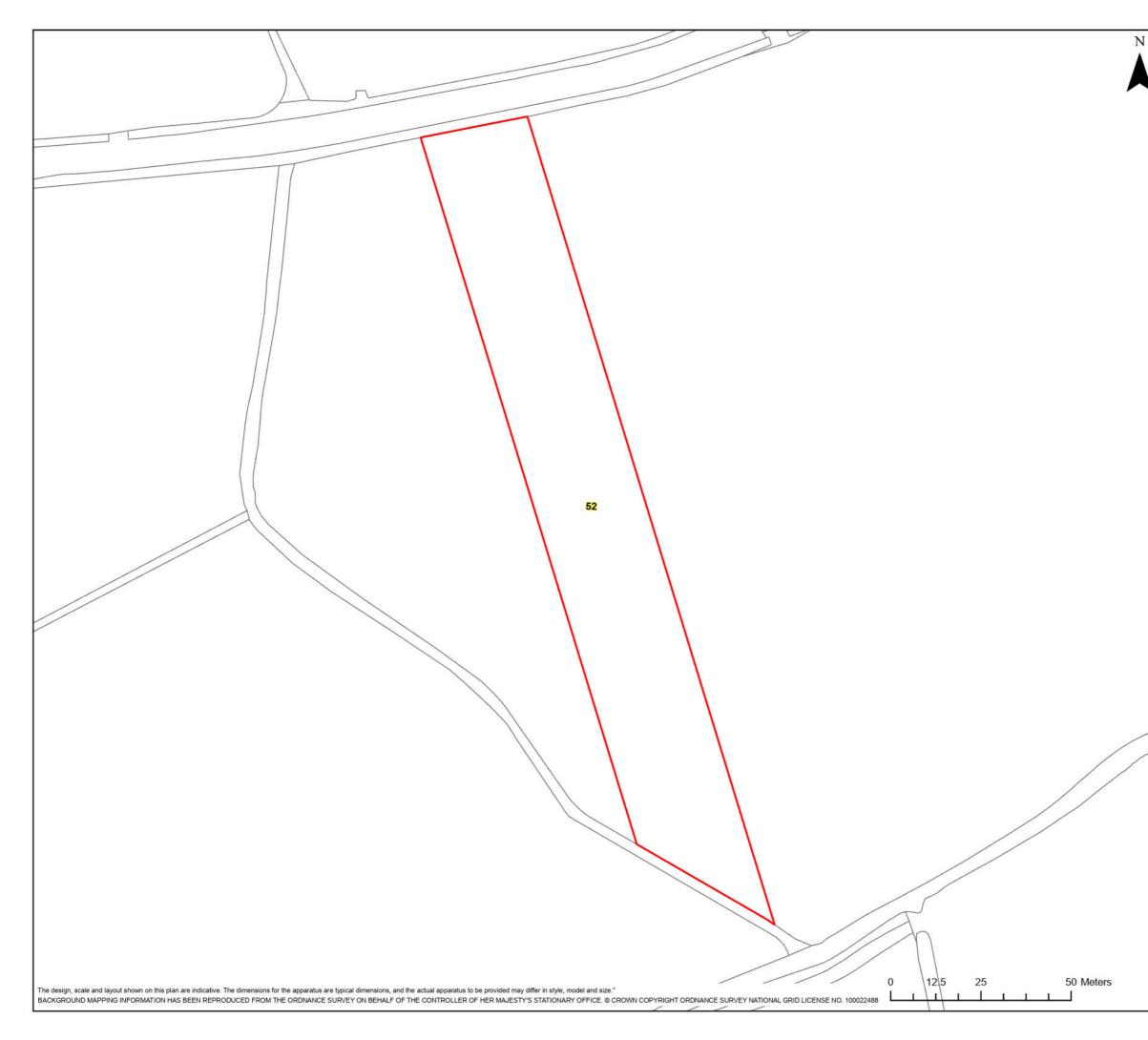




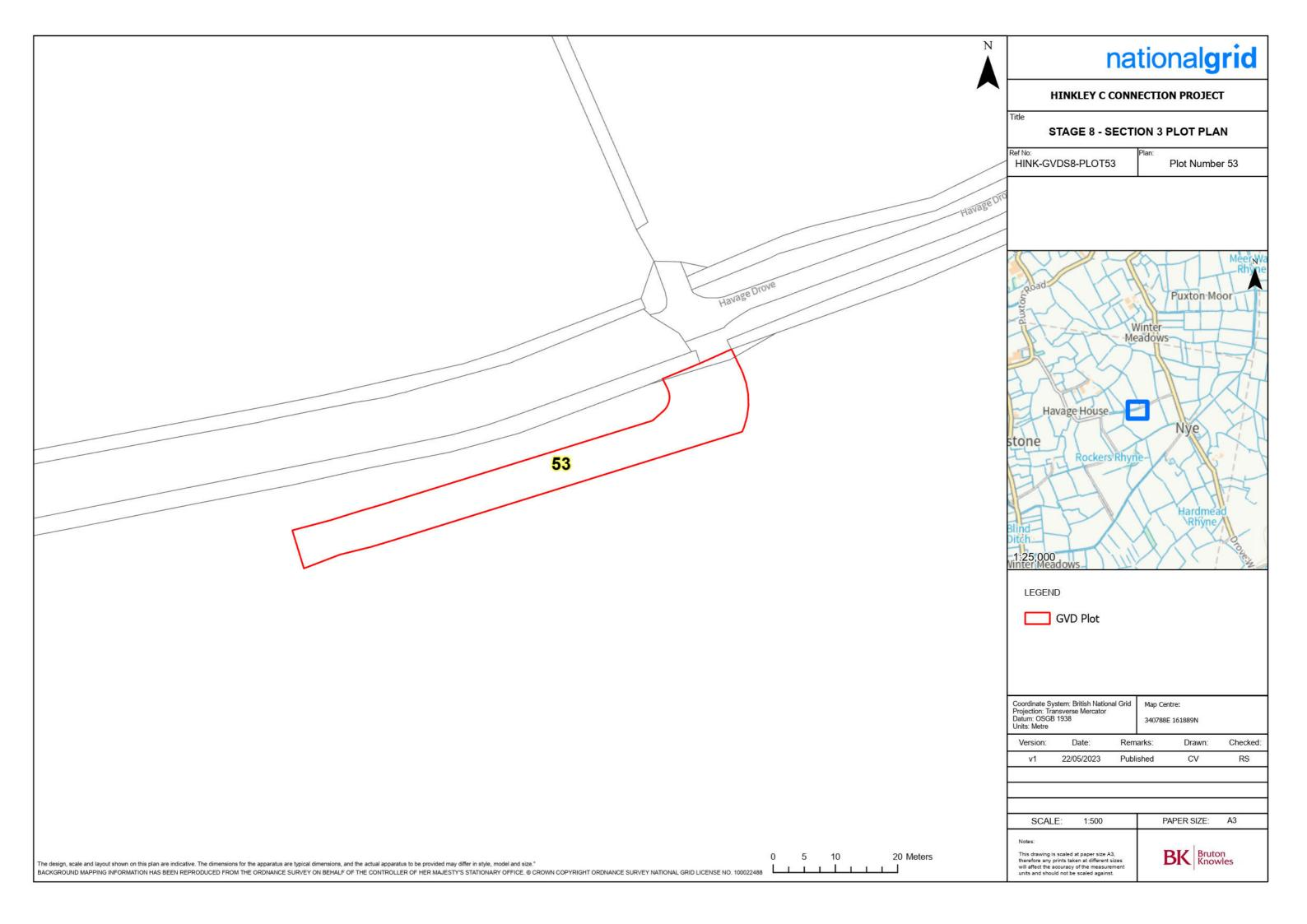


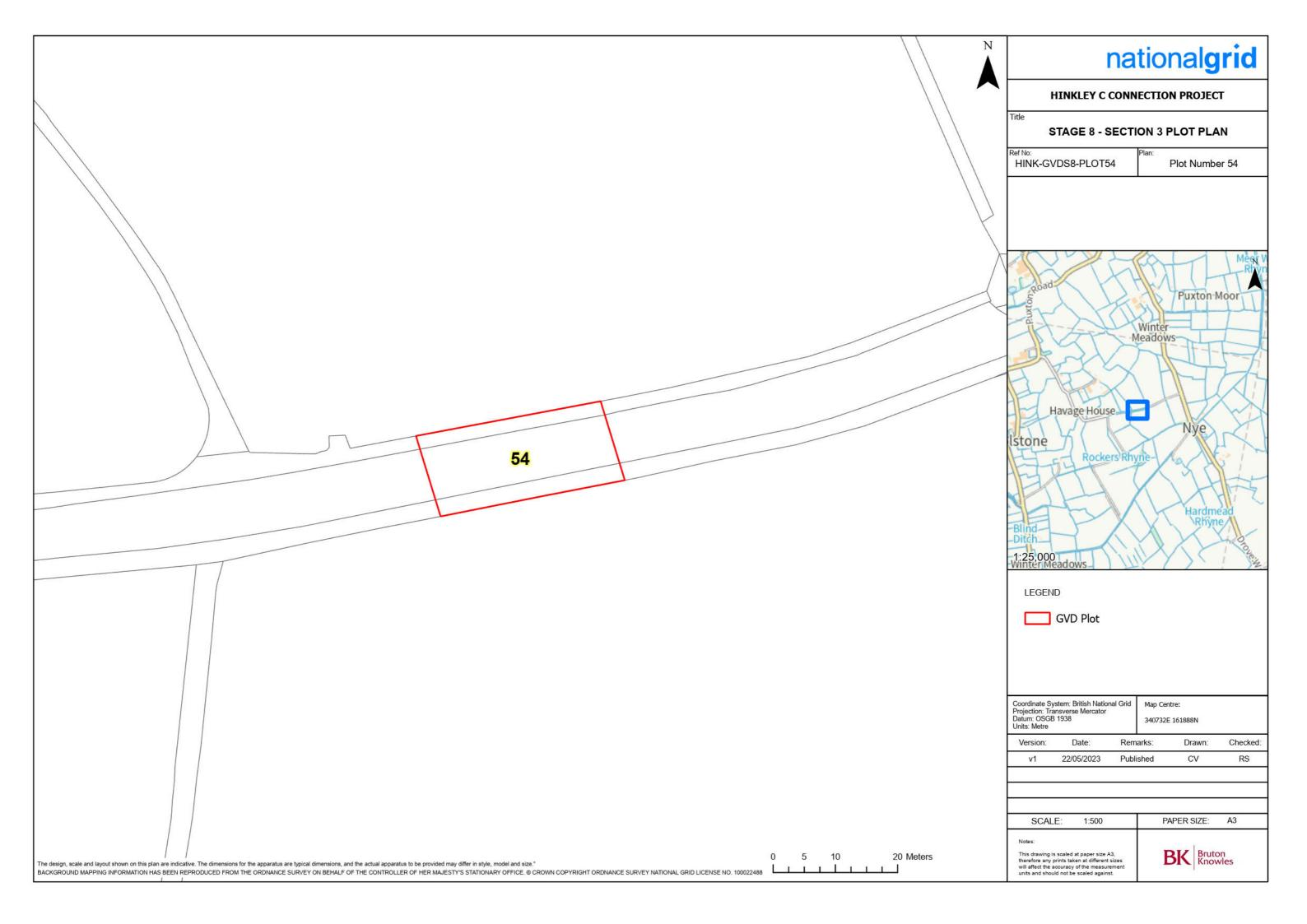


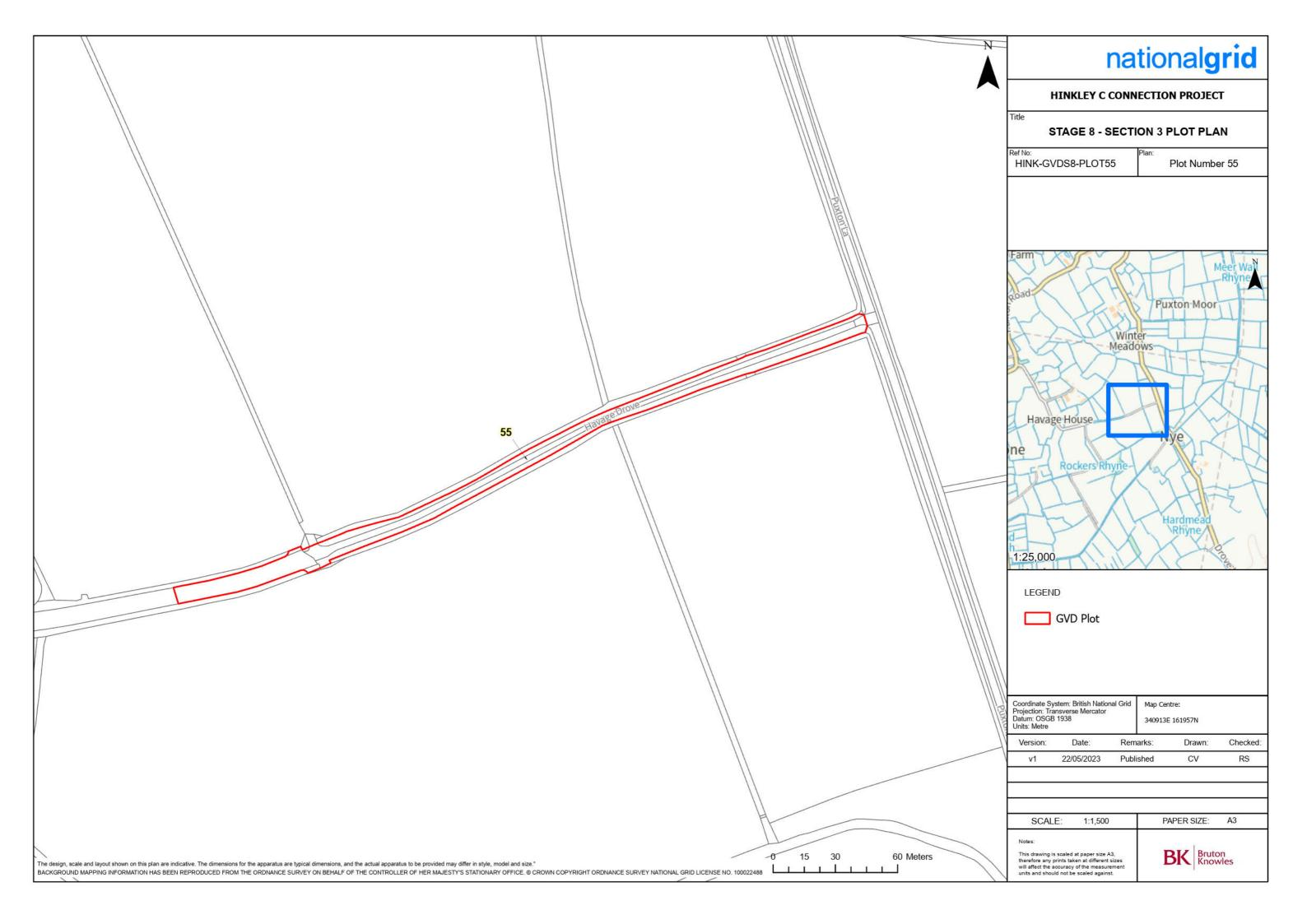


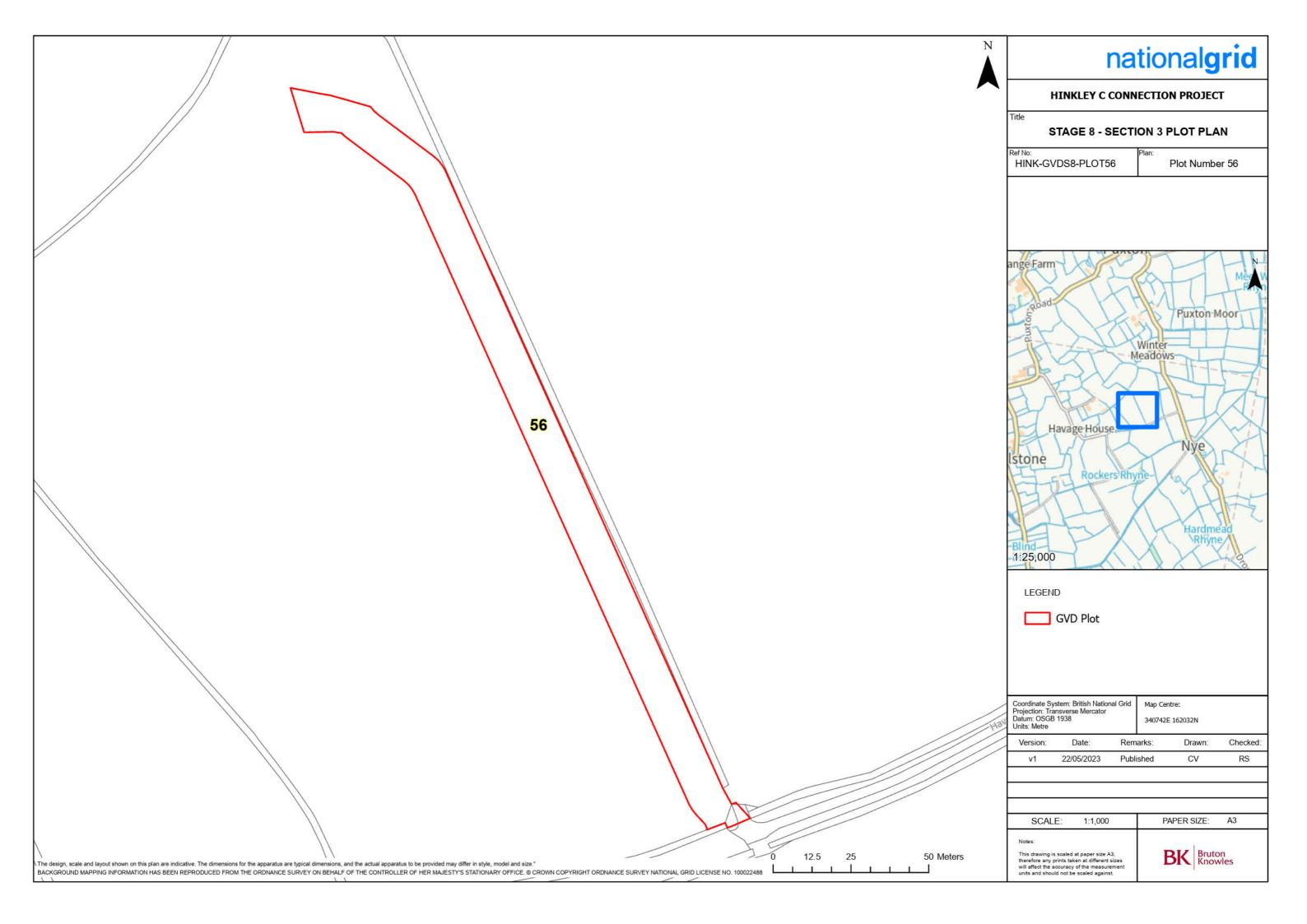


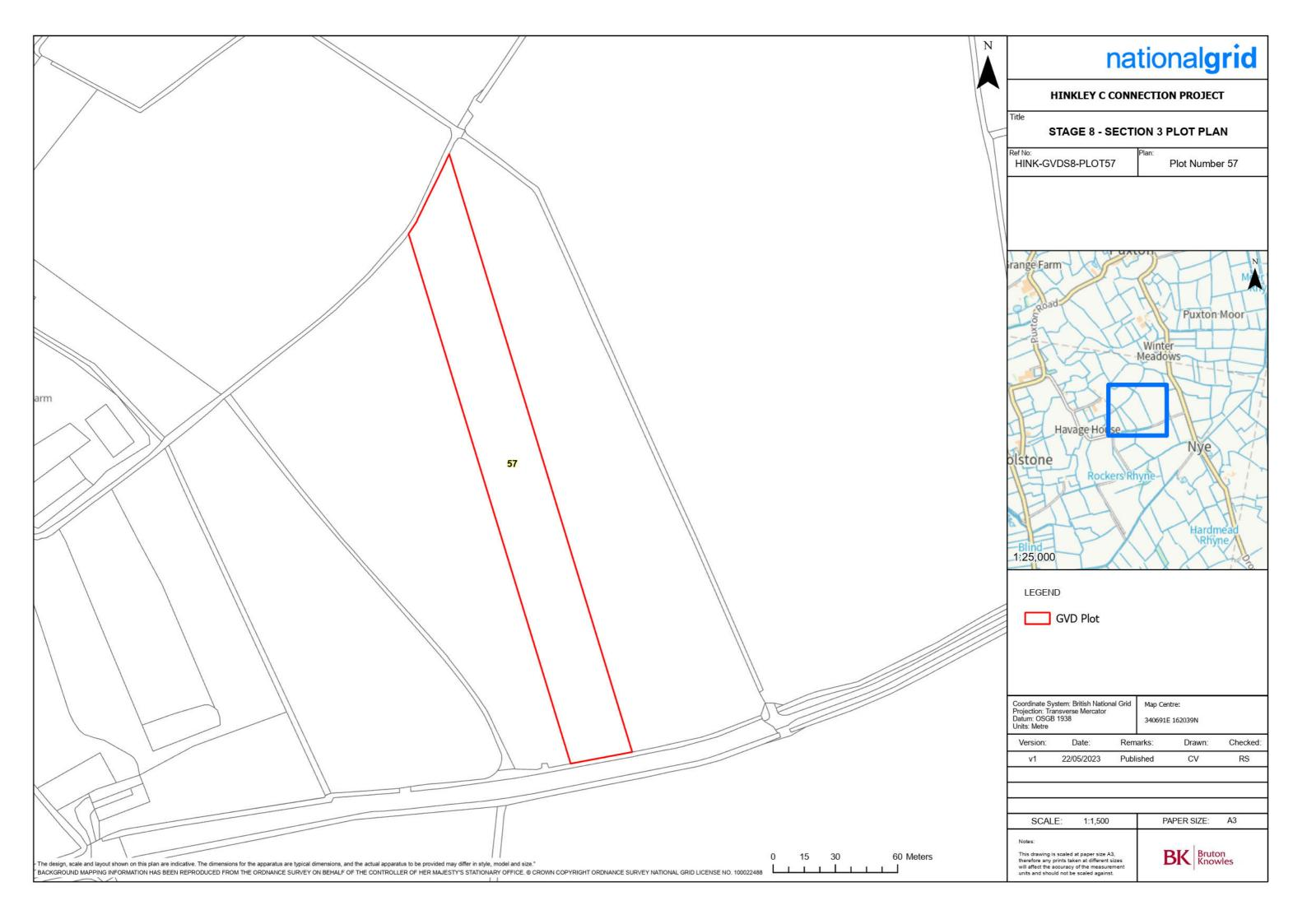


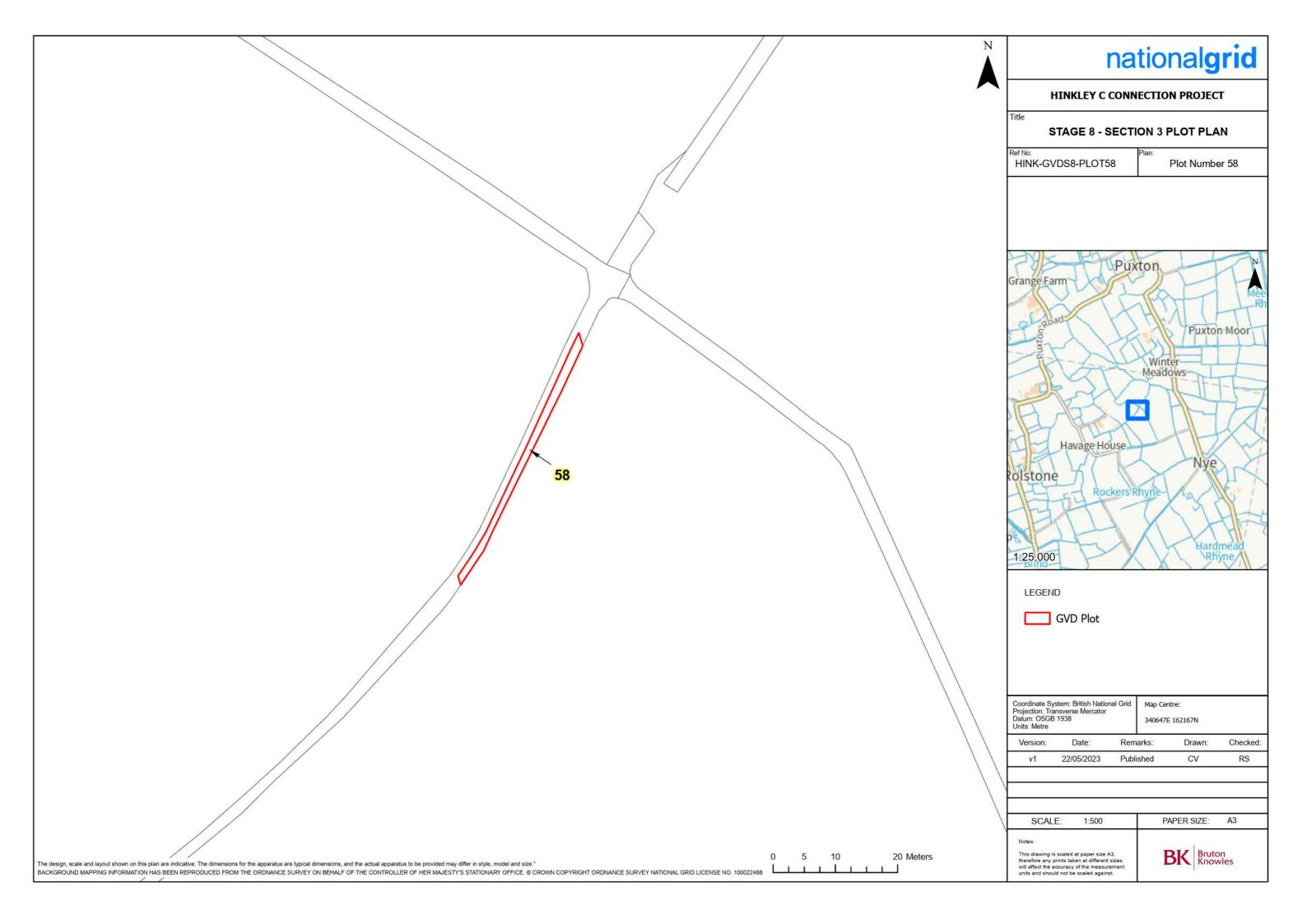


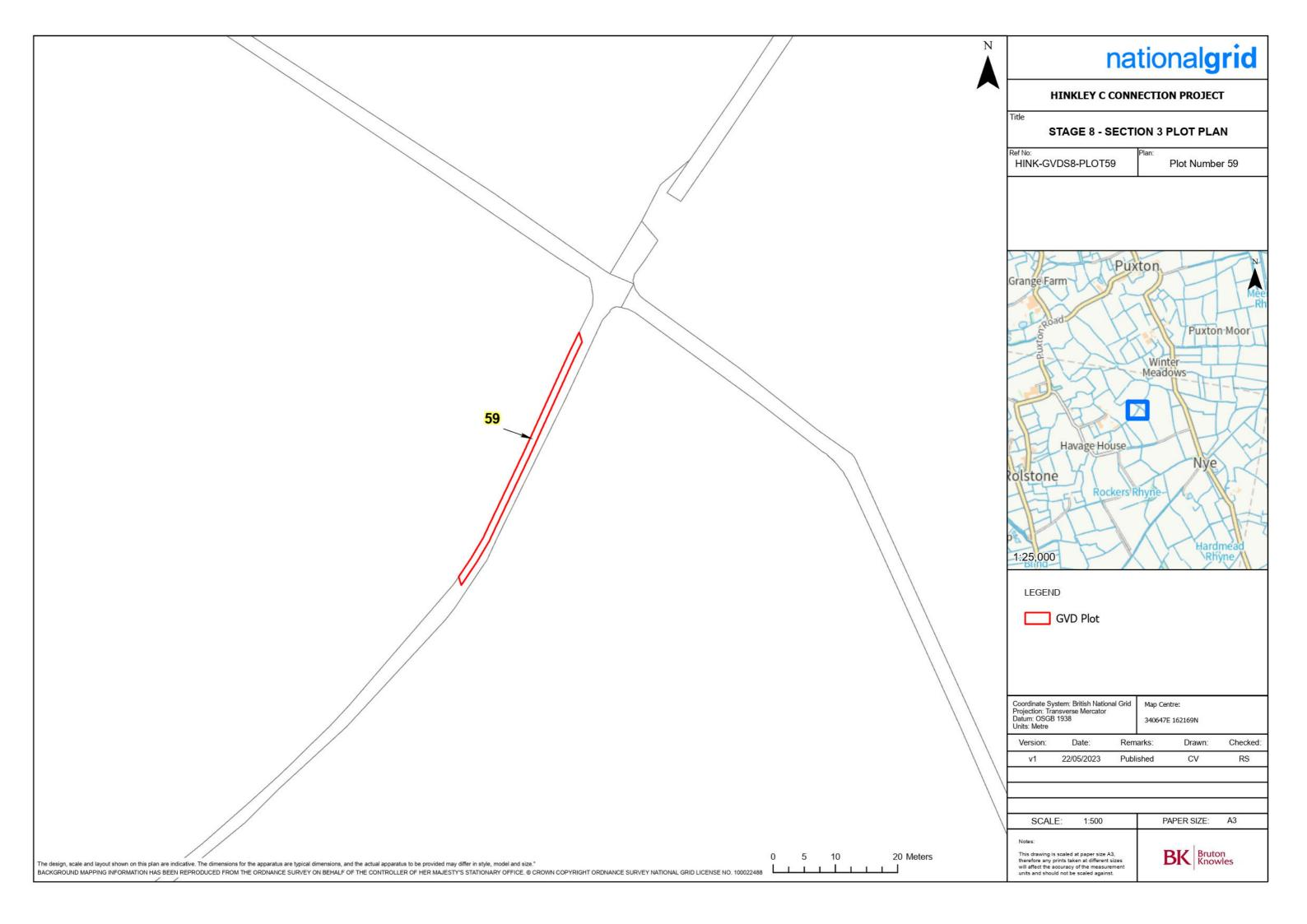


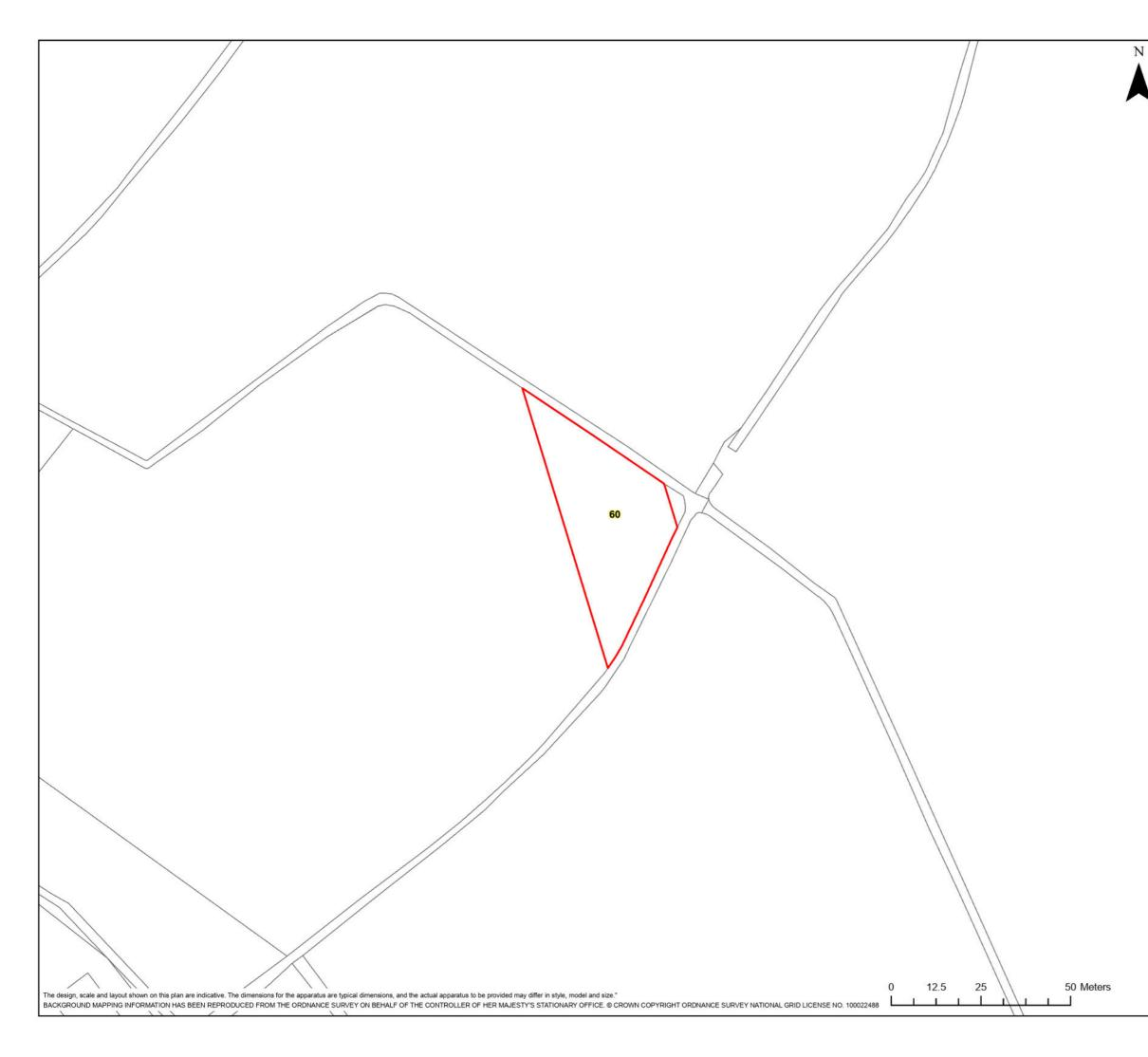


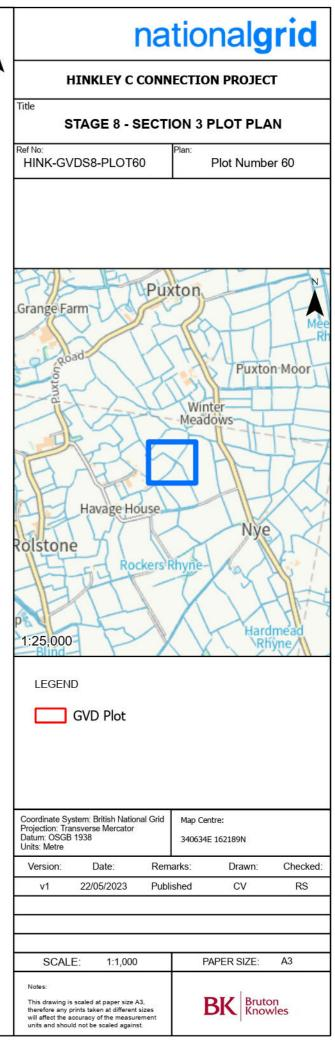


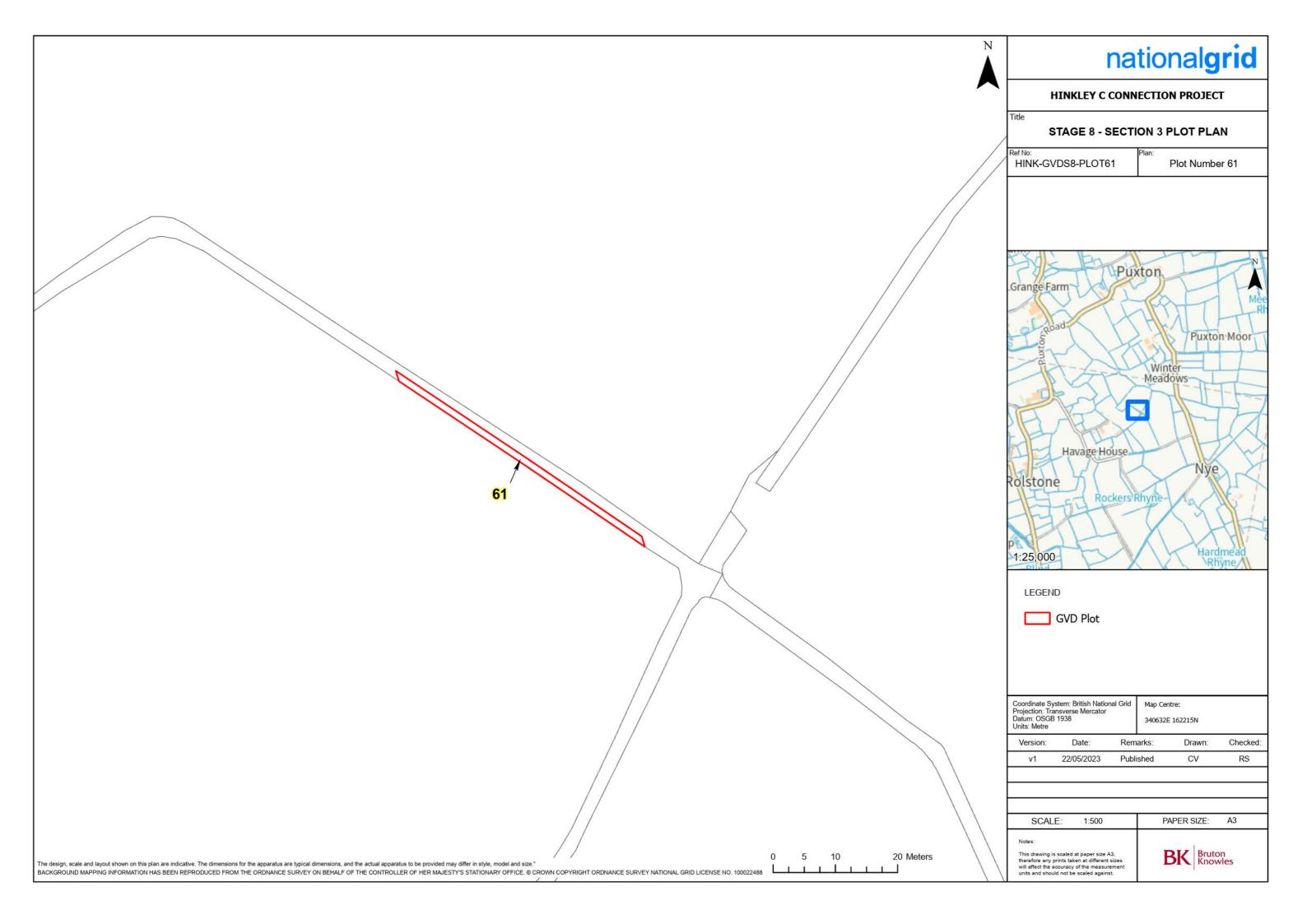


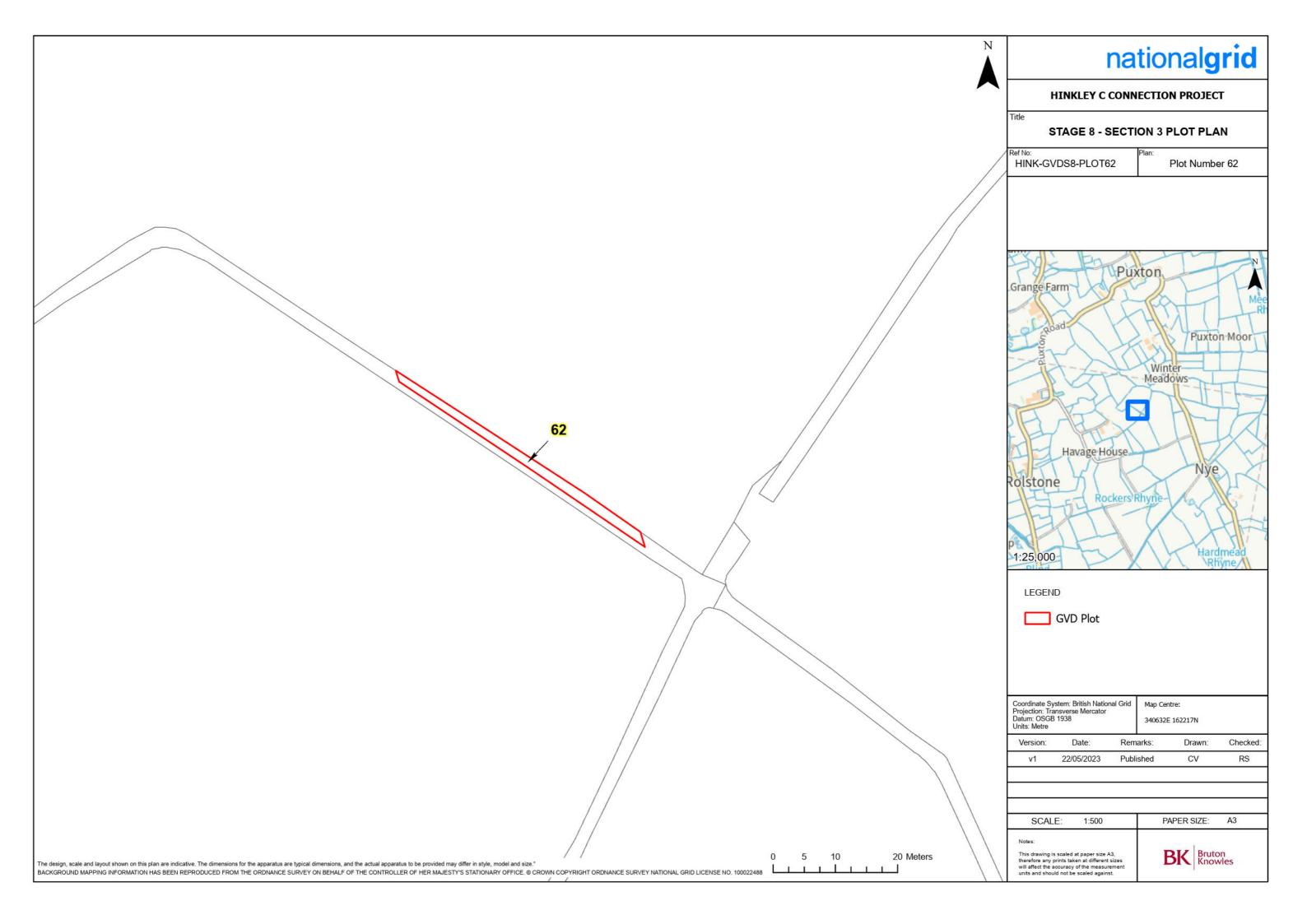


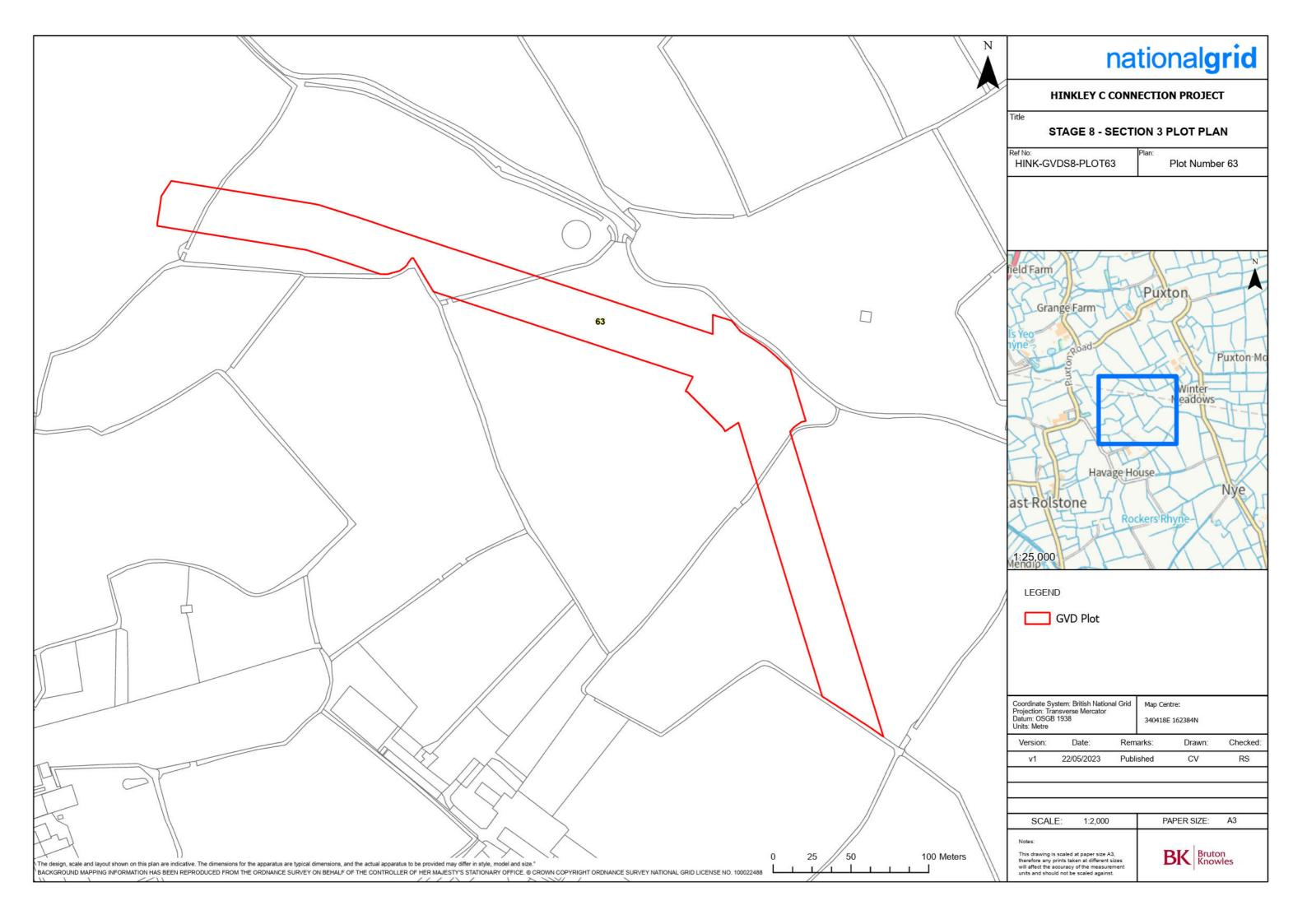


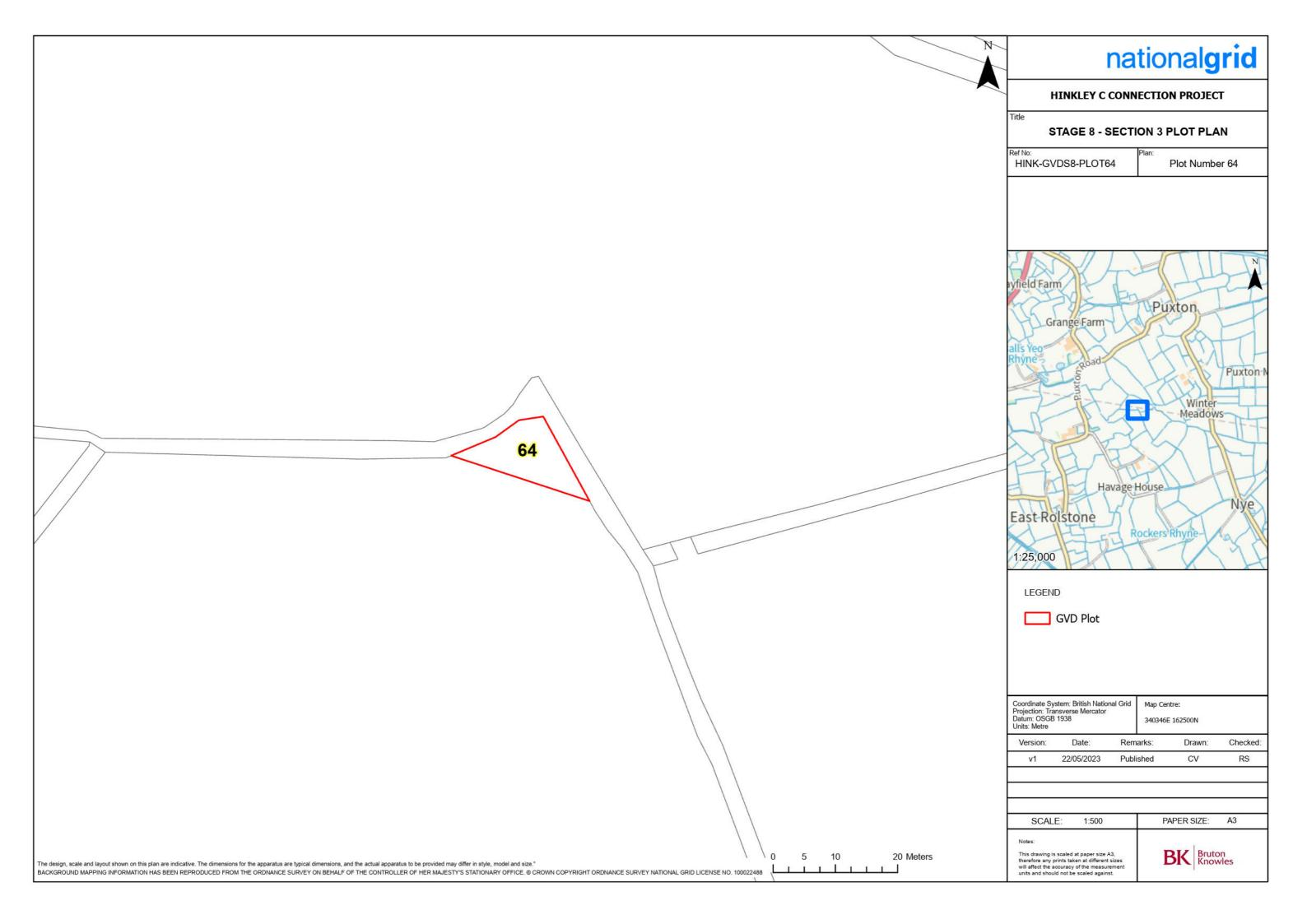


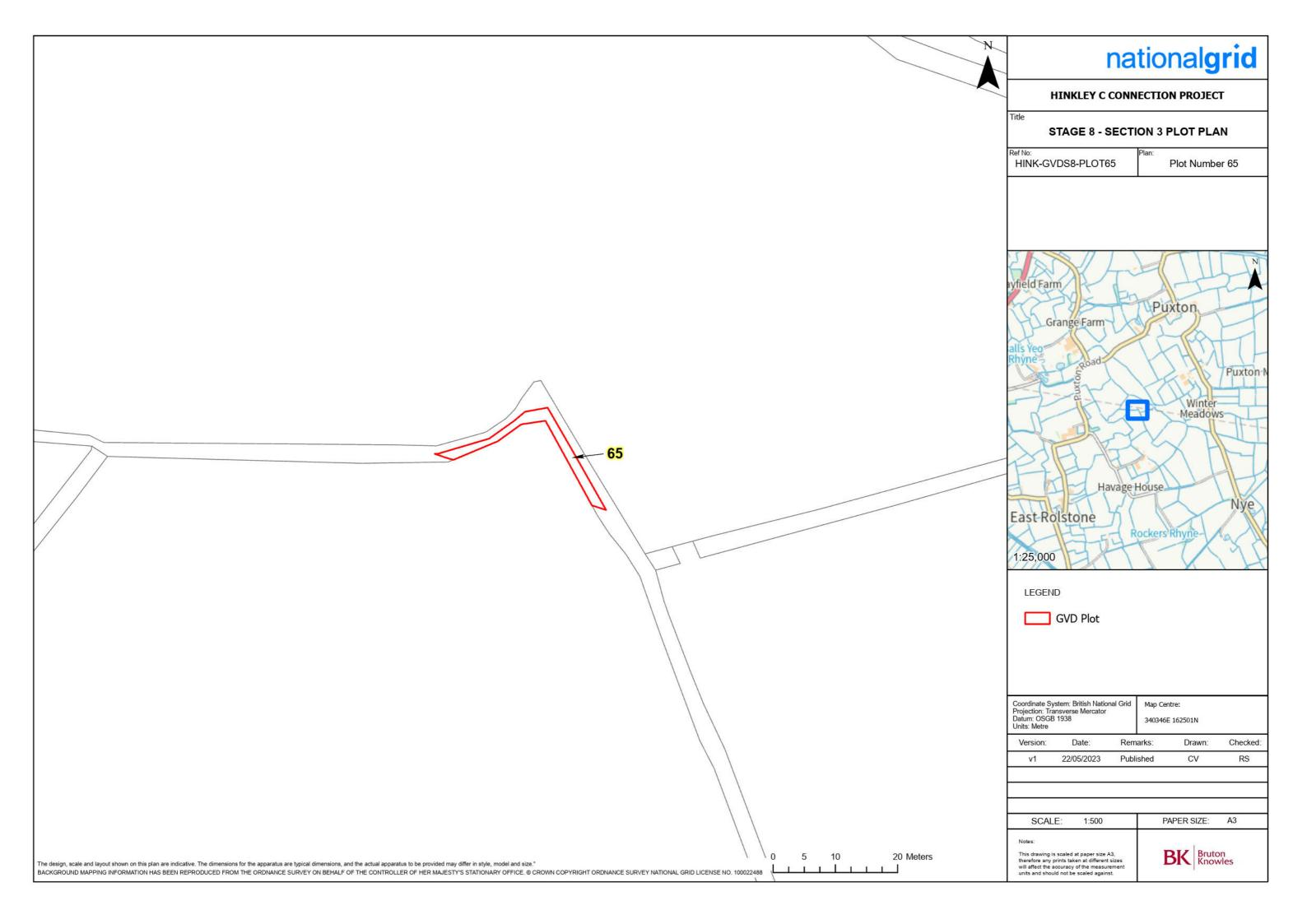


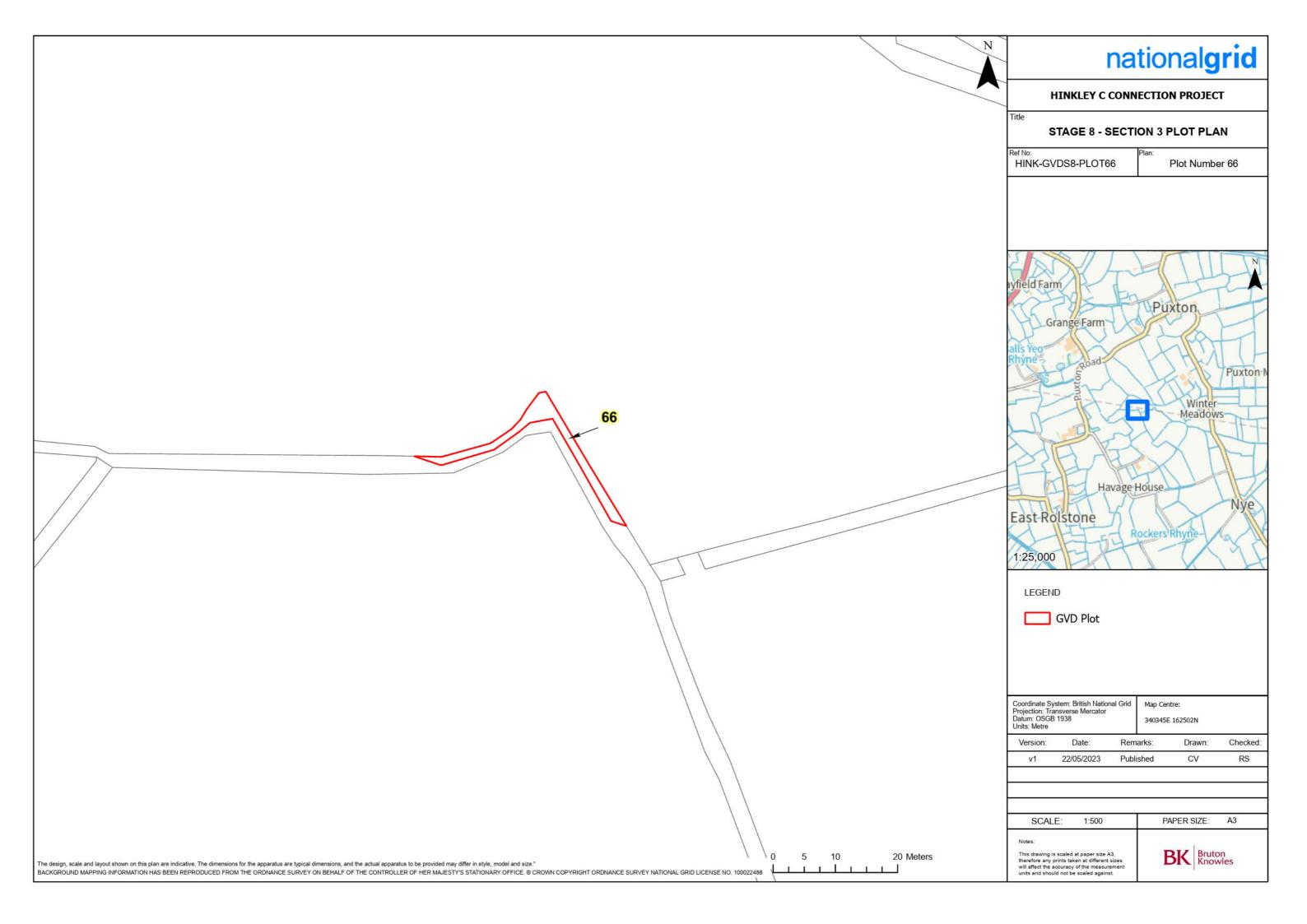




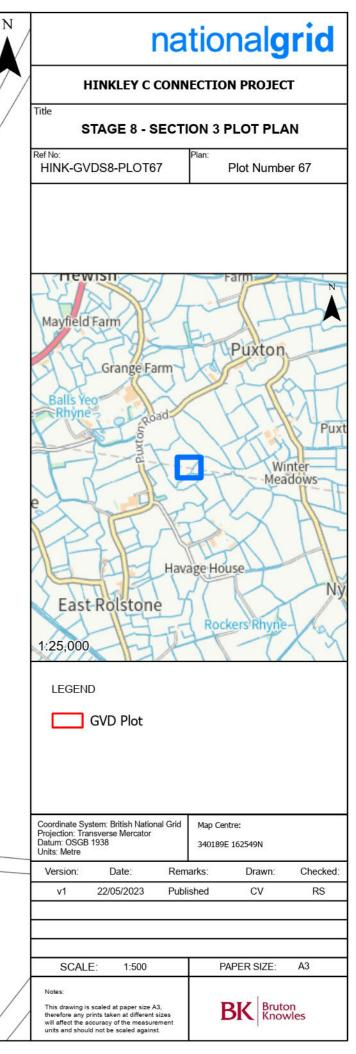




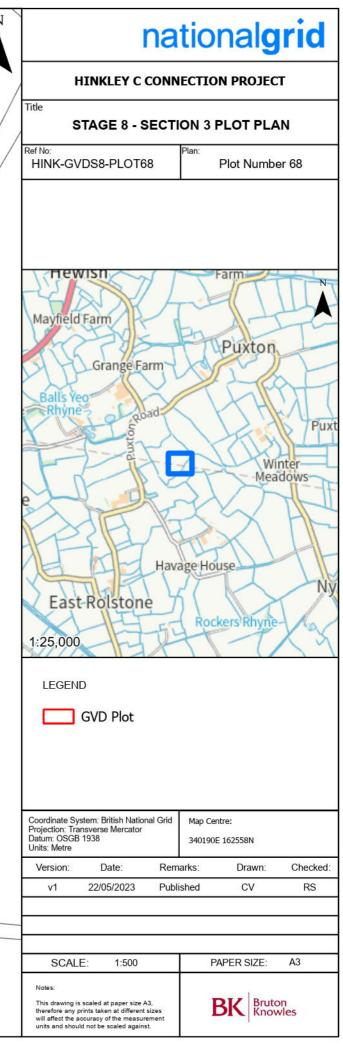


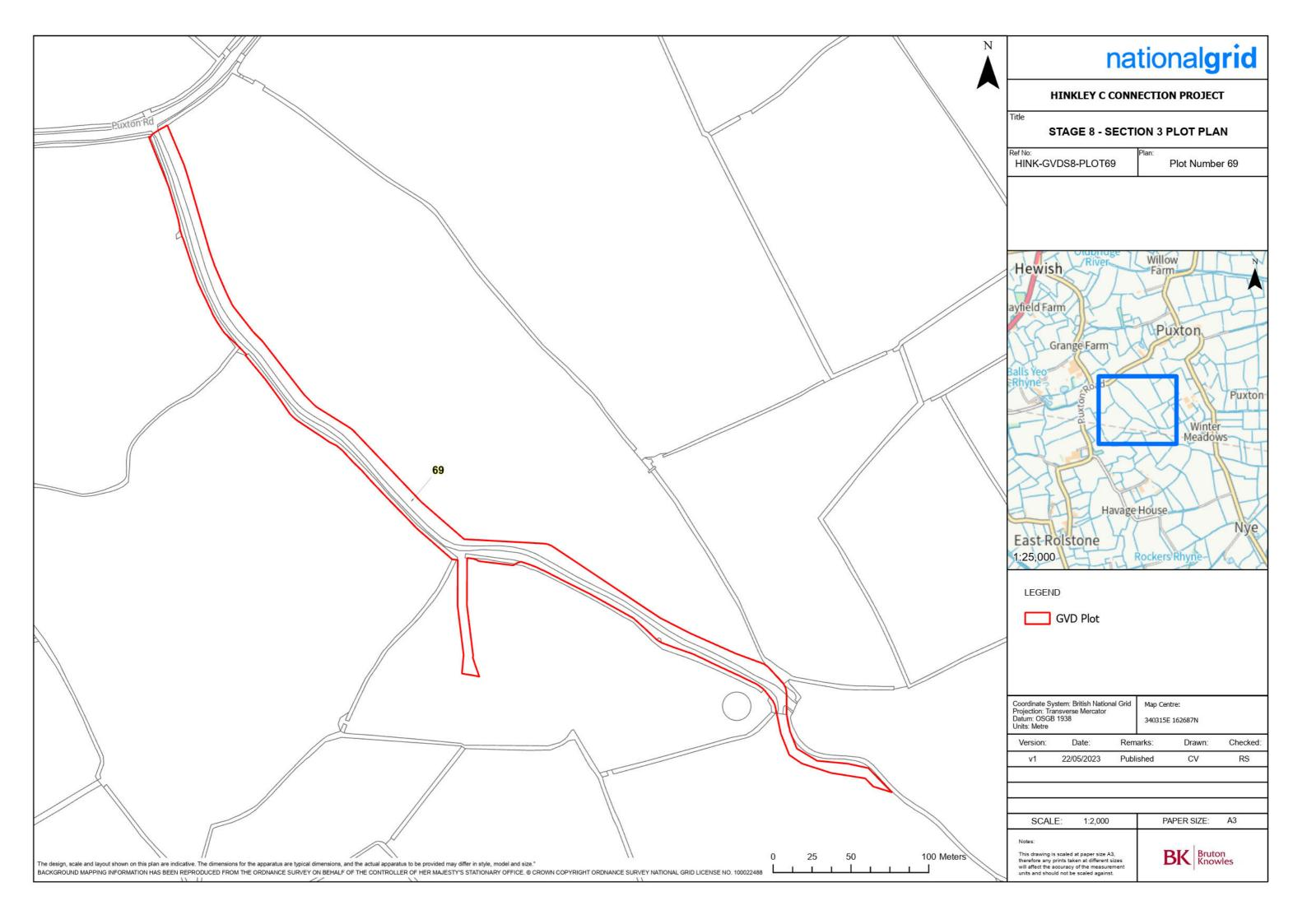


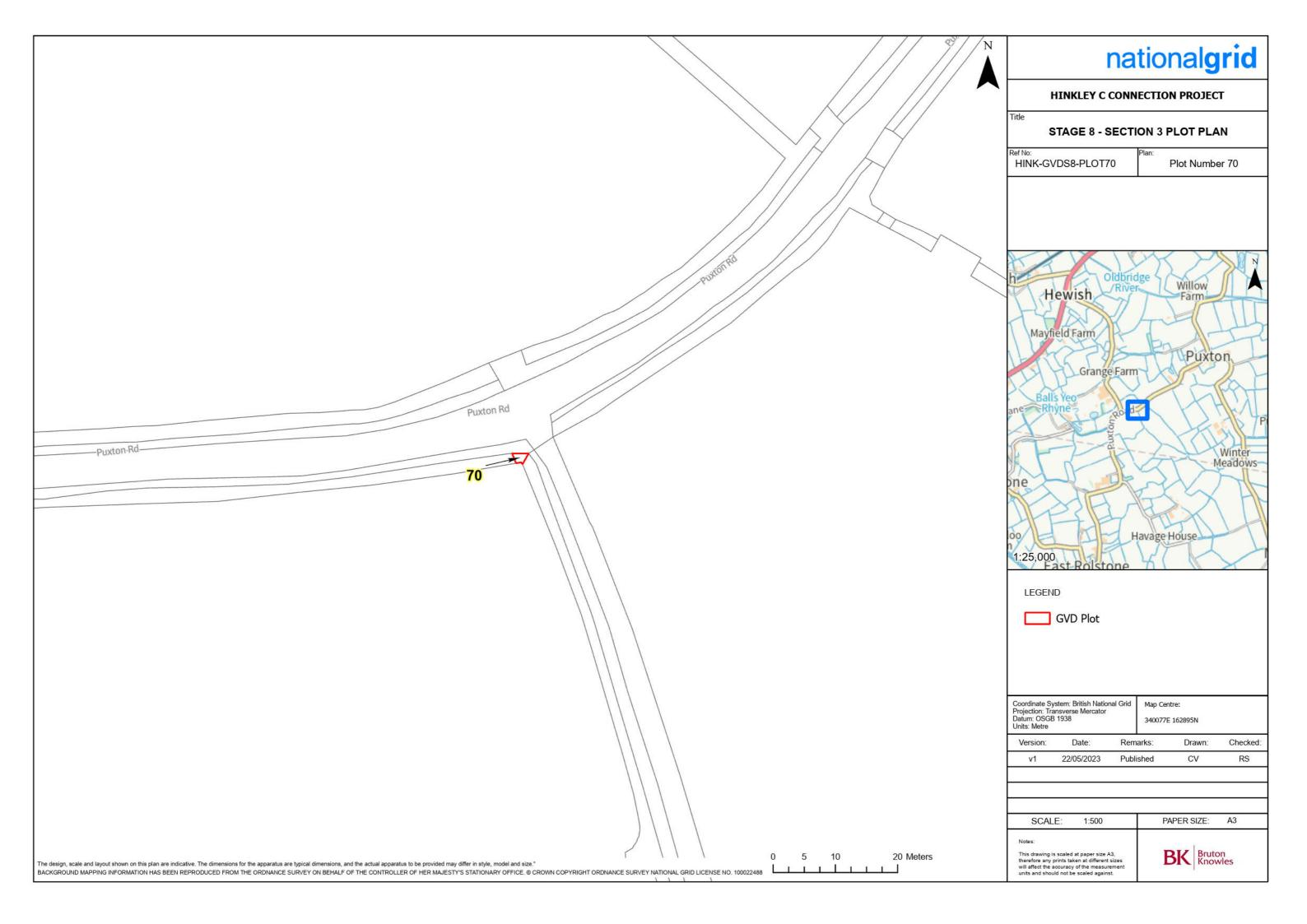
	67-
The design, scale and layout shown on this plan are indicative. The dimensions fo BACKGROUND MAPPING INFORMATION HAS BEEN REPRODUCED FROM T	the apparatus are typical dimensions, and the actual apparatus to be provided may differ in style, model and size.* HE ORDNANCE SURVEY ON BEHALF OF THE CONTROLLER OF HER MAJESTY'S STATIONARY OFFICE. © CROWN COPYRIGHT ORDNANCE SURVEY NATIONAL GRID LICENSE NO. 100022488



	68
The design, scale and layout shown on this plan are indicative. The dimensions for the apparatus are typical dimen BACKGROUND MAPPING INFORMATION HAS BEEN REPRODUCED FROM THE ORDNANCE SURVEY ON B	sions, and the actual apparatus to be provided may differ in style, model and size." EHALF OF THE CONTROLLER OF HER MAJESTY'S STATIONARY OFFICE. © CROWN COPYRIGHT ORDNANCE SURVEY NATIONAL GRID LICENSE NO. 100022488







		Bayton Rd
	PUXO	
	71 Puxton Rd	
Puxton-Rd	E	
The design, scale and layout shown on this plan are indicative. The dimensions for the apparatus are typical dimensions, and the actual apparatus BACKGROUND MAPPING INFORMATION HAS BEEN REPRODUCED FROM THE ORDNANCE SURVEY ON BEHALF OF THE CONTROLLE	us to be provided may differ in style, model and size." ER OF HER MAJESTY'S STATIONARY OFFICE. © CROWN COPYRIGHT ORDNANCE SURVEY NATIONAL GRID	0 5 10 20 Meters



