

Llywodraeth Cymru Welsh Government

CERTIFICATE UNDER PARAGRAPH 6 OF SCHEDULE 3 TO THE ACQUISITION OF LAND ACT 1981

COMPULSORY ACQUISITION OF LAND AND RIGHTS OVER LAND TO FACILITATE THE PROPOSED NATIONAL GRID ELECTRICITY TRANSMISSION PLC (DINORWIG TO PENTIR CABLE REPLACEMENT PROJECT) COMPULSORY PURCHASE ORDER 2021

WHEREAS National Grid Electricity Transmission Plc has made the abovenamed order which will authorise the compulsory acquisition of rights over land which forms part of an open space, as defined in paragraph 6(5) of Schedule 3 of the Acquisition of Land Act 1981 ("the 1981 Act").

The rights to be acquired over land forming part of an open space are described in the Schedule hereto and are shown on the Map annexed to this certificate.

The Welsh Ministers **HEREBY CERTIFY**, in exercise of their powers under paragraph 6(1)(a) of Schedule 3 to the 1981 Act that they are satisfied that the land affected by the right to be acquired, when burdened with that right, will be no less advantageous to those persons in whom it is vested and other person, if any, entitled to rights of common or other rights, and to the public, than it was before.

Yours sincerely

Without

Ceri Witchard Head of Land, Nature and Forestry Division Welsh Government

Signed under authority of the Minister for Rural Affairs and North Wales and Treynydd.

SCHEDULE

Relevant Open Space Land

HDD3 Area

5-14	Cable Rights in respect of approximately 5,714 square
	metres of grassland, copse, hedgerow, and overhead
	electricity cables, to the south Craig Y Dinas, Llanddeiniolen

HDD1 Area

8-05	Cable Rights in respect of approximately 1,103 square metres of lake (Llyn Padarn) to the west of the National Slate Museum, Llanberis
8-06	Cable Rights in respect of approximately 26 square metres of lake (Llyn Padarn) to the west of the National Slate Museum, Llanberis
8-07	Cable Rights in respect of approximately 1,466 square metres of river, bed and banks (Afon y Bala) to the west of the National Slate Museum, Llanberis

Open Access Grazing Land Area

8-08	Cable Rights in respect of approximately 21,496 square metres of agricultural grazing land, hedgerows, footway, public footpath (Llanberis/48), and overhead electricity cables, to the north east of the A4086, Llanberis
8-09	Cable Rights in respect of approximately 7,117 square metres of grassland, footways and copse to the north of Electric Mountain Visitors Centre, Llanberis

Ger Y Llyn Car Park Picnic Area

8-21	Cable Rights in respect of approximately 568 square metres of grassed area and copse adjacent to the Ger Y Llyn car park, Llanberis
8-22	Cable Rights in respect of approximately 72 square metres of grassed area adjacent to the Ger Y Llyn car park, Llanberis
8-23	Cable Rights in respect of approximately 965 square metres of grassed area, footway, boat ramp, hardstanding and public footpath (Llanberis/48) adjacent to the Ger Y Llyn car park, Llanberis

HDD2 Area

8-40	Cable Rights and Construction and Compound Rights in respect of approximately 4,623 square metres of agricultural grazing land and access
	track to the north east of the A4086, Llanberis
8-41	Construction and Compound Rights in respect of approximately 2,804 square metres of agricultural grazing

	land, access track and copse to the north east of the A4086, Llanberis
8-46	Cable Rights in respect of approximately 3,156 square metres of agricultural grazing land, access track and public footpath (Llanberis/48) to the north east of the A4086, Llanberis
8-47	Cable Rights in respect of approximately 2,451 square metres of river, bed and banks (Afon y Bala) and public footpath (Llanberis/48) to the north east of the A4086, Llanberis

Padarn Lake Playground Area

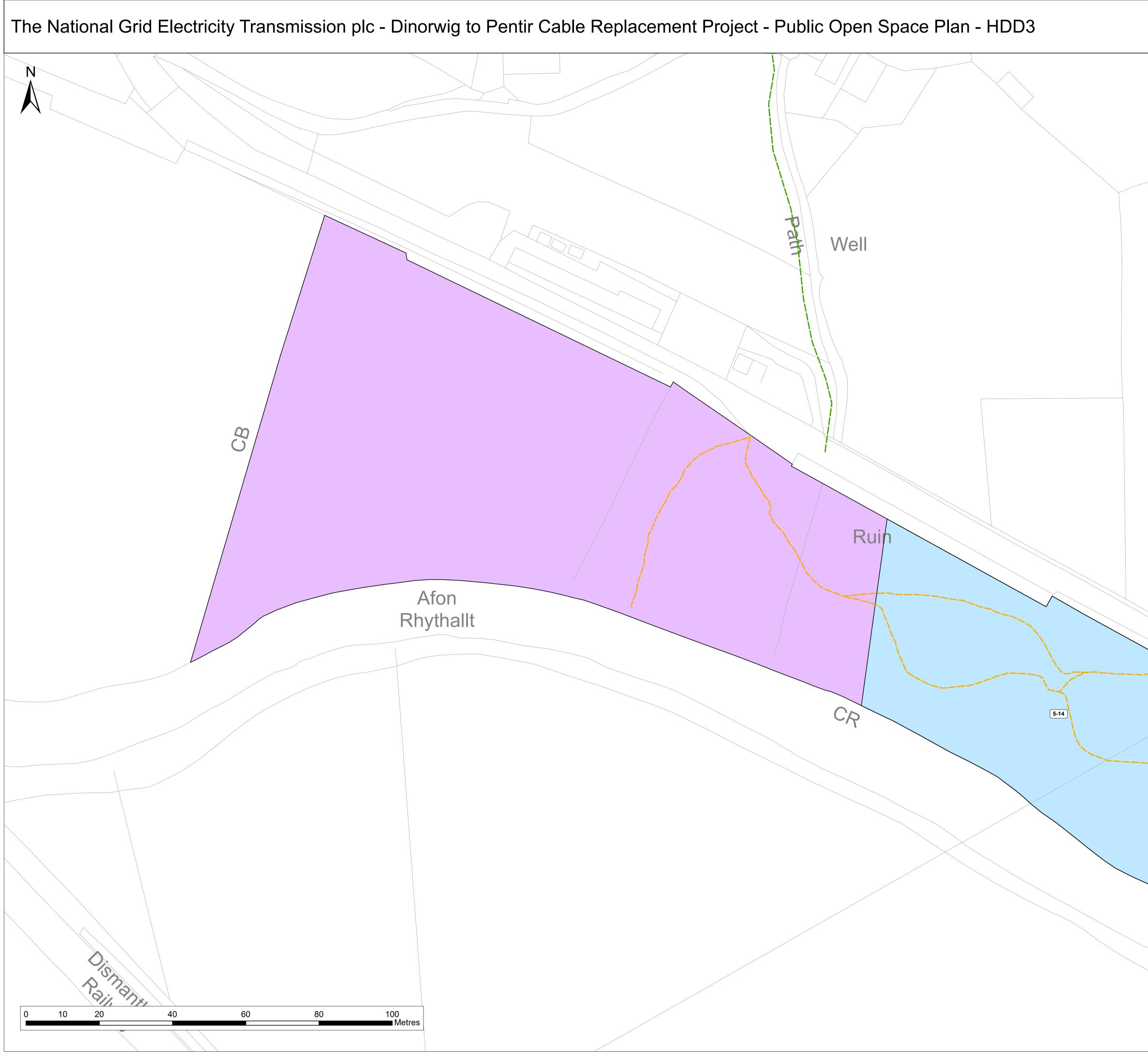
8-27	Cable Rights in respect of approximately 359 square metres of padarn Lake playground and public footway to the east of A4086, Llanberis
8-28	Cable Rights in respect of approximately 61 square metres of padarn Lake playground and public footway to the east of A4086, Llanberis
8-29	Cable Rights in respect of approximately 750 square metres of padarn Lake playground and public footpath (Llanberis/48) to the east of A4086, Llanberis
8-30	Cable Rights in respect of approximately 11 square metres of grassed verge (A4086, Llanberis)
8-31	Cable Rights in respect of approximately 8 square metres of grassed verge (A4086, Llanberis)
8-32	Cable Rights in respect of approximately 70 square metres of grassed verge (A4086, Llanberis)

Llafn y Cewri Roadside Verge Area

8-32a	Cable Rights in respect of approximately 502 square metres
	of verge, grassed area and footways adjacent to the A4086,
	Llanberis

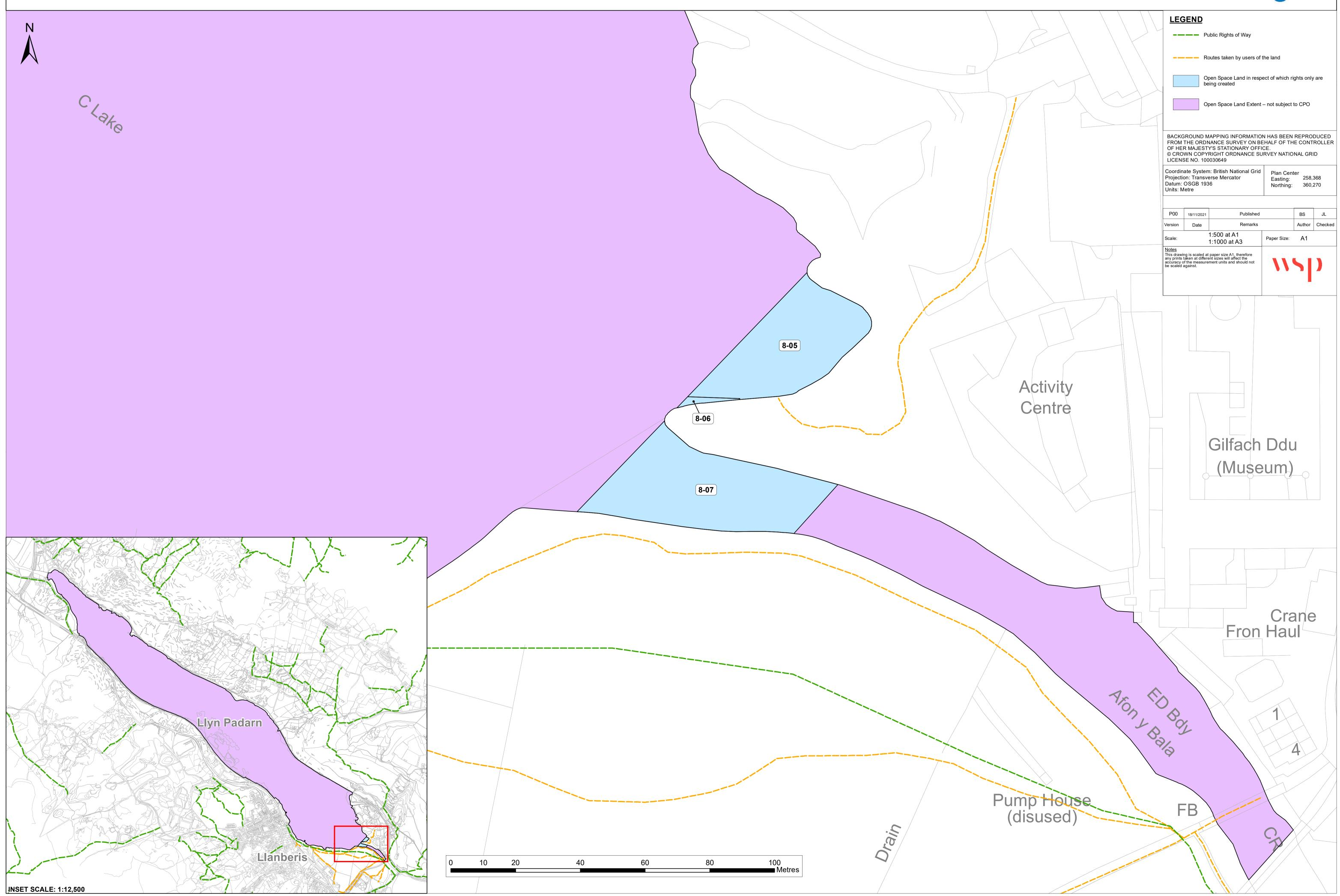
Walled Area

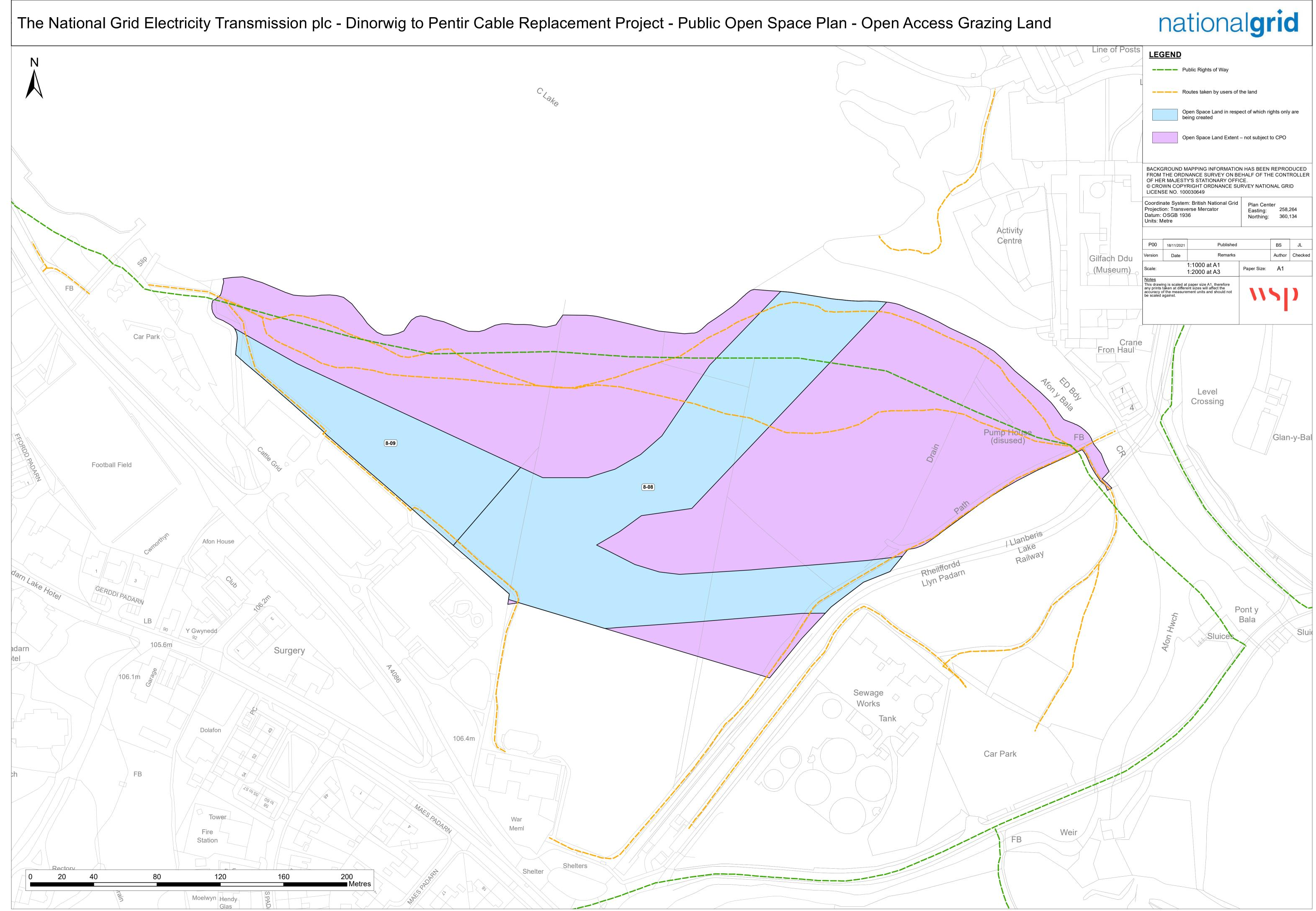
8-56	Construction and Operational Access Rights in respect of approximately 108 square metres of hardstanding adjacent to the Vivian Dive Centre, Llanberis
8-57	Cable Rights in respect of approximately 248 square metres of hardstanding and building adjacent to the Vivian Dive Centre, Llanberis

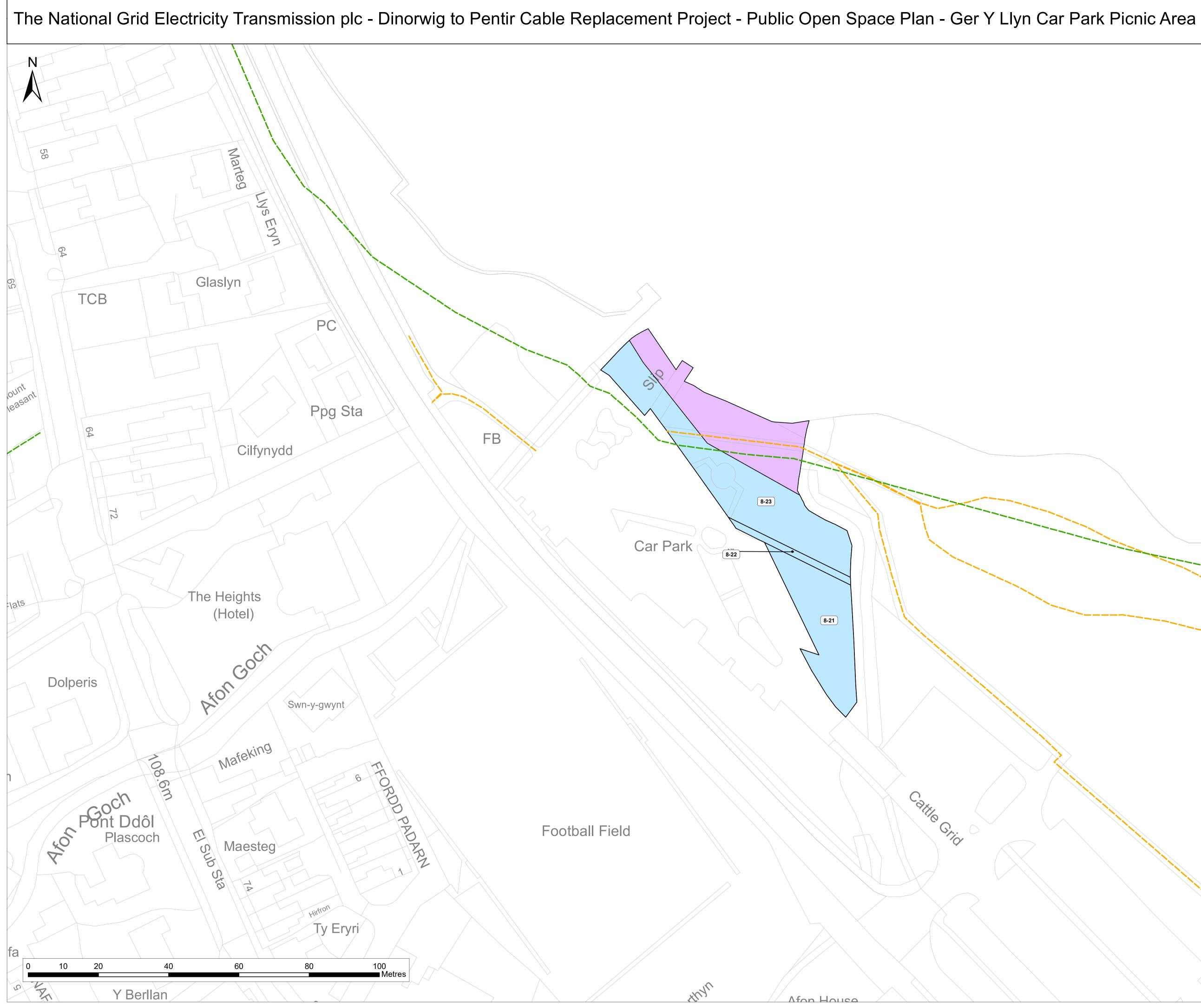




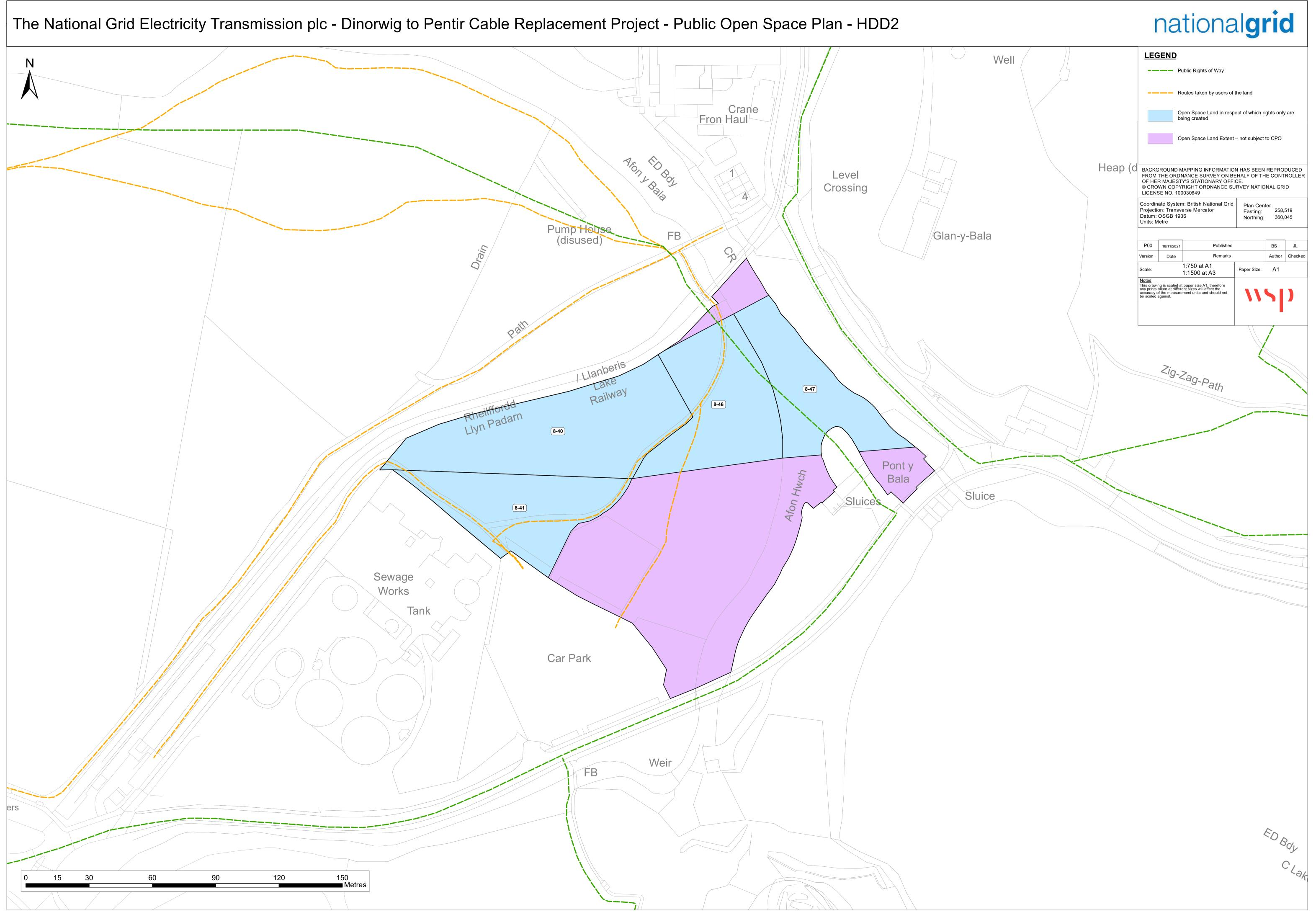


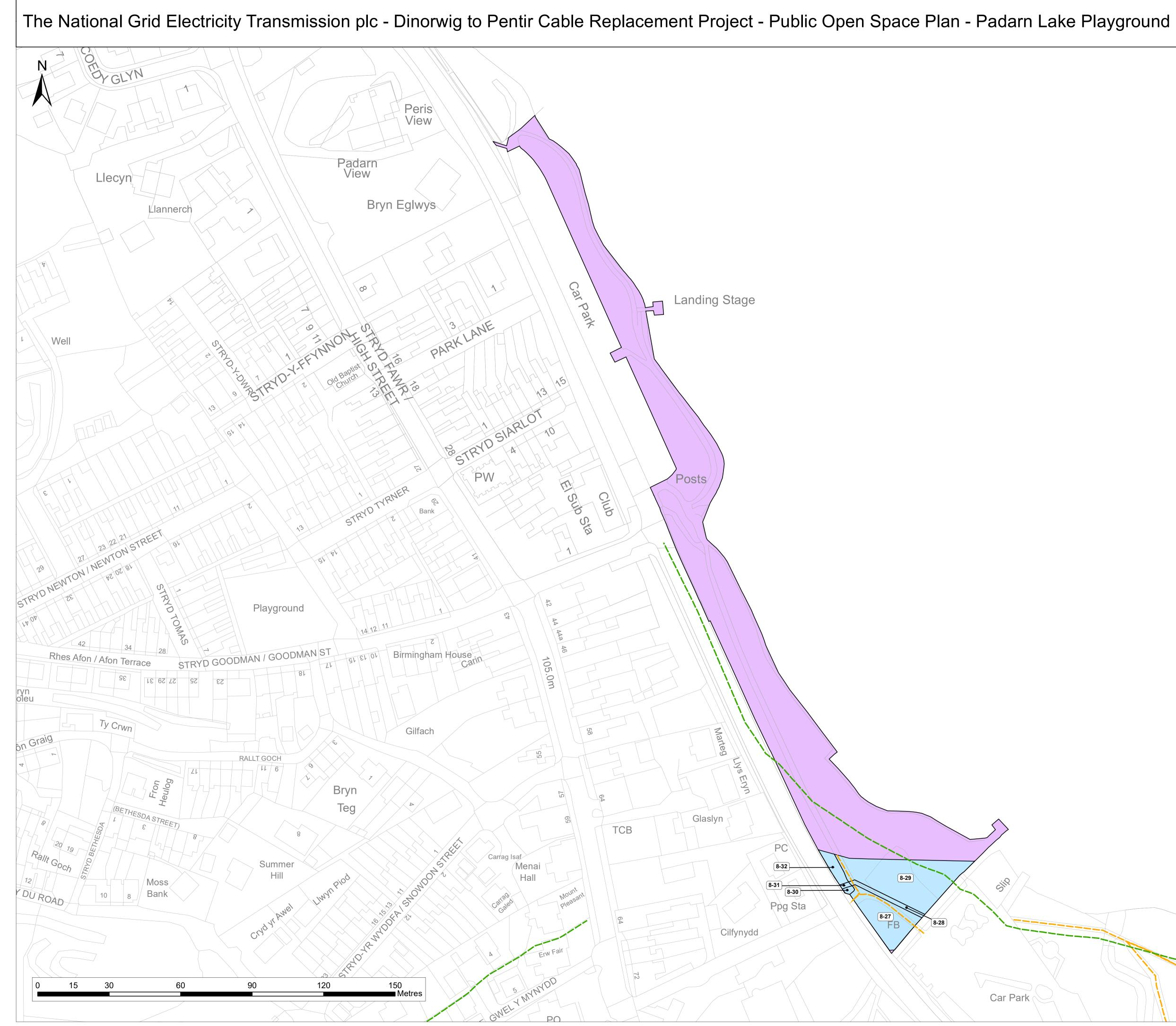




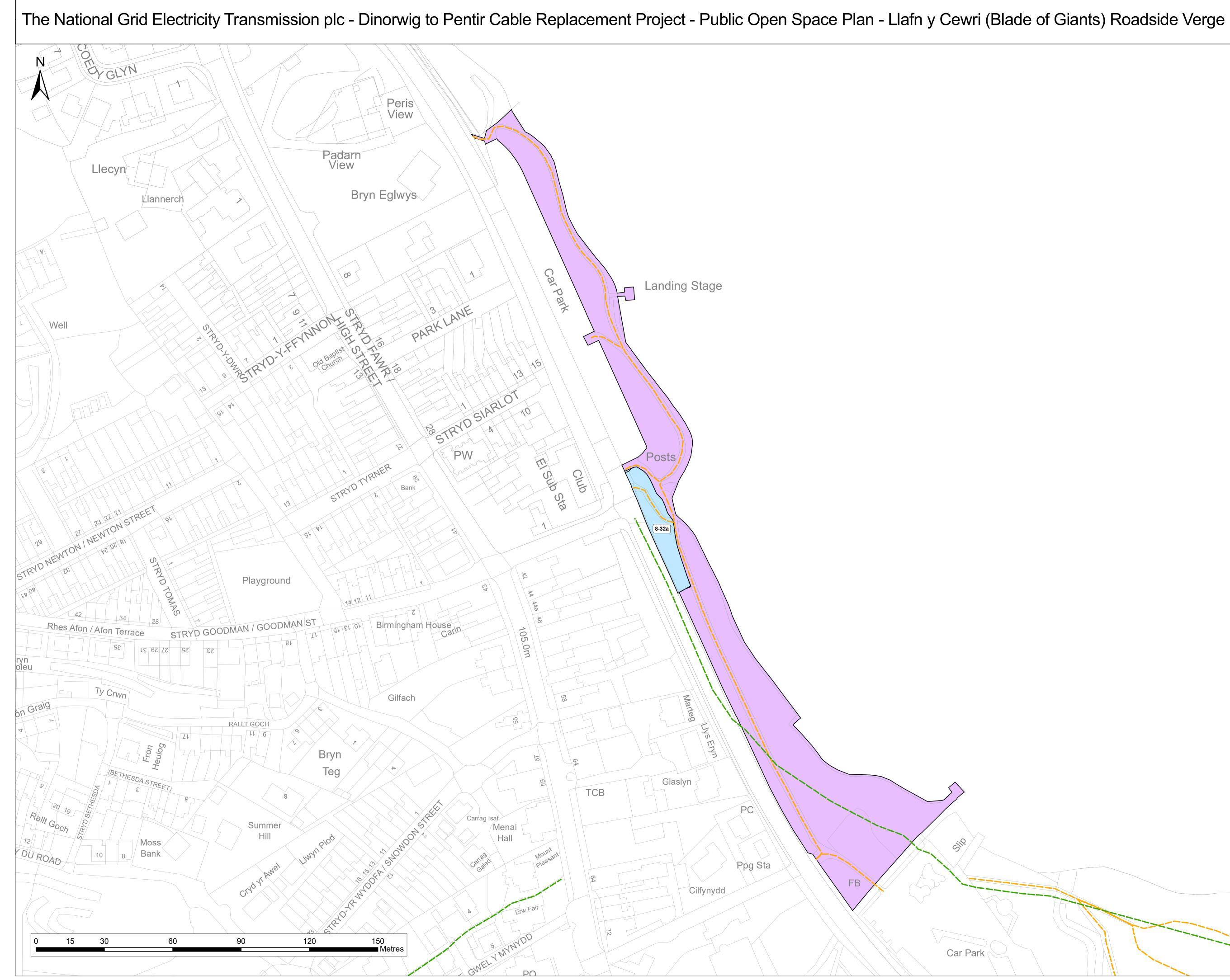


<u>LEGEND</u>							
_	– – – Public Rights of Way						
	Routes taken by users of the land						
	Open Space Land in respect of which rights only are being created						
	Open Space Land Extent – not subject to CPO						
BACKGROUND MAPPING INFORMATION HAS BEEN REPRODUCED FROM THE ORDNANCE SURVEY ON BEHALF OF THE CONTROLLER OF HER MAJESTY'S STATIONARY OFFICE. © CROWN COPYRIGHT ORDNANCE SURVEY NATIONAL GRID LICENSE NO. 100030649 Coordinate System: British National Grid Projection: Transverse Mercator Datum: OSGB 1936 Units: Metre							
P00	18/11/2021	Published		BS	JL		
Version	Date	Remarks		Author	Checked		
Scale: 1:500 at A1 1:1000 at A3			Paper Size:	A1			
Notes This drawing is scaled at paper size A1, therefore any prints taken at different sizes will affect the accuracy of the measurement units and should not be scaled against.			\\	5)		

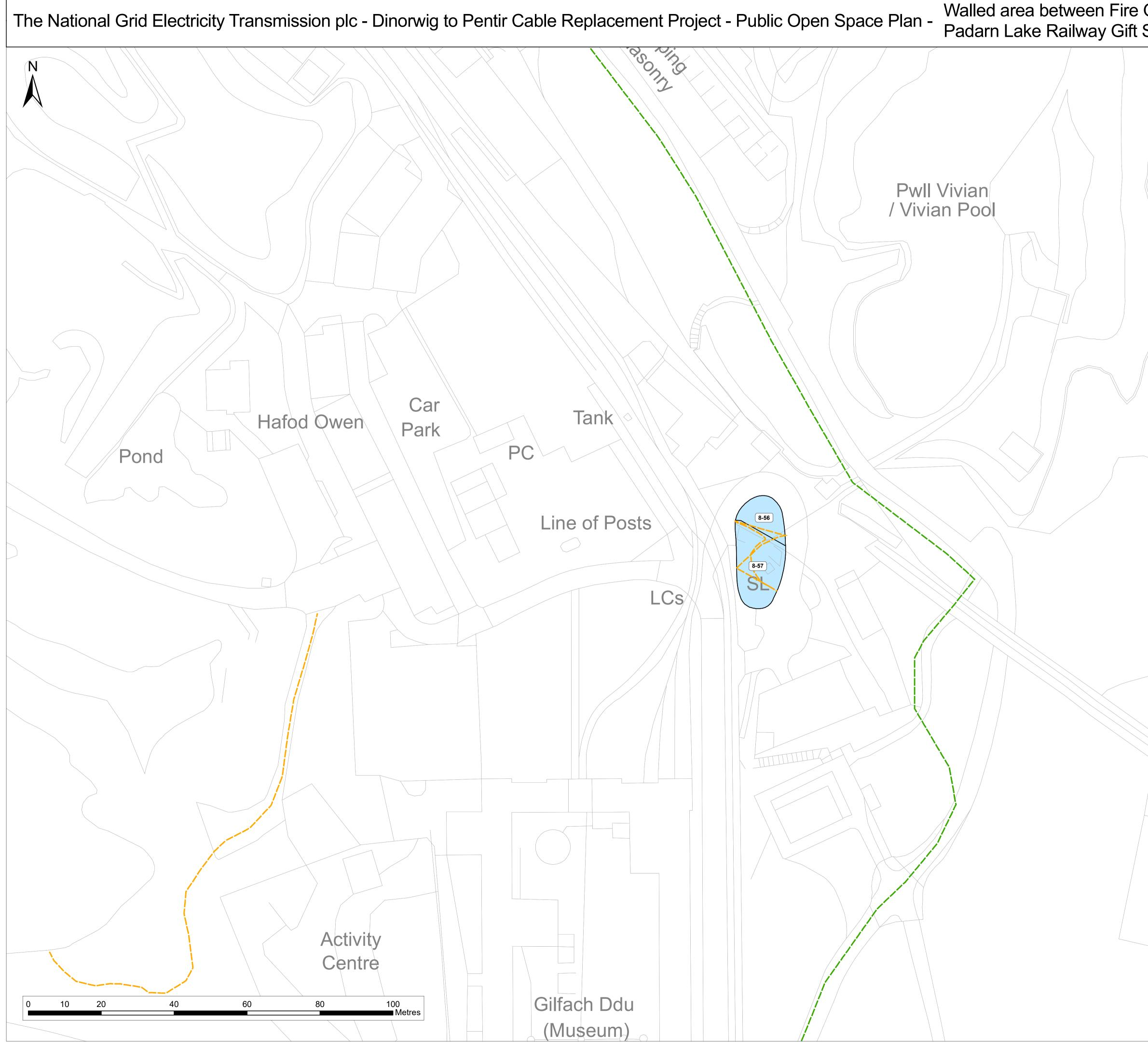




LEGEND							
	– – – Public Rights of Way						
	Routes taken by users of the land						
	Open Space Land in respect of which rights only are being created						
	Open Space Land Extent – not subject to CPO						
BACKGROUND MAPPING INFORMATION HAS BEEN REPRODUCED FROM THE ORDNANCE SURVEY ON BEHALF OF THE CONTROLLER OF HER MAJESTY'S STATIONARY OFFICE. © CROWN COPYRIGHT ORDNANCE SURVEY NATIONAL GRID LICENSE NO. 100030649							
Projectio Datum:	Coordinate System: British National Grid Projection: Transverse MercatorPlan Center Easting: 257,829 Northing: 360,418Datum: OSGB 1936Northing: 360,418						
P00	18/11/2021	Published		BS	JL		
Version	Date	te Remarks			Checked		
Scale: 1:750 at A1 Pail 1:1500 at A3 Pail			Paper Size:	A1			
Notes This drawing is scaled at paper size A1, therefore any prints taken at different sizes will affect the accuracy of the measurement units and should not be scaled against.							



LEGEND							
_	– – – Public Rights of Way						
	– – – – Routes taken by users of the land						
	Open Space Land in respect of which rights only are being created						
	Open Space Land Extent – not subject to CPO						
FROM OF HEI © CRO	BACKGROUND MAPPING INFORMATION HAS BEEN REPRODUCED FROM THE ORDNANCE SURVEY ON BEHALF OF THE CONTROLLER OF HER MAJESTY'S STATIONARY OFFICE. © CROWN COPYRIGHT ORDNANCE SURVEY NATIONAL GRID LICENSE NO. 100030649						
Coordinate System: British National Grid Projection: Transverse MercatorPlan Center Easting:257,829Datum: OSGB 1936Northing:360,418							
P00	26/11/2021	Published		BS	JL		
Version	Date	Remarks		Author	Checked		
Scale: 1:750 at A1 1:1500 at A3			Paper Size:	A1			
Notes This drawing is scaled at paper size A1, therefore any prints taken at different sizes will affect the accuracy of the measurement units and should not be scaled against.				51)		



Queen Shed and Shop & Café	I	na	tio	na	g	ric	b	
	LEGEND Public Rights of Way Routes taken by users of the land Open Space Land in respect of which rights only are being created							
	BACKGROUND MAPPING INFORMATION F FROM THE ORDNANCE SURVEY ON BEHA OF HER MAJESTY'S STATIONARY OFFICE © CROWN COPYRIGHT ORDNANCE SURV LICENSE NO. 100030649 Coordinate System: British National Grid Projection: Transverse Mercator Datum: OSGB 1936 Units: Metre P00 26/11/2021 Published				HALF OF TH CE. RVEY NATIC Plan Cen Easting:	IALF OF THE CONTROLLER E. VEY NATIONAL GRID Plan Center		
Blondin Winding House (disused)	Version Scale: <u>Notes</u>	Date ing is scaled a taken at differ of the measure			Paper Size:	Author A1	Checked	
Heap (dis)		SUSA	9					
Path								