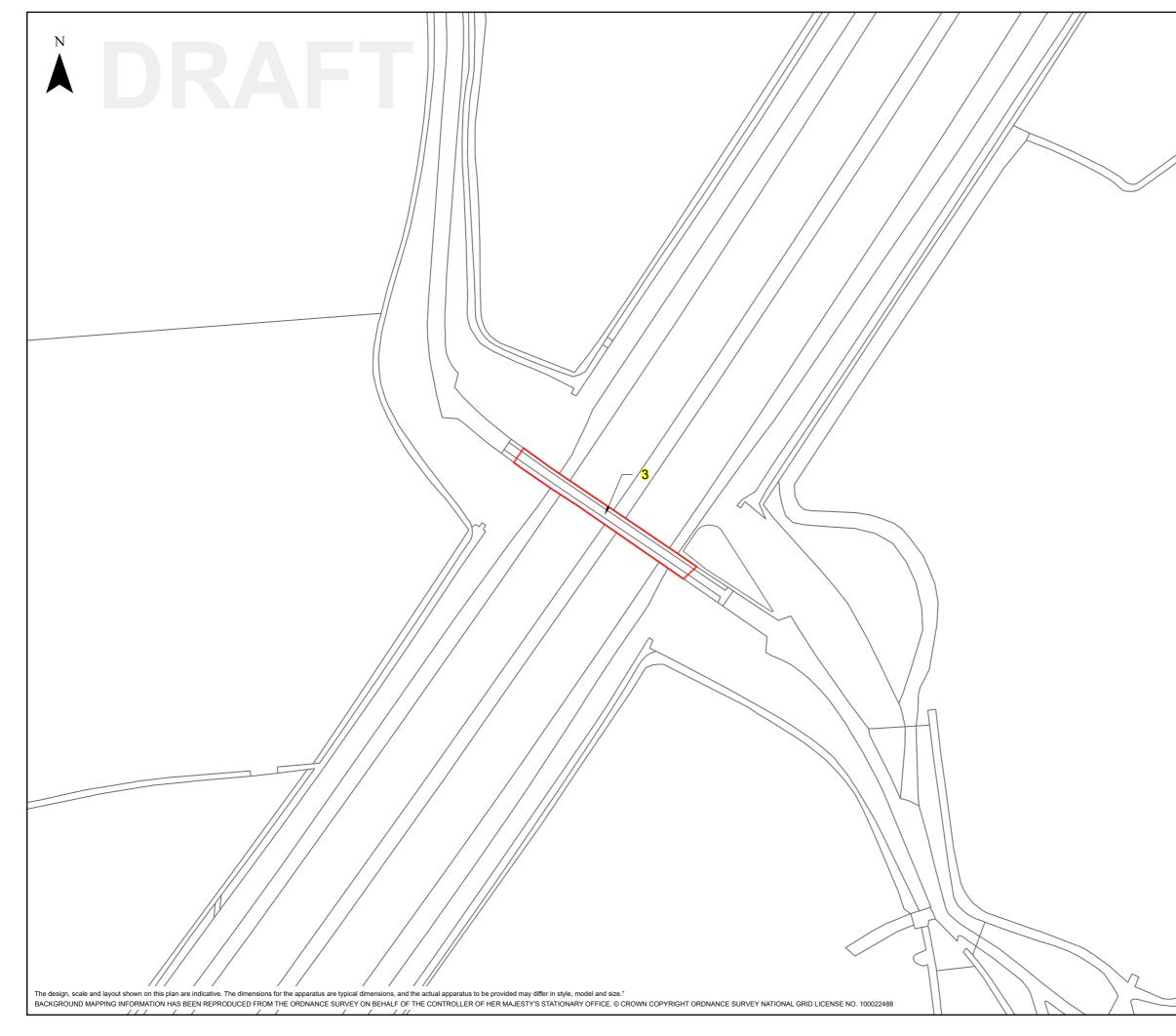
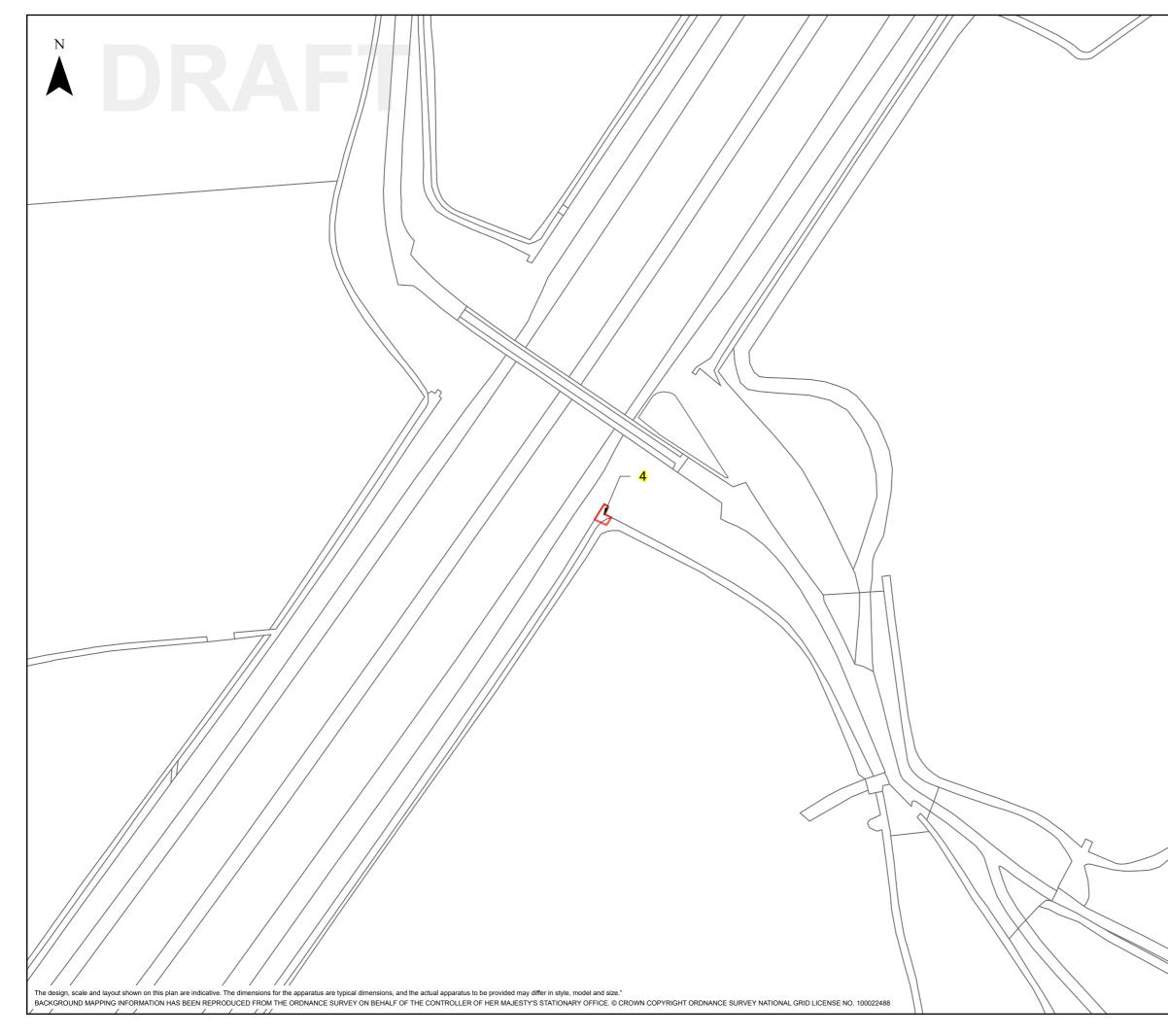


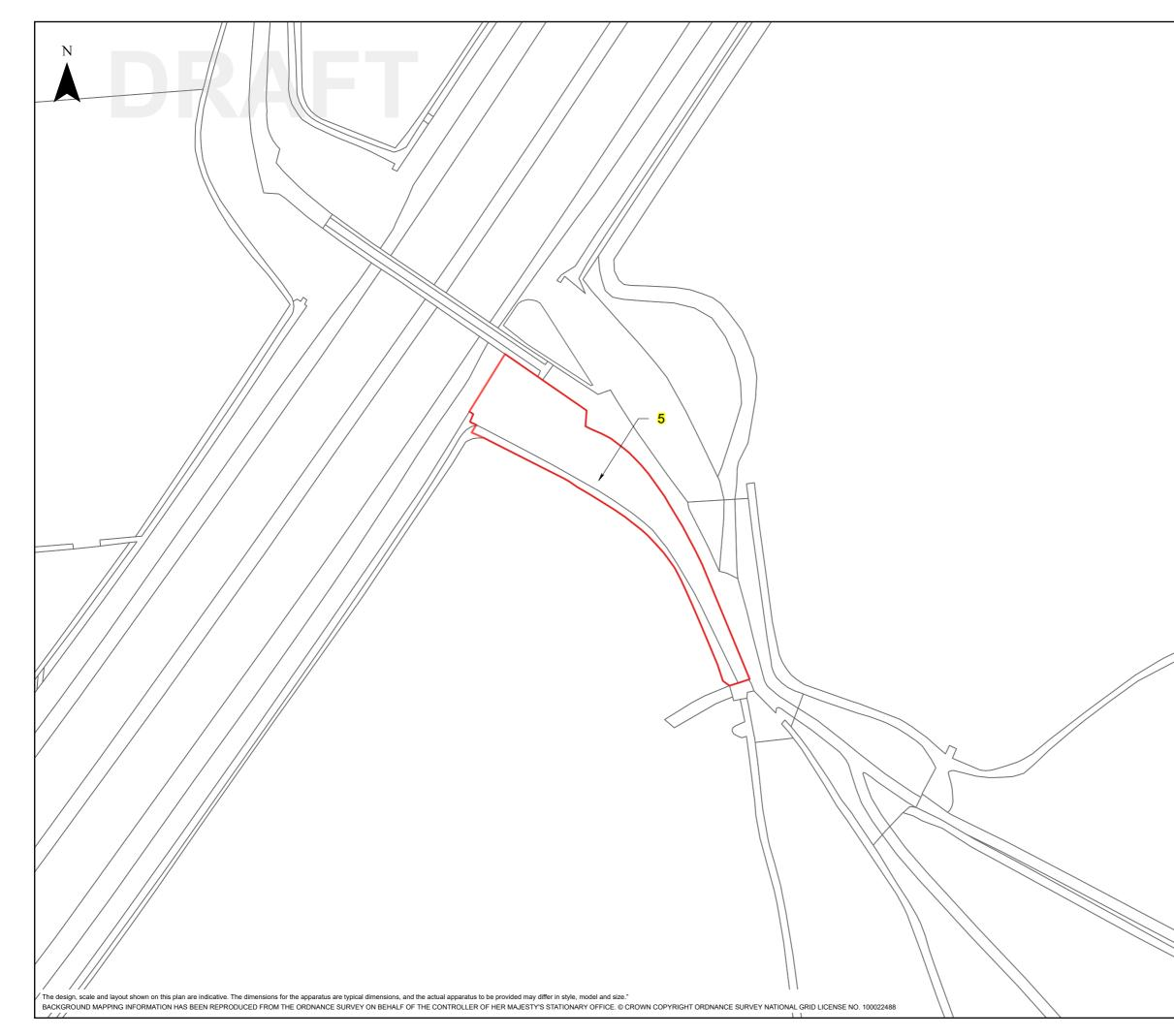
national gr i			grid		
	HINKLEY C CONNECTION PROJECT				
	Title STAGE 2 - SECTION 3 PLOT PLAN				
$\langle \rangle$	Ref No: HINK-GVDS2-0-PLOT2	Plan: Plot Numbe	er: 2		
	Shiplate Shiplate Wood	Christon	B bok Peak		
// //	Edingworth N 1:50,000 Mark Yeo	Old River Axe Biddisha			
// //	LEGEND				
	Coordinate System: British National Grid Projection: Transverse Mercator Datum: OSGB 1938 Units: Metre	Map Centre: 337254E 155073N			
	Version: Date: Rema	arks: Drawn:	Checked:		
	v1 01/09/2022 Publis	shed RG	RS		
	SCALE: 1:1,000	PAPER SIZE:	A3		
	Notes: This drawing is scaled at paper size A3, therefore any prints taken at different sizes will affect the accuracy of the measurement units and should not be scaled against.	BK Bruto	n /les		



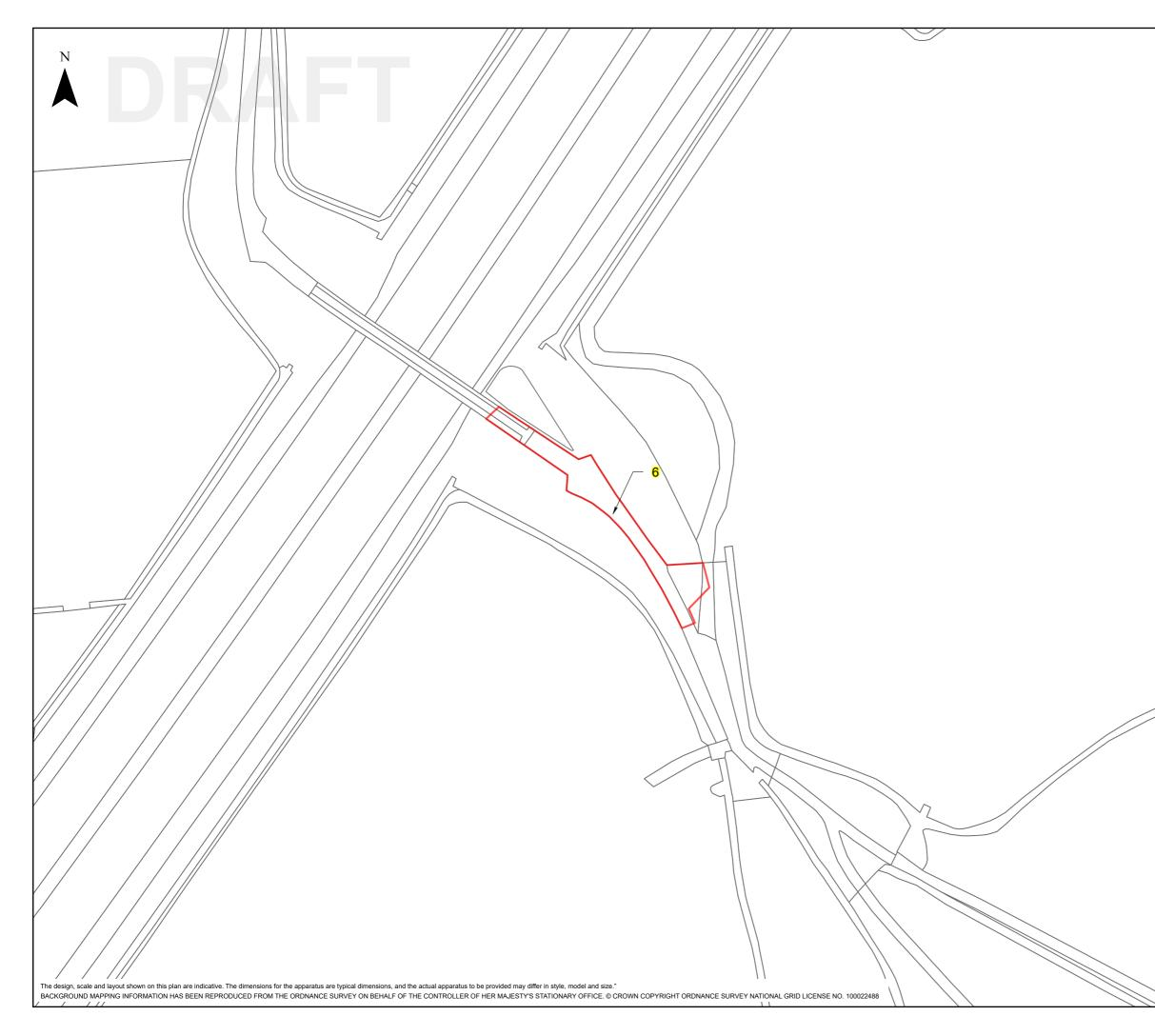
	national grid				
	HINKLEY C CONNECTION PROJECT				
	Title STAGE 2 - SECTION 3 PLOT PLAN				
	Ref No: HINK-GVDS2-0-PLOT3 Plot Number: 3				
	Shiplate Shiplate Wood River Are Did Lox Yeo Bitham Nume Did River Are Biddisham				
	LEGEND GVD Plot				
	Coordinate System: British National Grid Projection: Transverse Mercator Datum: OSGB 1938 Units: Metre				
	Version: Date: Remarks: Drawn: Checked:				
	v1 01/09/2022 Published RG RS				
	SCALE: 1:1,000 PAPER SIZE: A3				
_	Notes: This drawing is scaled at paper size A3, therefore any prints taken at different sizes will affect the accuracy of the measurement units and should not be scaled against.				

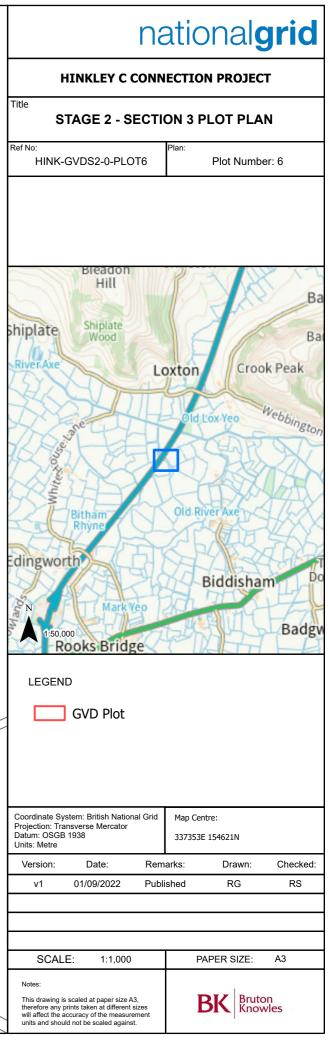


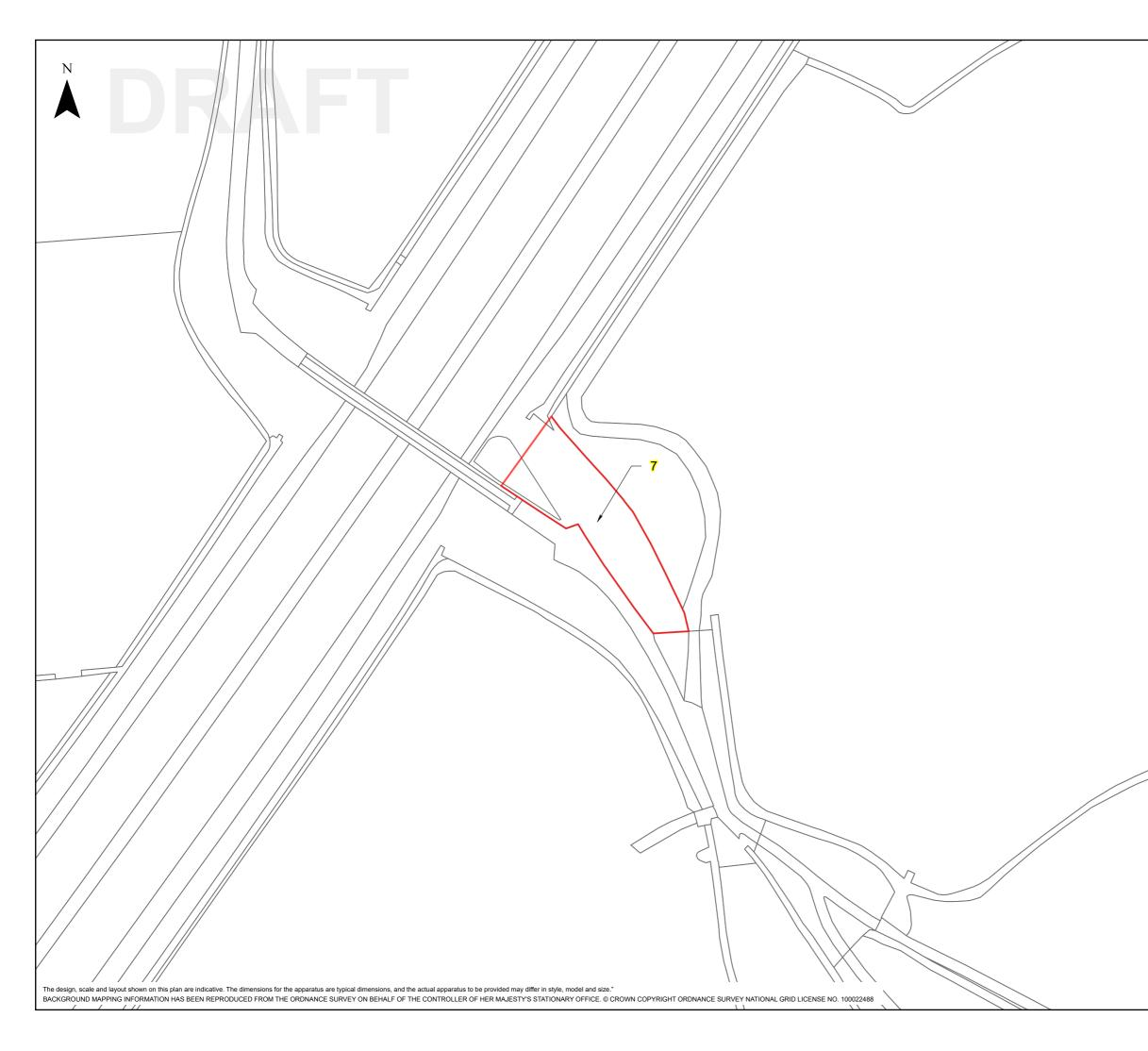
	national grid			
	HINKLEY C CONNECTION PROJECT			
	Title STAGE 2 - SECTION 3 PLOT PLAN			
	Ref No: HINK-GVDS2-0-PLOT4 Plot Number: 4			
	Bleadon Bleadon Shiplate Oxton Orock Peak Old Lox Yeo Webbington Bitham Old River Axe Biddisham Ligend Ligend Image: Color Pick Color Pick			
	Coordinate System: British National Grid Projection: Transverse Mercator Datum: OSGB 1938 Units: Metre 337313E 154630N			
	Version: Date: Remarks: Drawn: Checked:			
	v1 01/09/2022 Published RG RS			
	SCALE: 1:1,000 PAPER SIZE: A3			
/ // /	Notes: This drawing is scaled at paper size A3, therefore any prints taken at different sizes will affect the accuracy of the measurement units and should not be scaled against.			



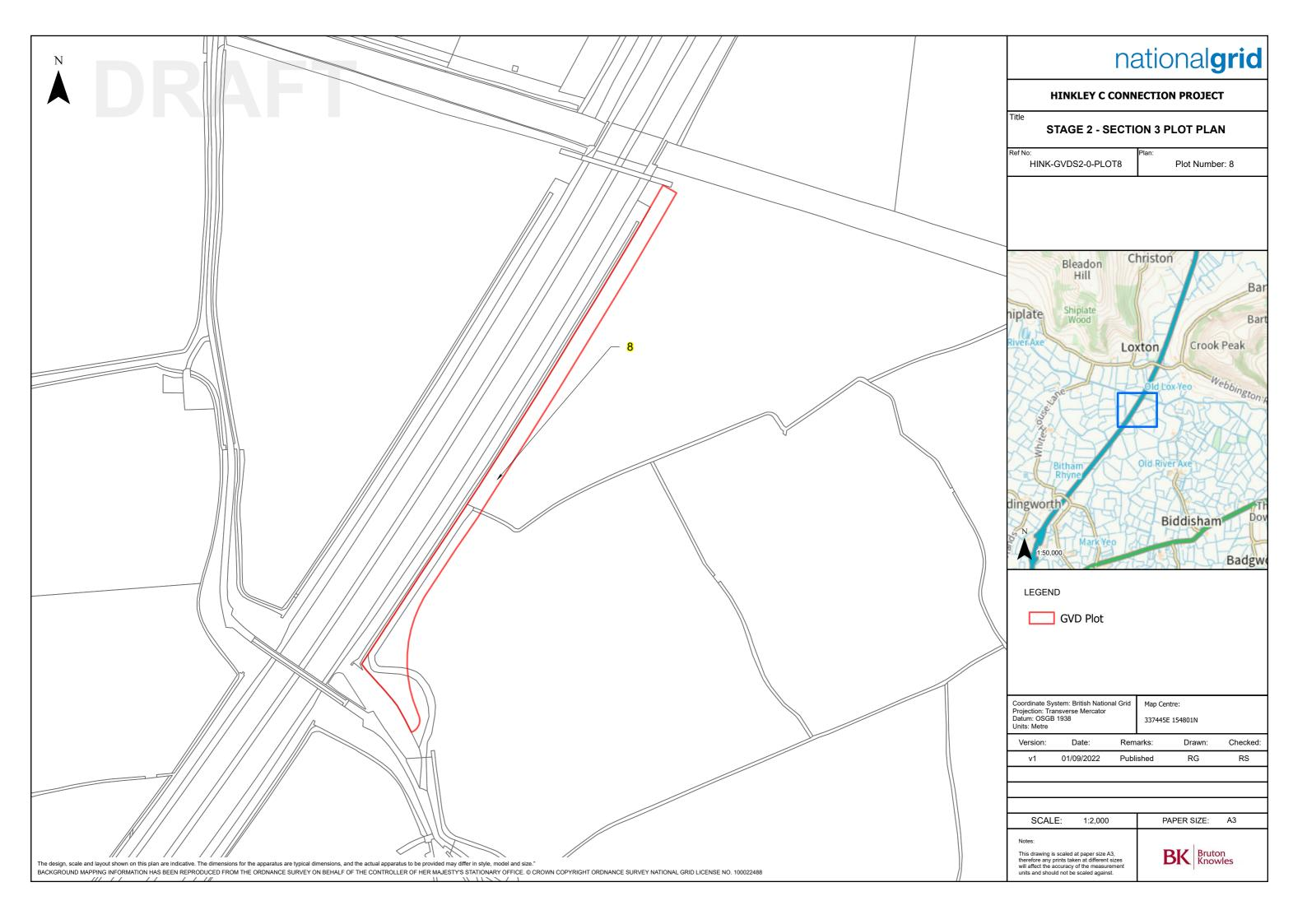
	national grid				
	HINKLEY C CONNECTION PROJECT				
	Title STAGE 2 - SECTION 3 PLOT PLAN				
	Ref No: HINK-GVDS2-0-PLOT5	n: Plot Number: 5			
	Shiplate Shiplate N Bitham Rhyne Bitham Rhyne Bitham Rhyne Bitham Rhyne	on Crook Peak Old Lox Yeo Webbington Id River Axe Biddisham			
	LEGEND				
	GVD Plot				
	Projection: Transverse Mercator	ap Centre: 37351E 154603N			
	Version: Date: Remarks	: Drawn: Checked:			
	v1 01/09/2022 Publishe	d RG RS			
/					
11	SCALE: 1:1,000	PAPER SIZE: A3			
/	Notes: This drawing is scaled at paper size A3, therefore any prints taken at different sizes will affect the accuracy of the measurement units and should not be scaled against.	BK Bruton Knowles			

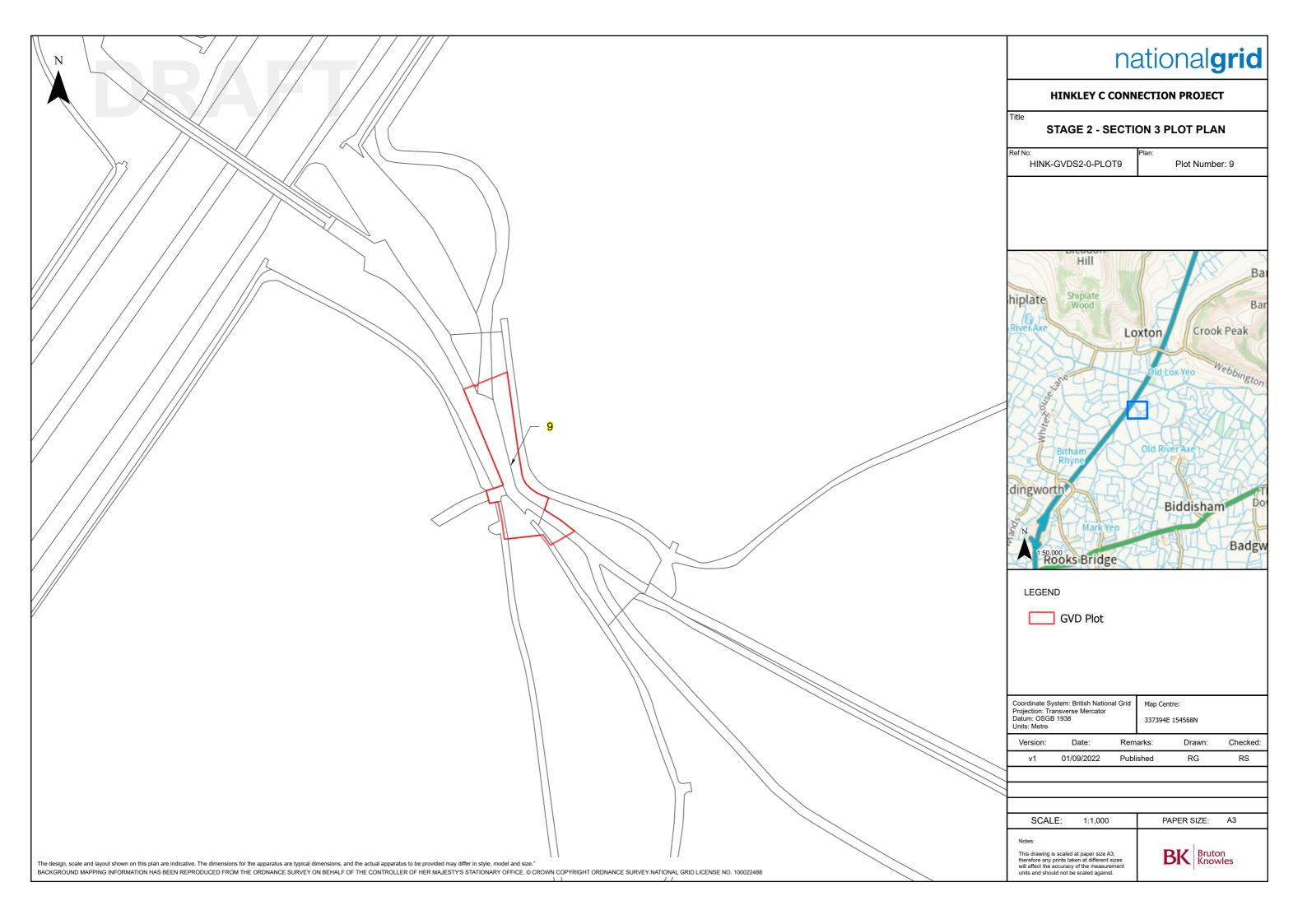


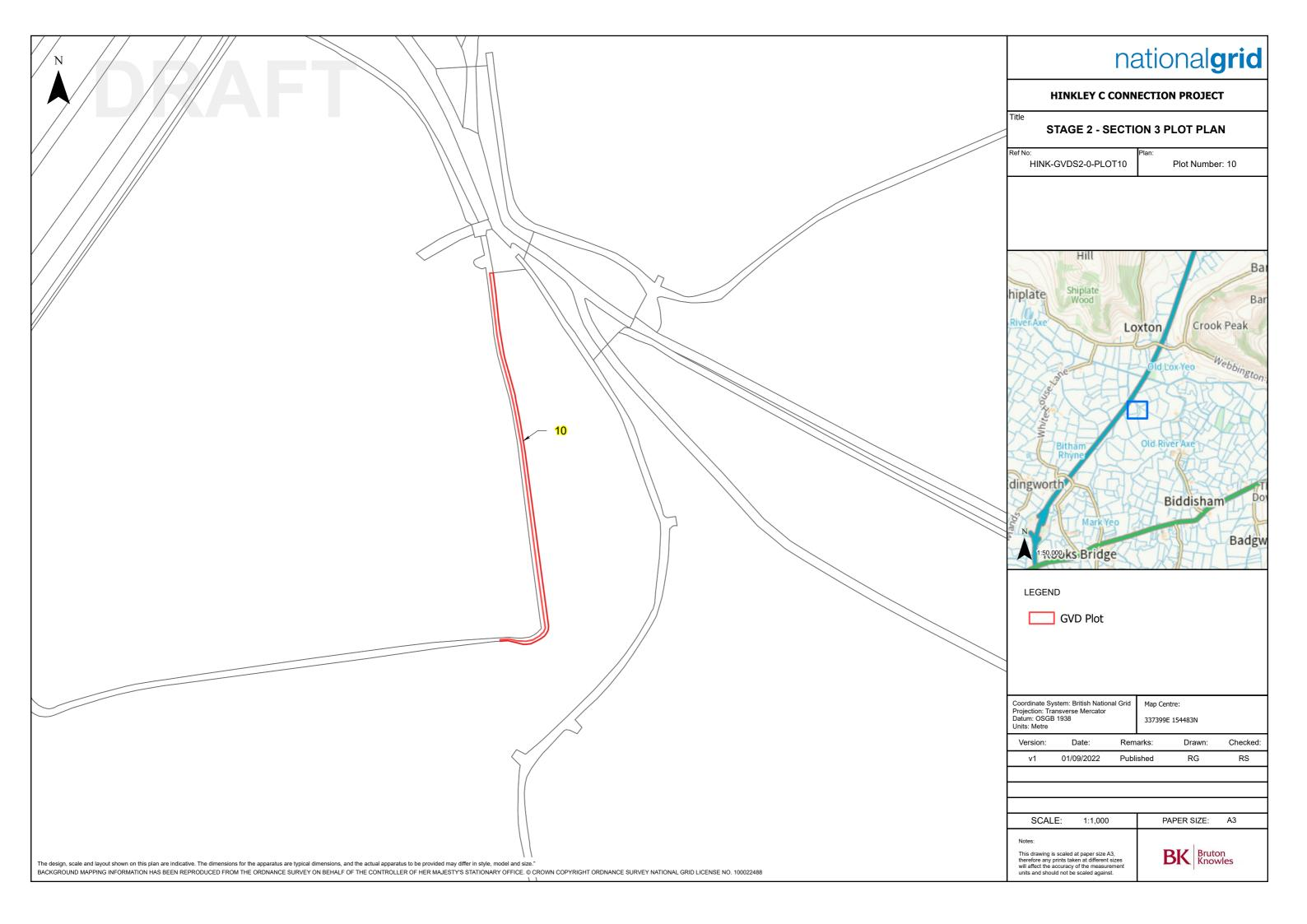


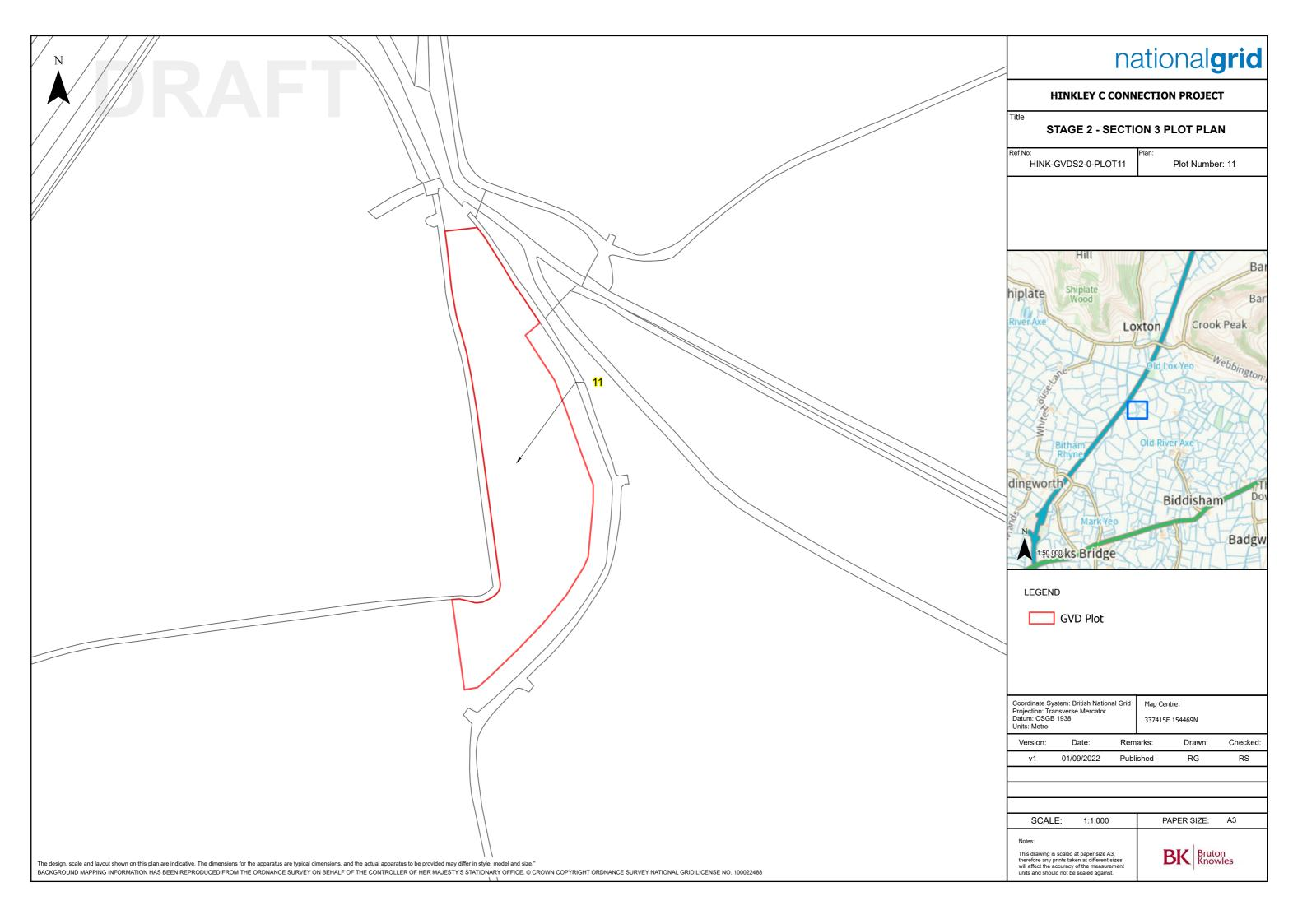


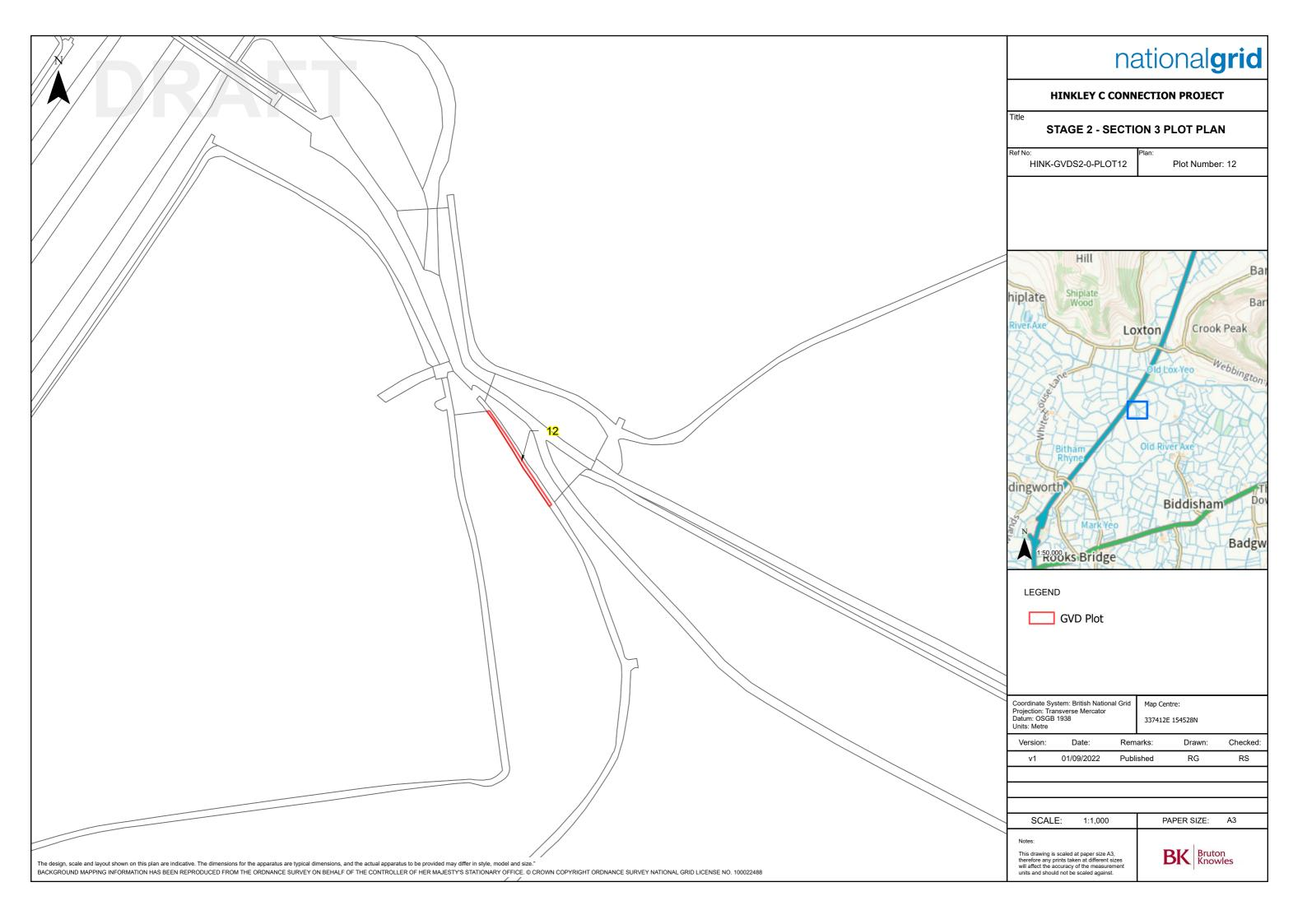
national grid			
HINKLEY C CONNECTION PROJECT			
Title STAGE 2 - SECTIO	Title STAGE 2 - SECTION 3 PLOT PLAN		
Ref № HINK-GVDS2-0-PLOT7	Plan: Plot Number: 7		
Bleadon Hill Shiplate Nood Loxton Crook Peak Old Lox Yeo Webbingto, Bitham Nark Yeo US0,000 Badg			
LEGEND GVD Plot			
Coordinate System: British National Grid Projection: Transverse Mercator Datum: OSGB 1938 Units: Metre	Map Centre: 337356E 154638N		
	arks: Drawn: Checked:		
v1 01/09/2022 Publi	shed RG RS		
SCALE: 1:1,000	PAPER SIZE: A3		
Notes: This drawing is scaled at paper size A3, therefore any prints taken at different sizes will affect the accuracy of the measurement units and should not be scaled against.	BK Bruton Knowles		

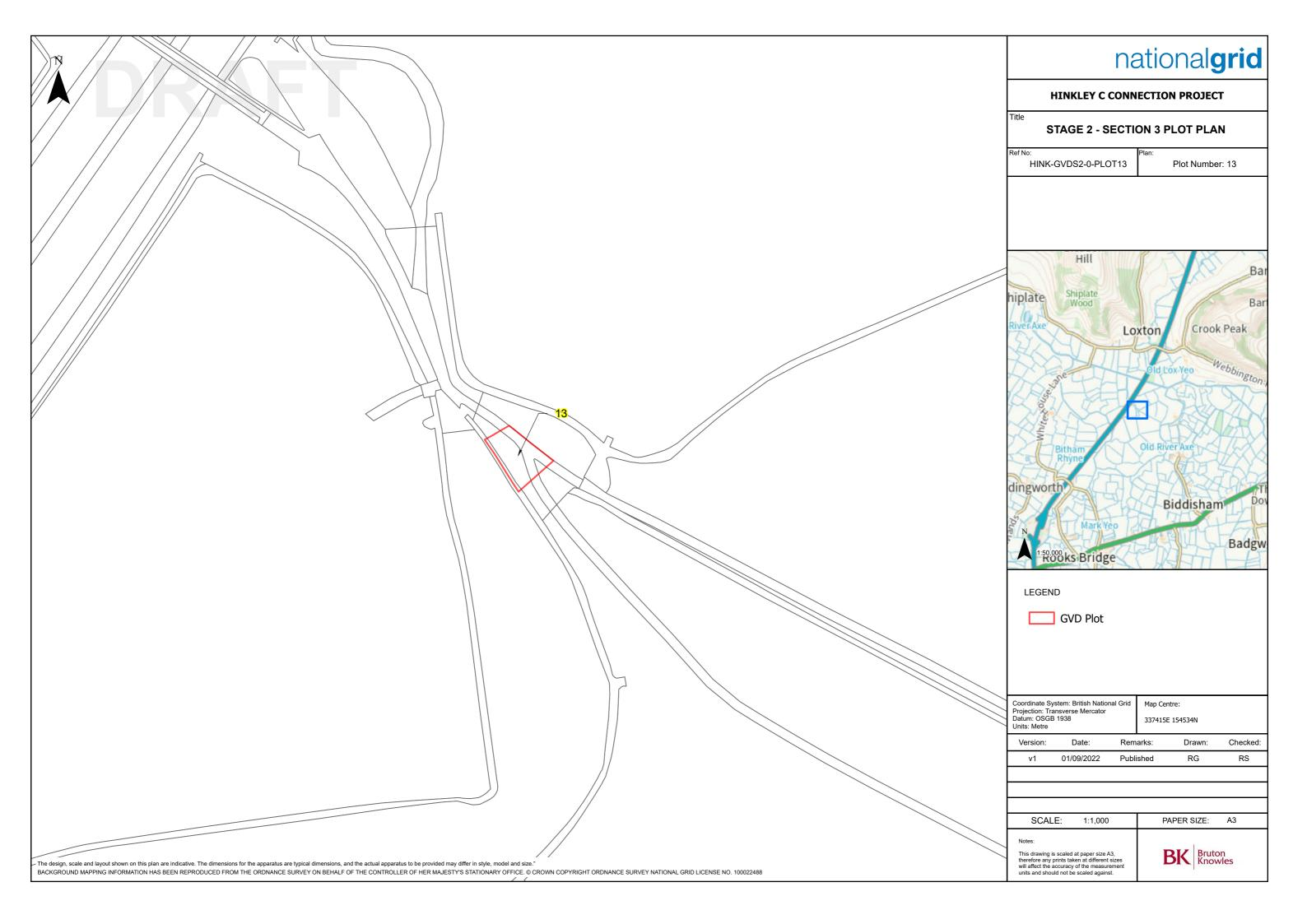


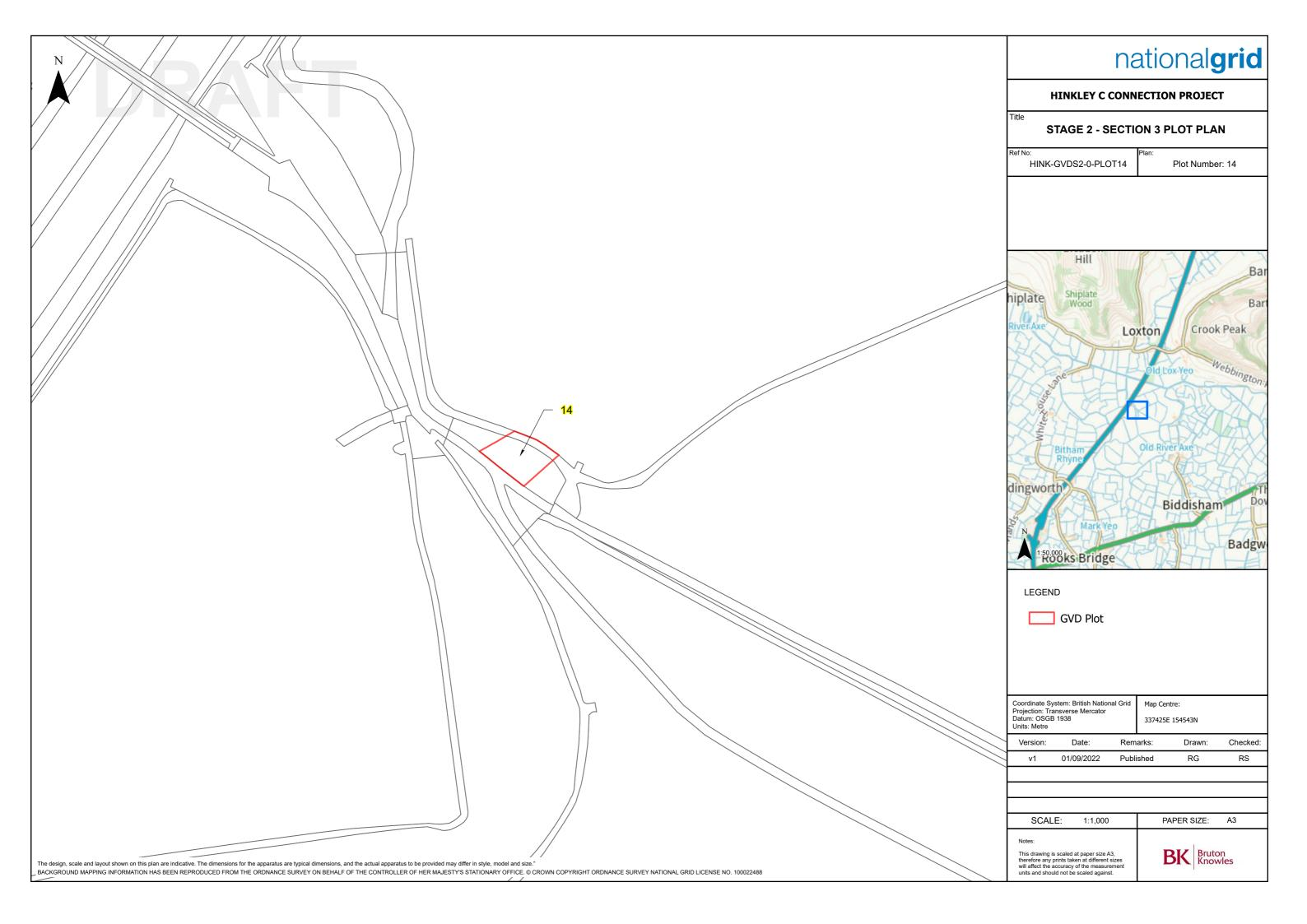


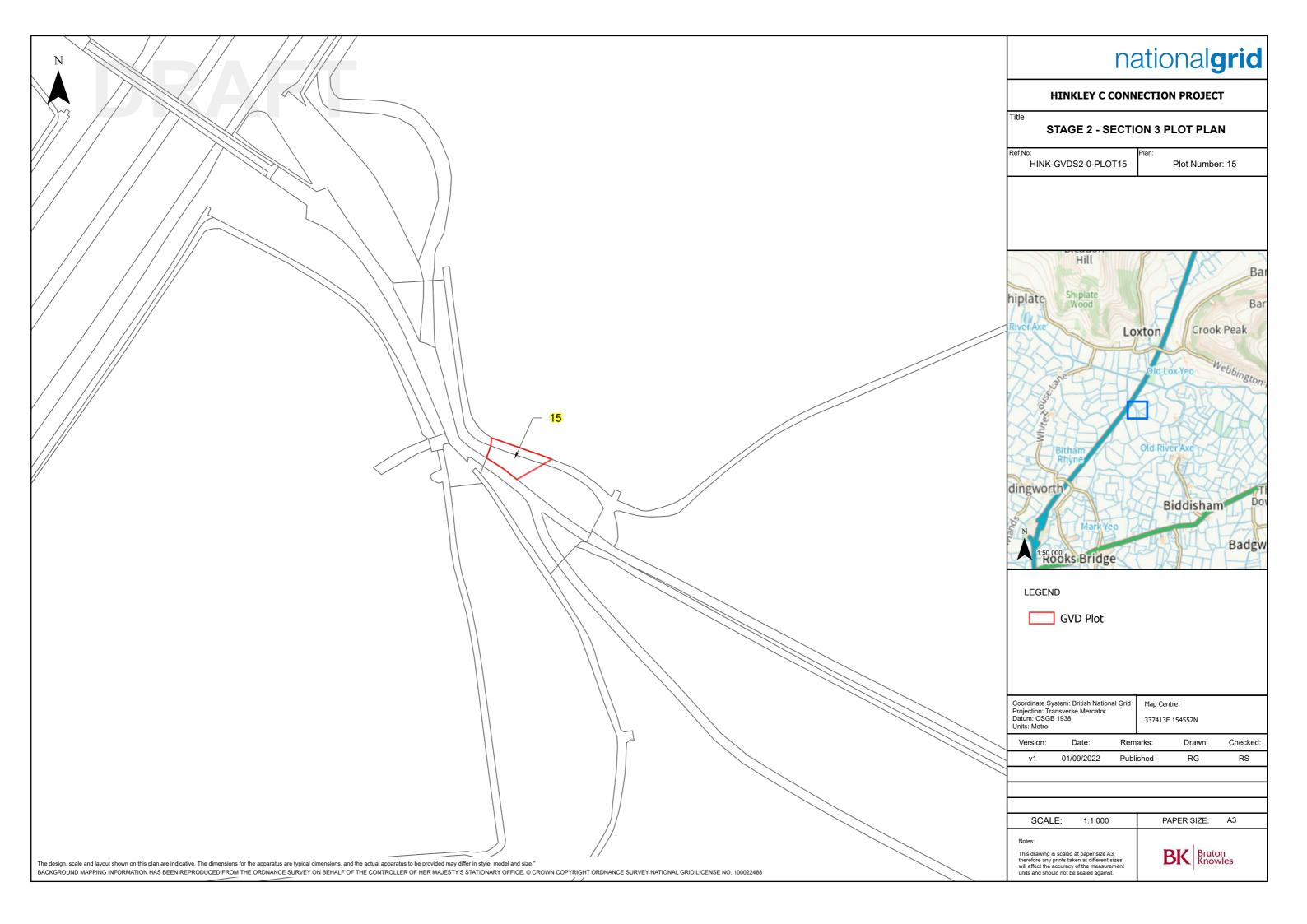


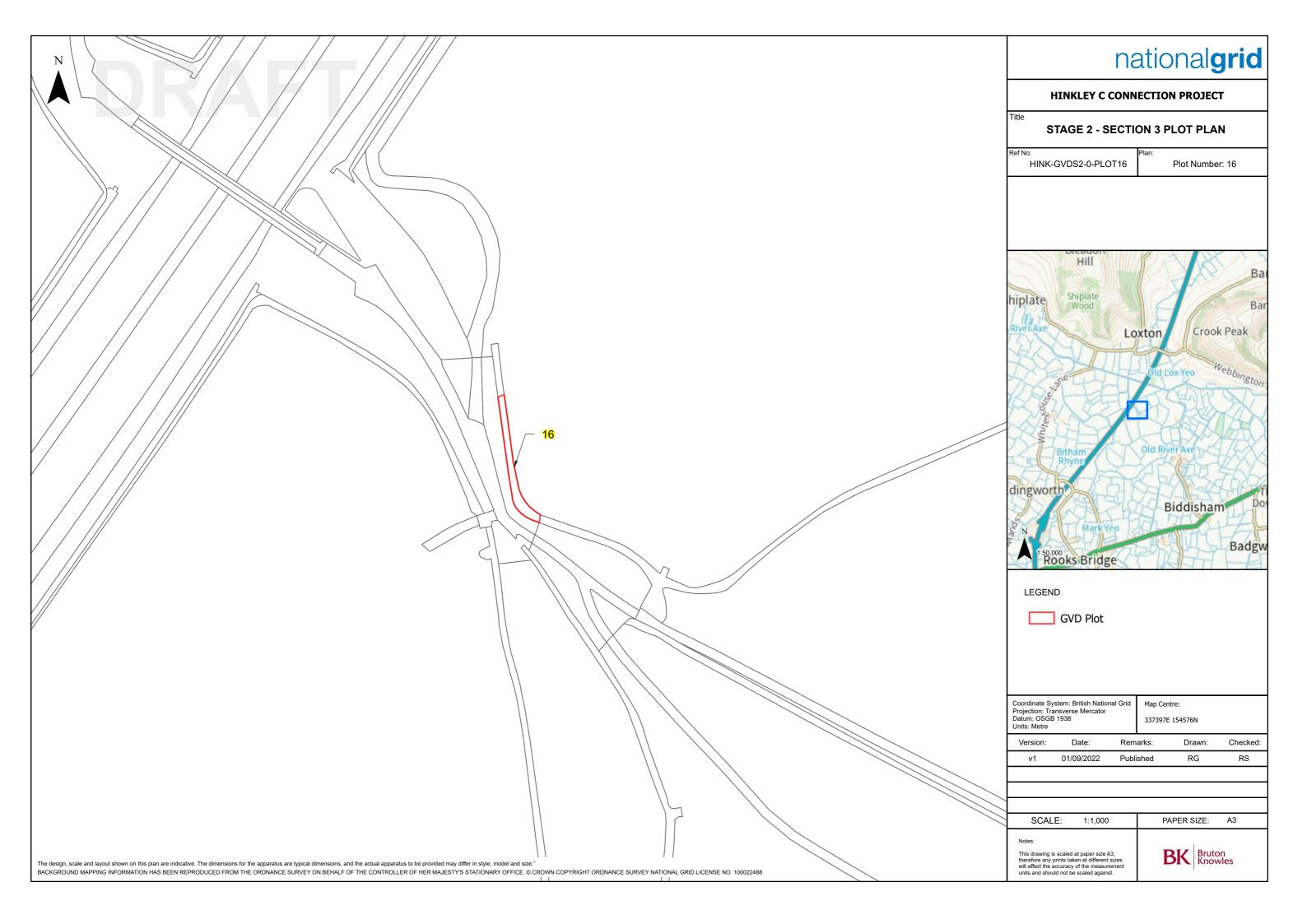


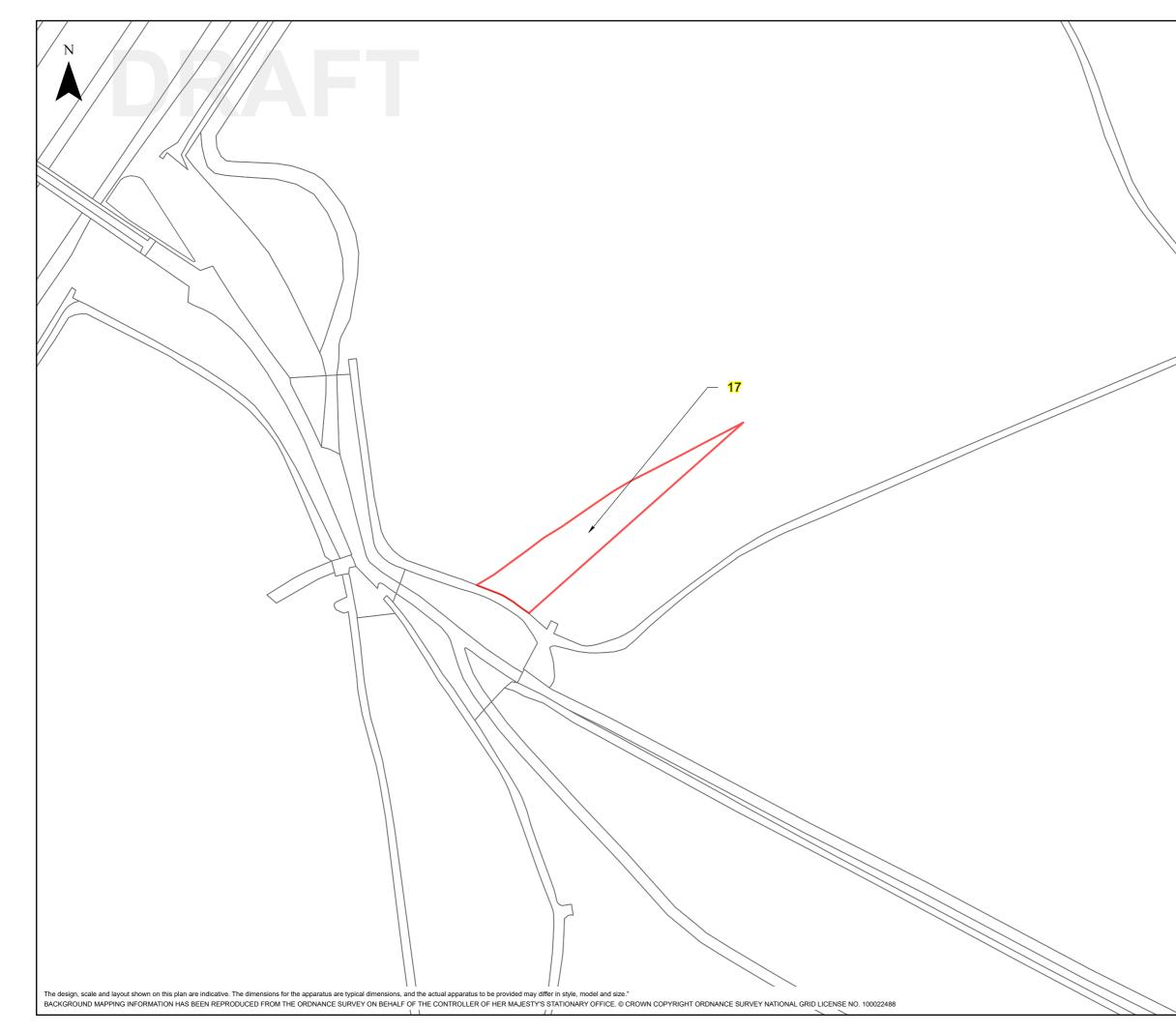


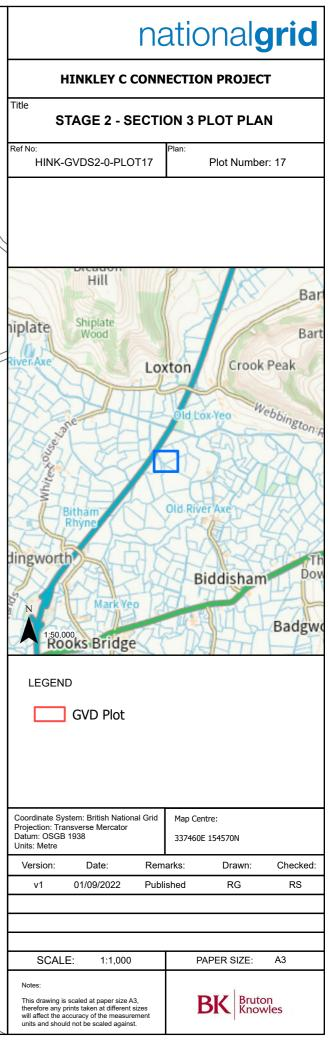


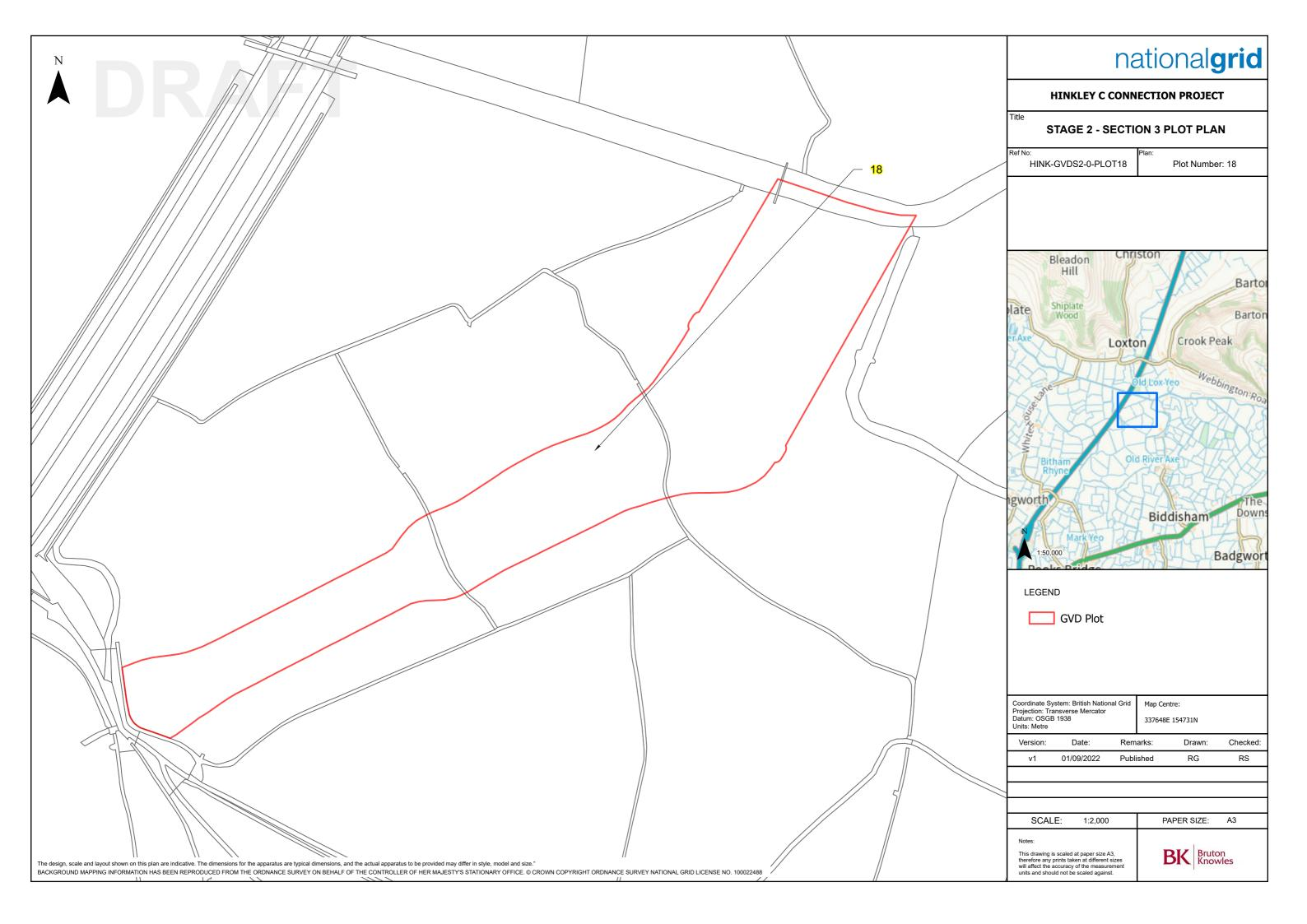


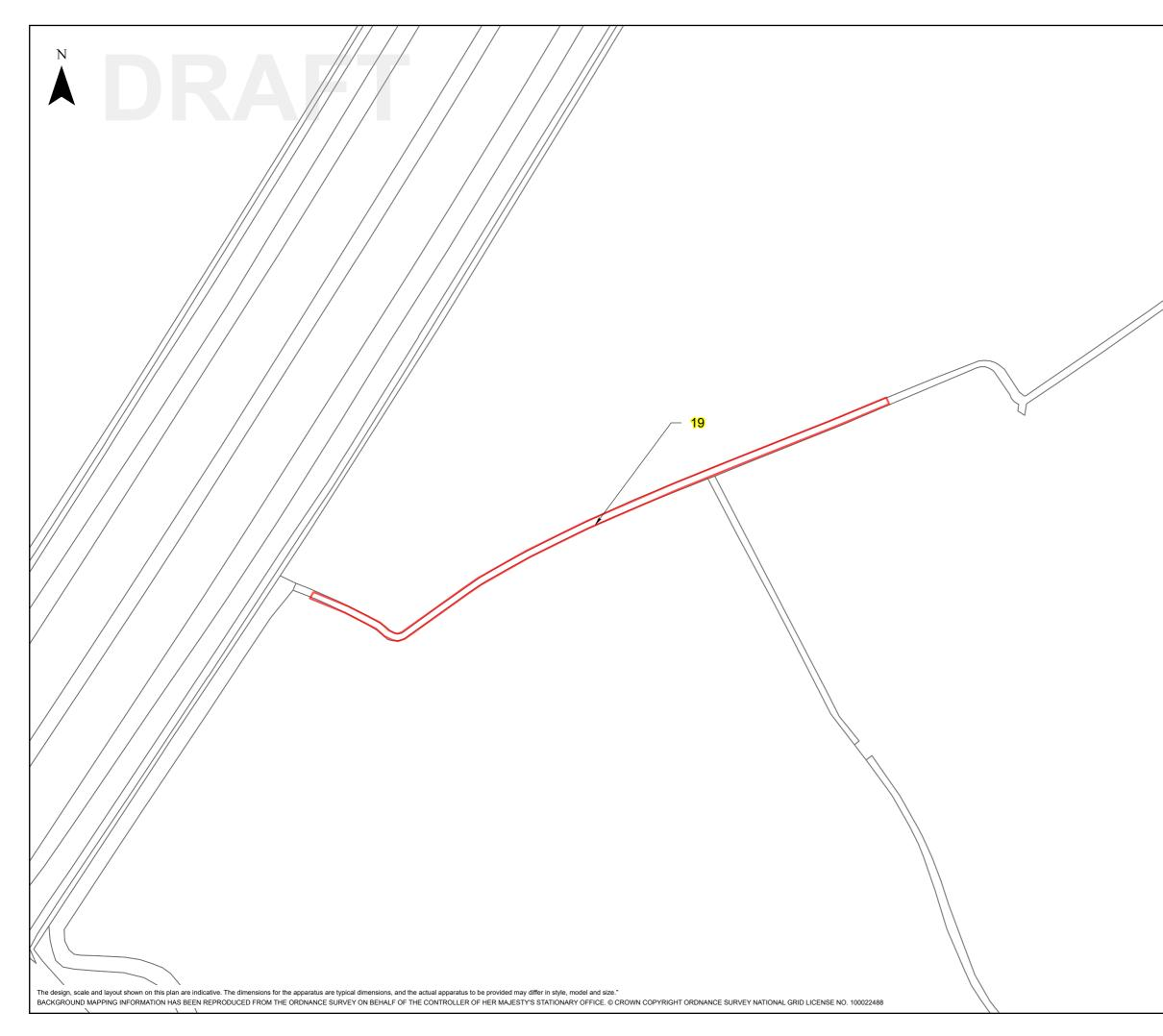


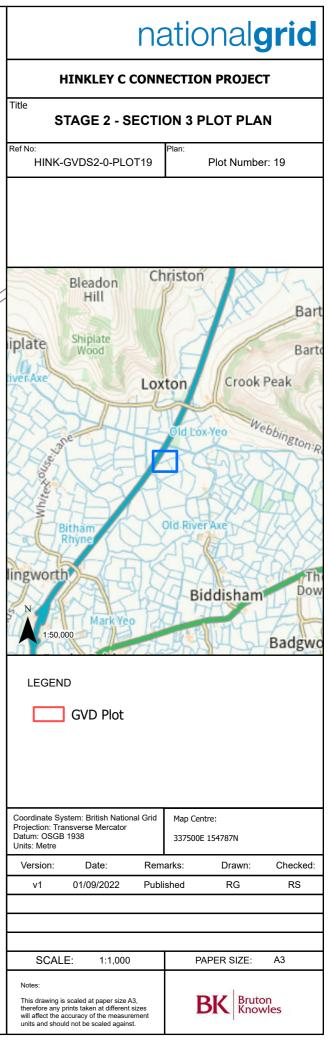


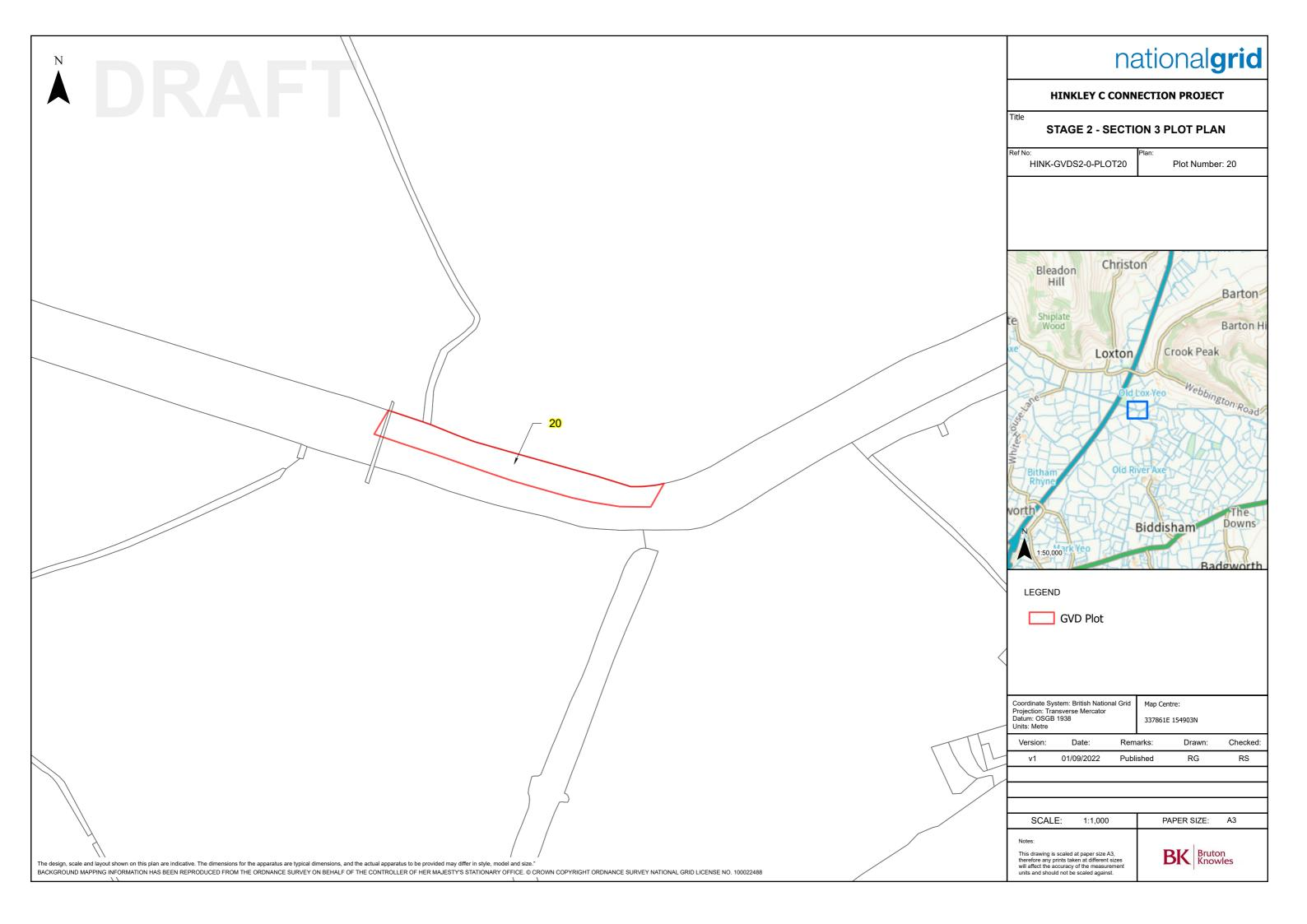


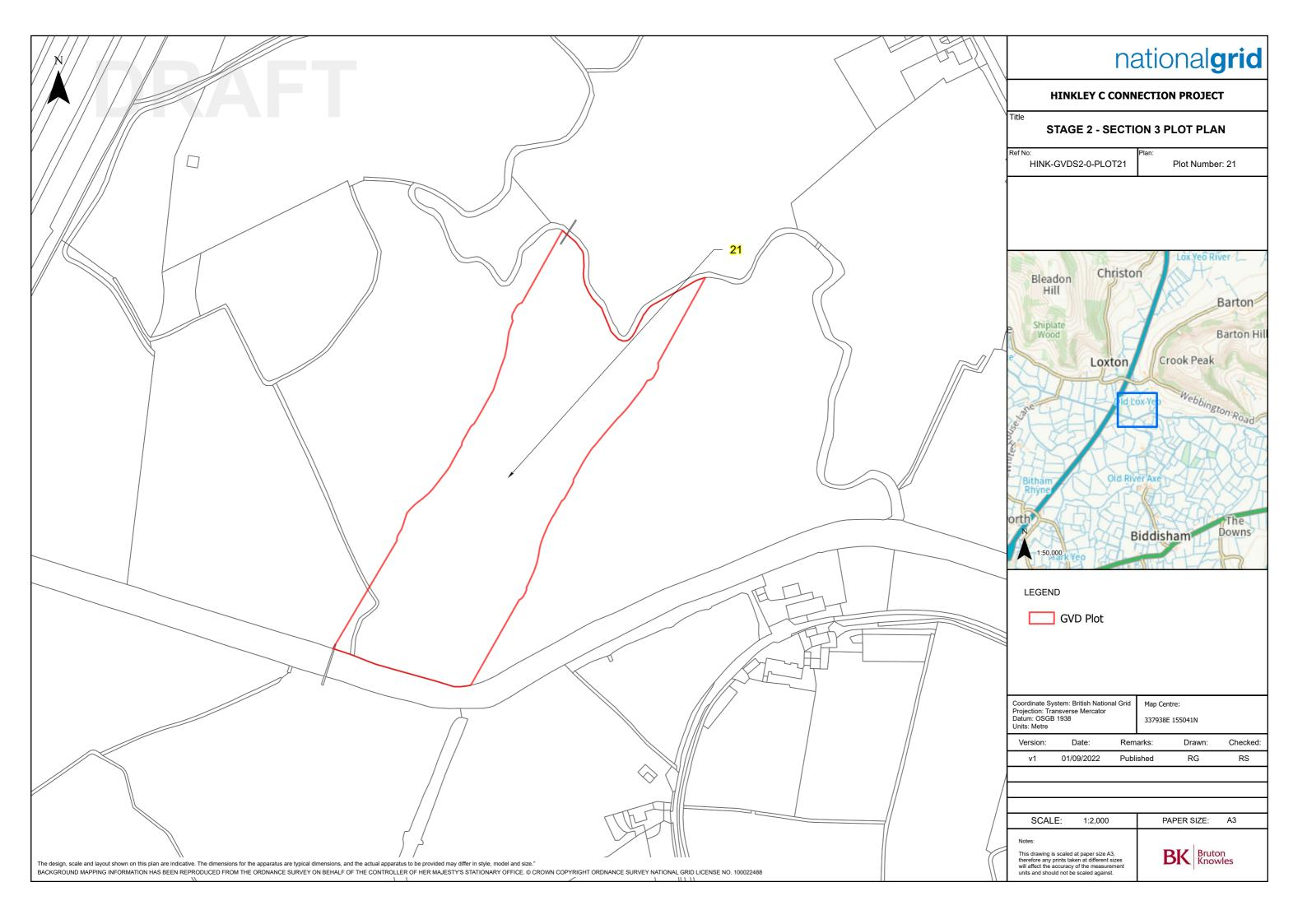


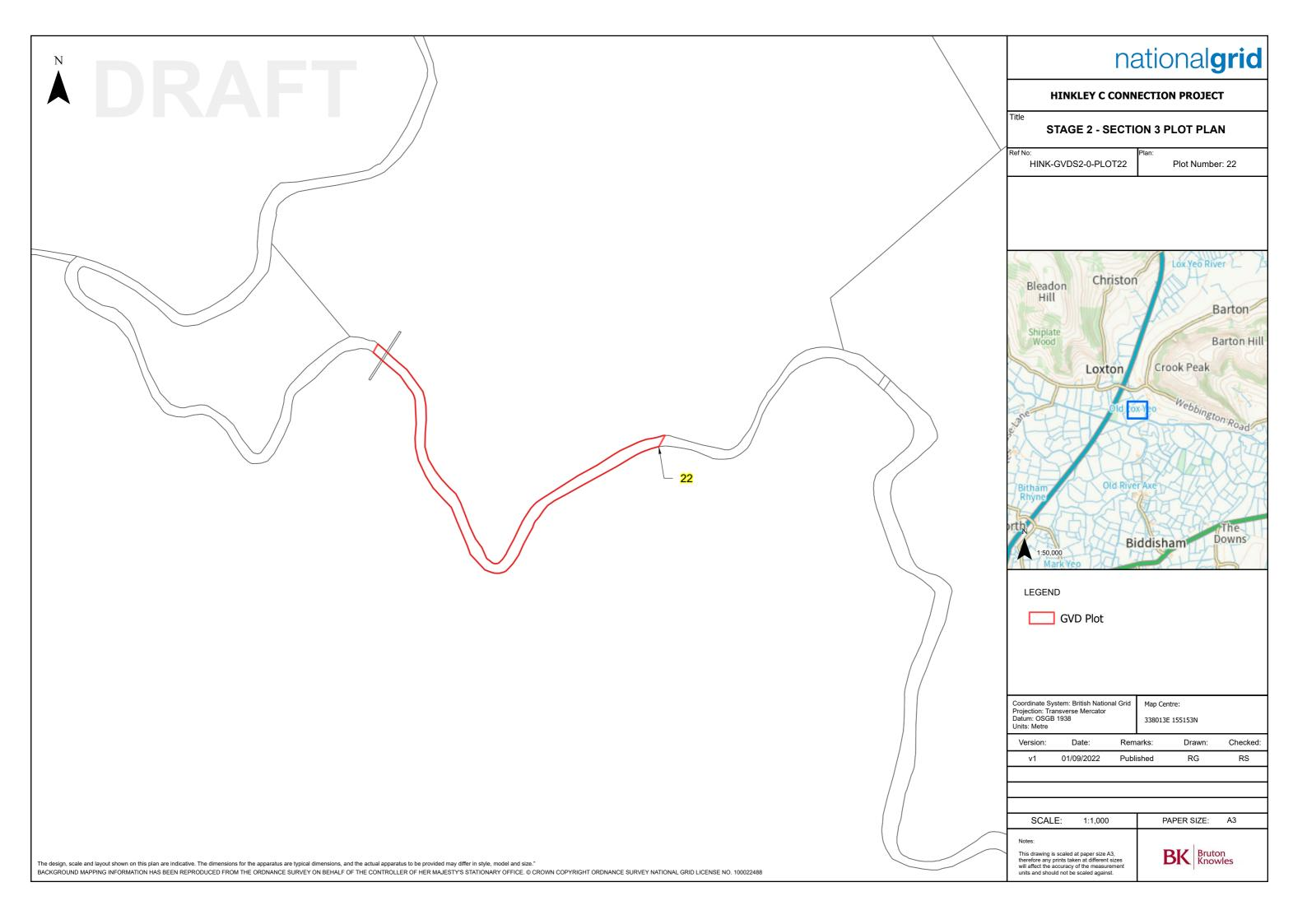


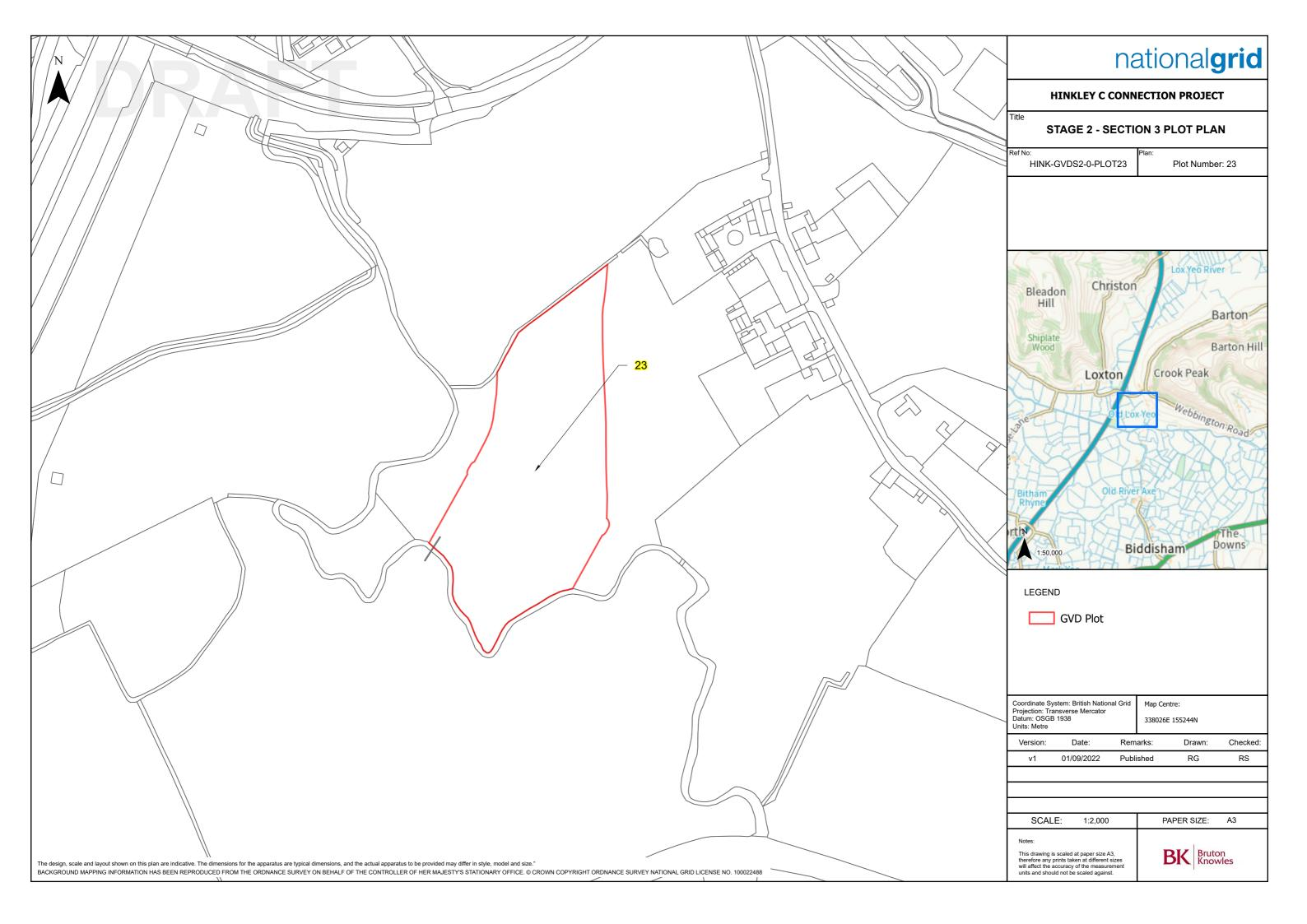


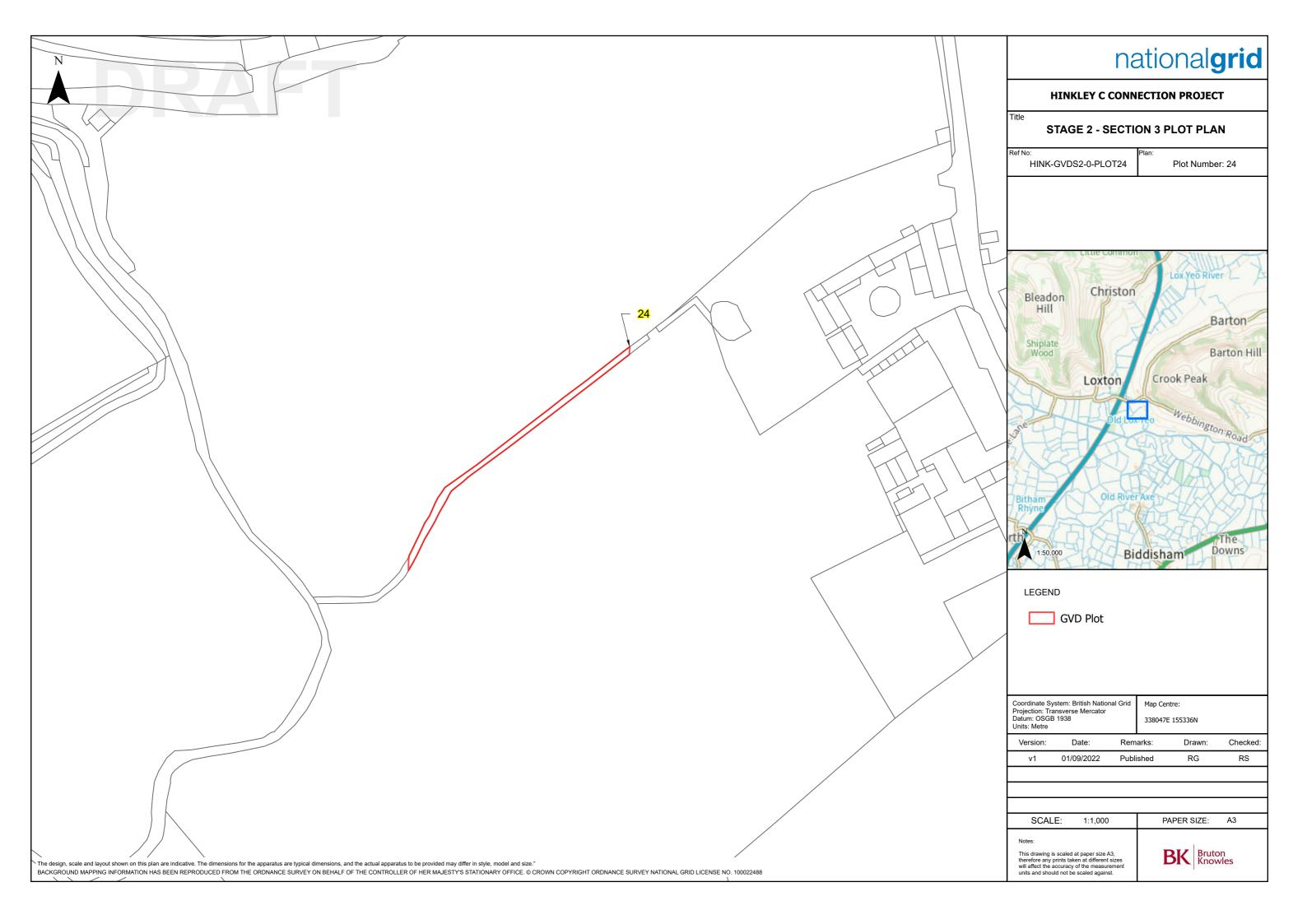


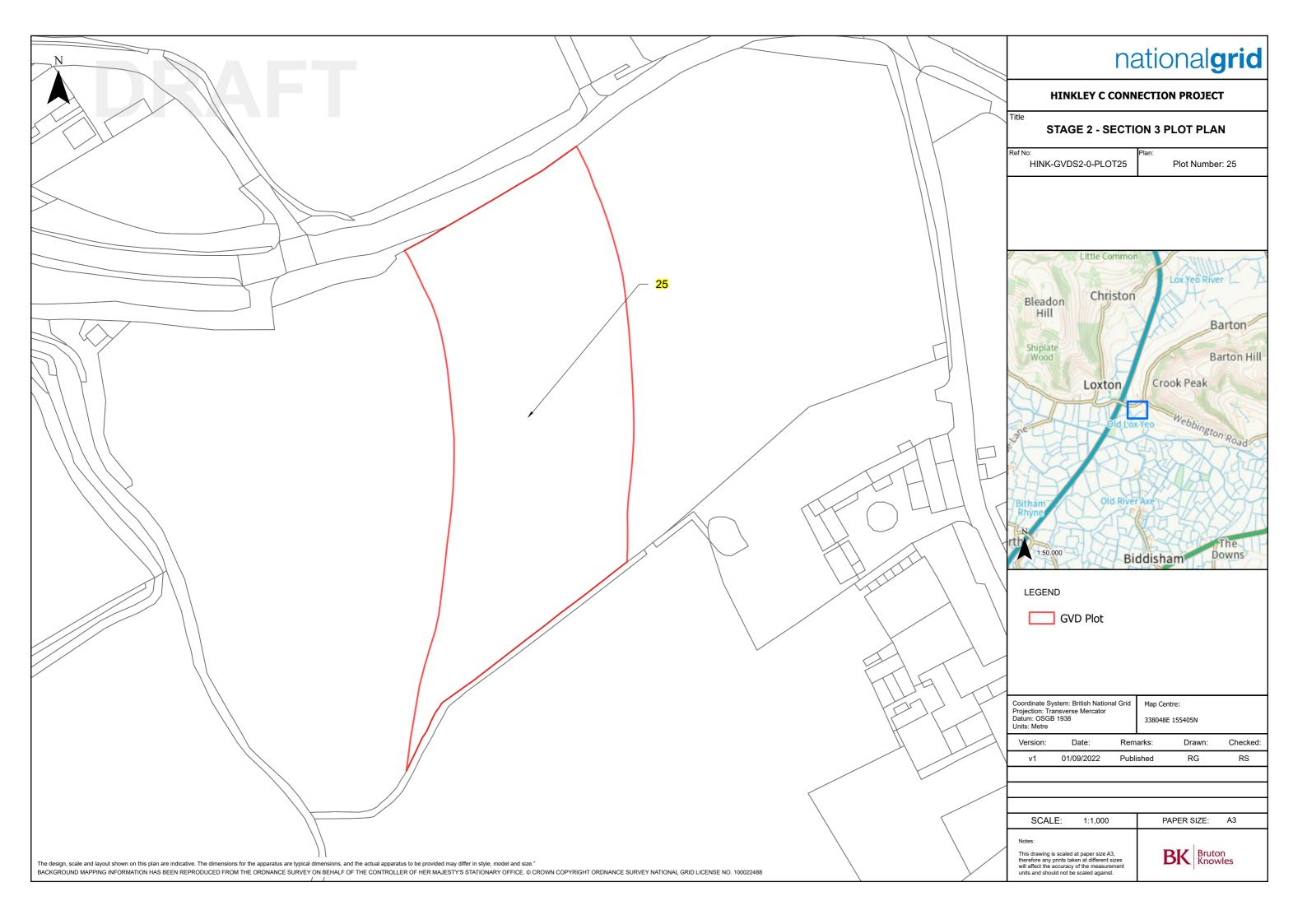


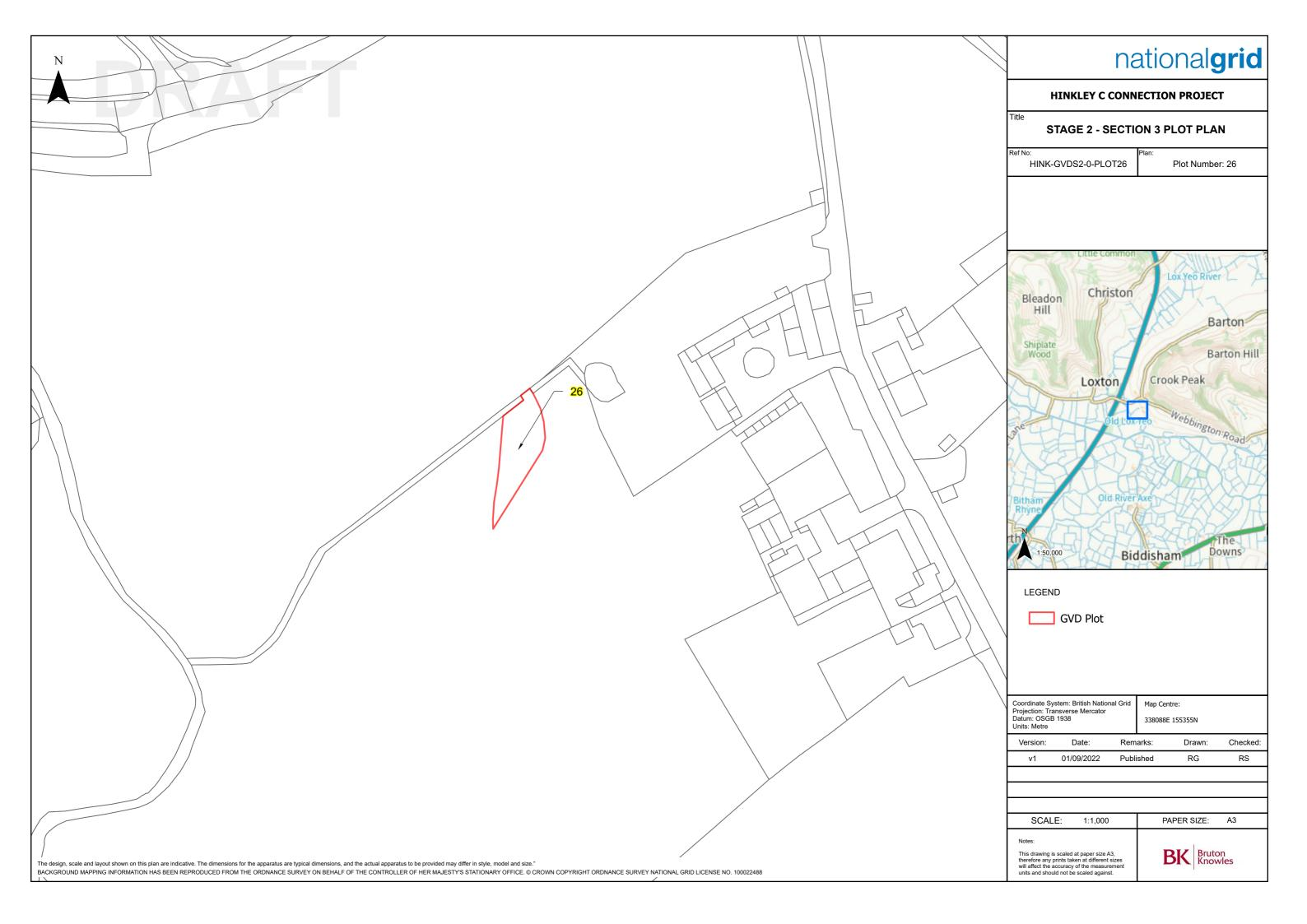


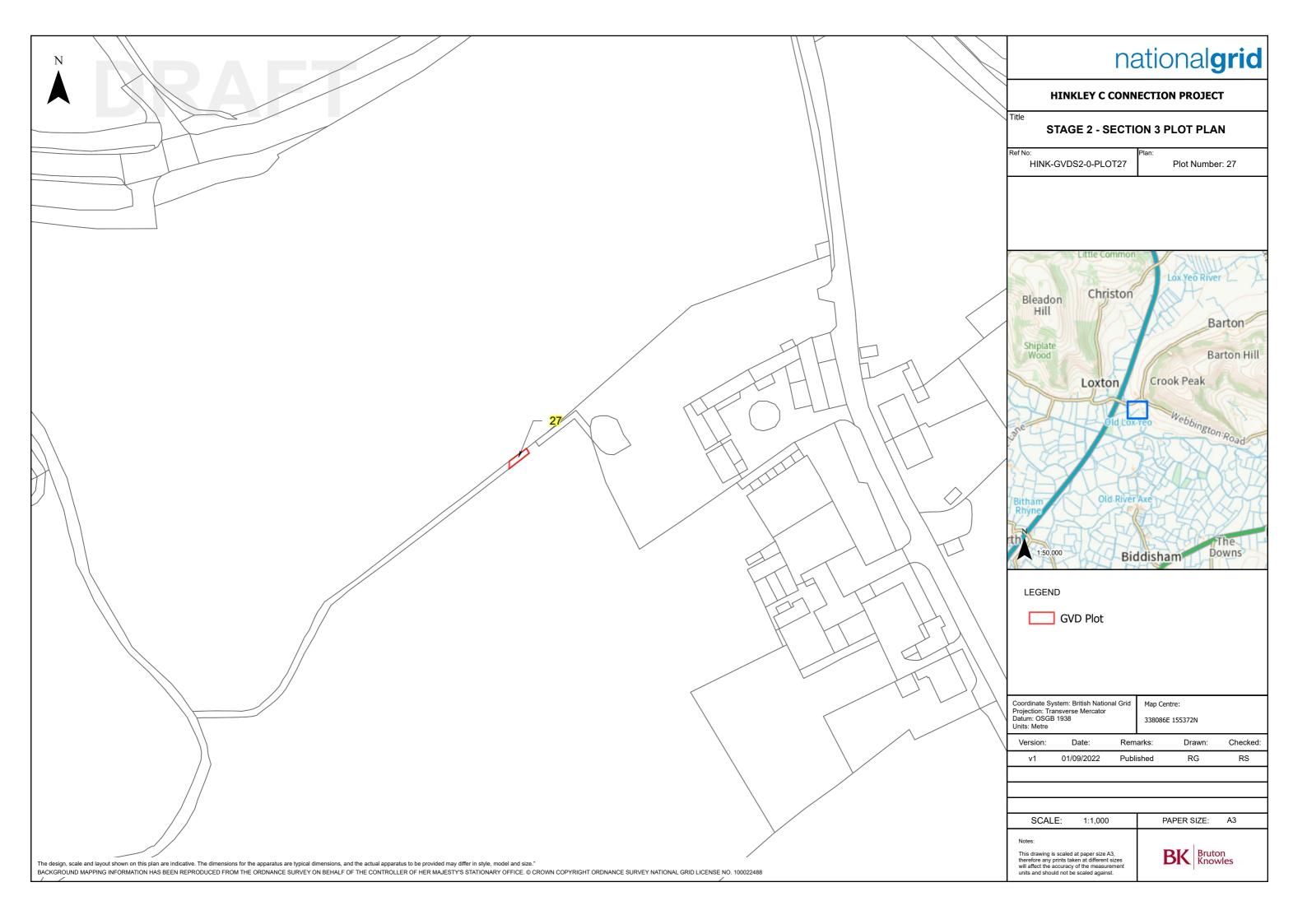


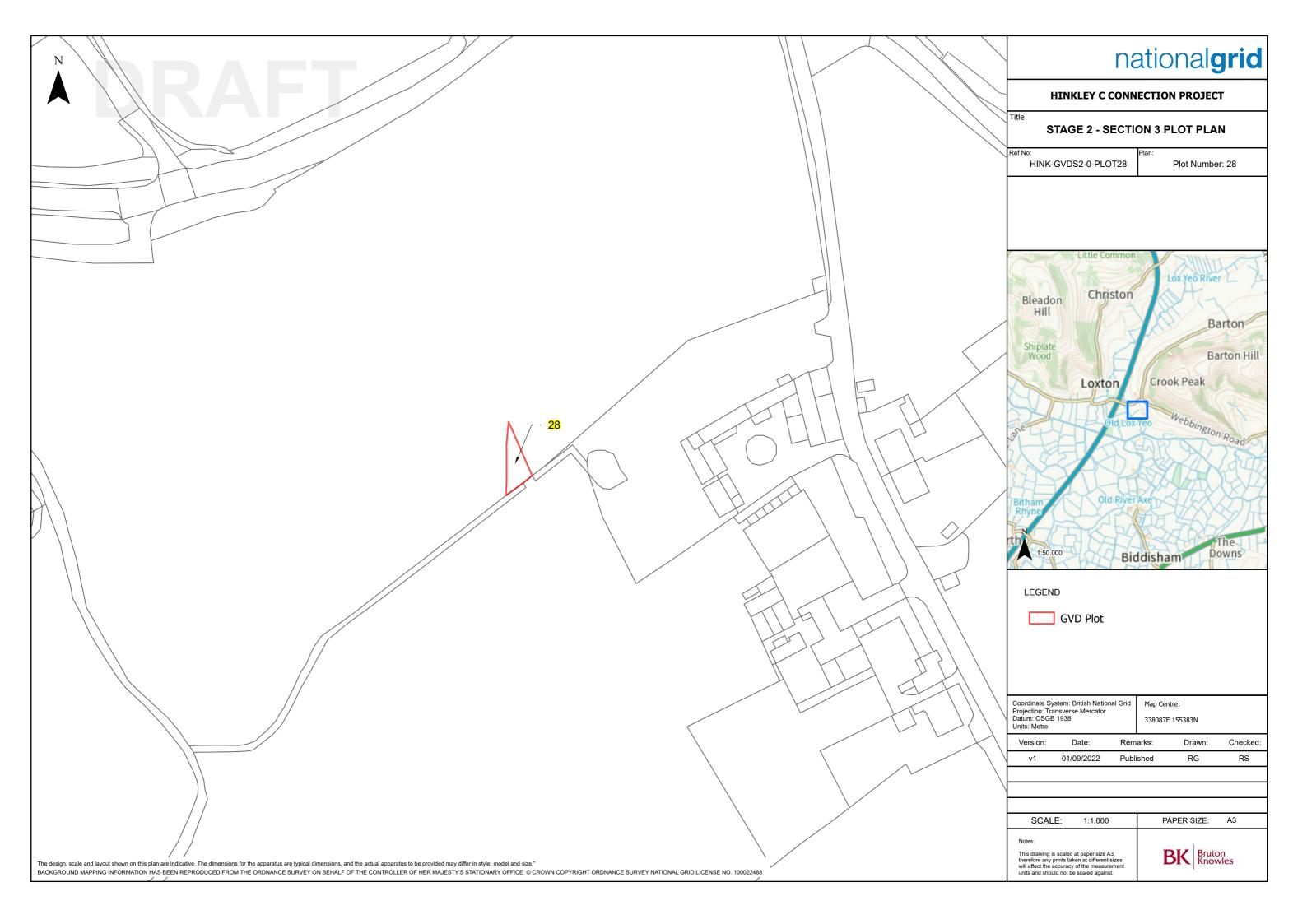


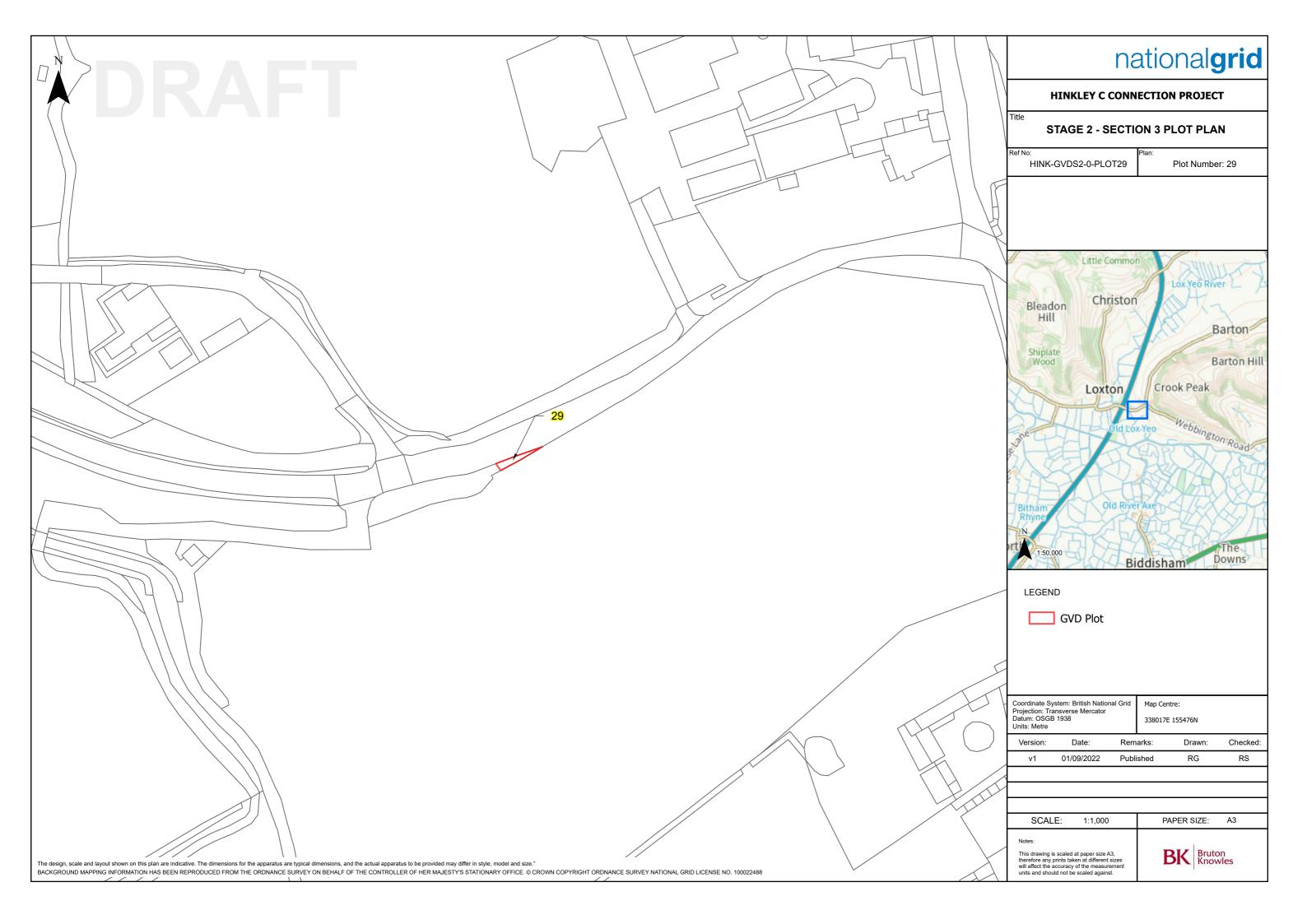


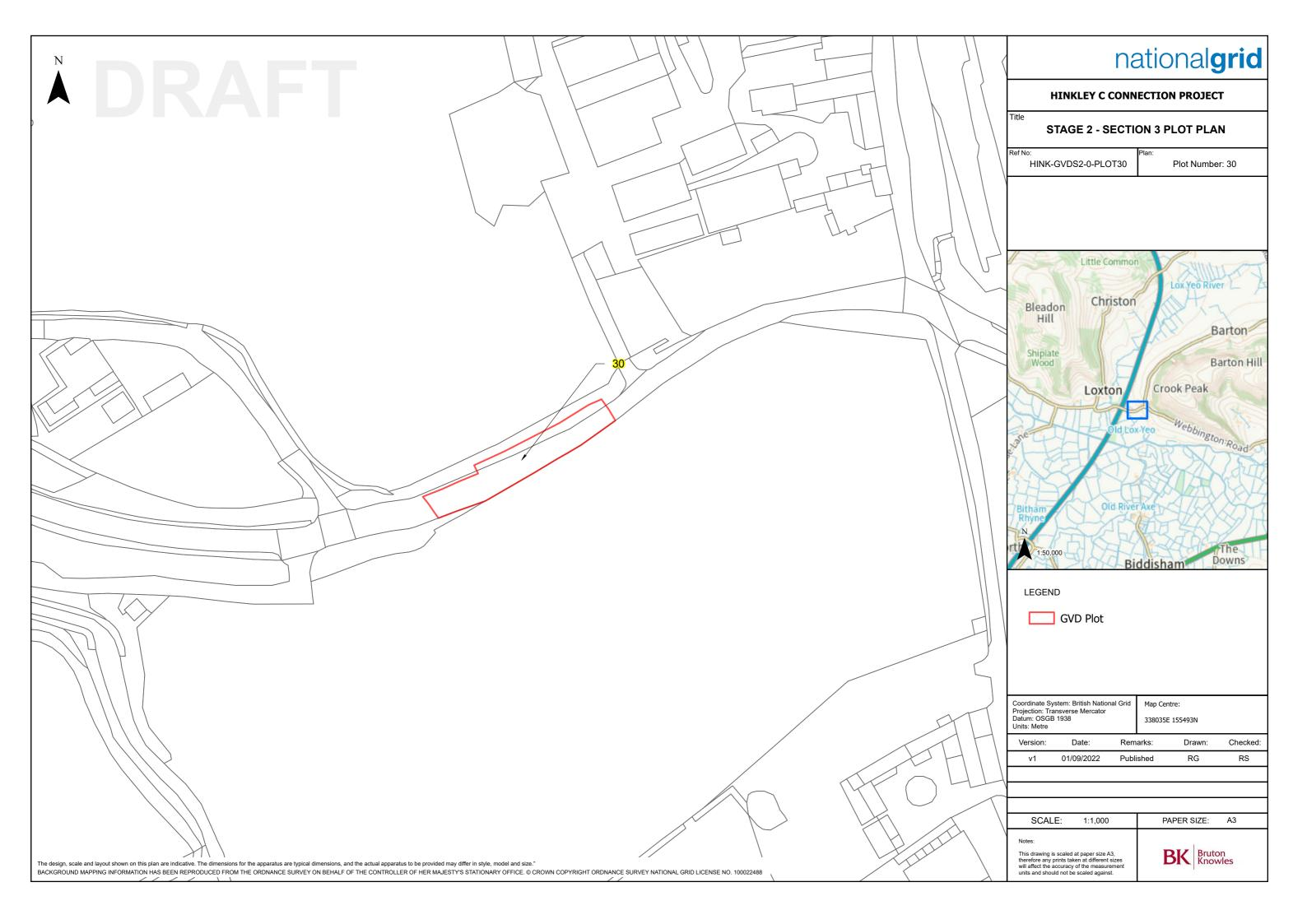


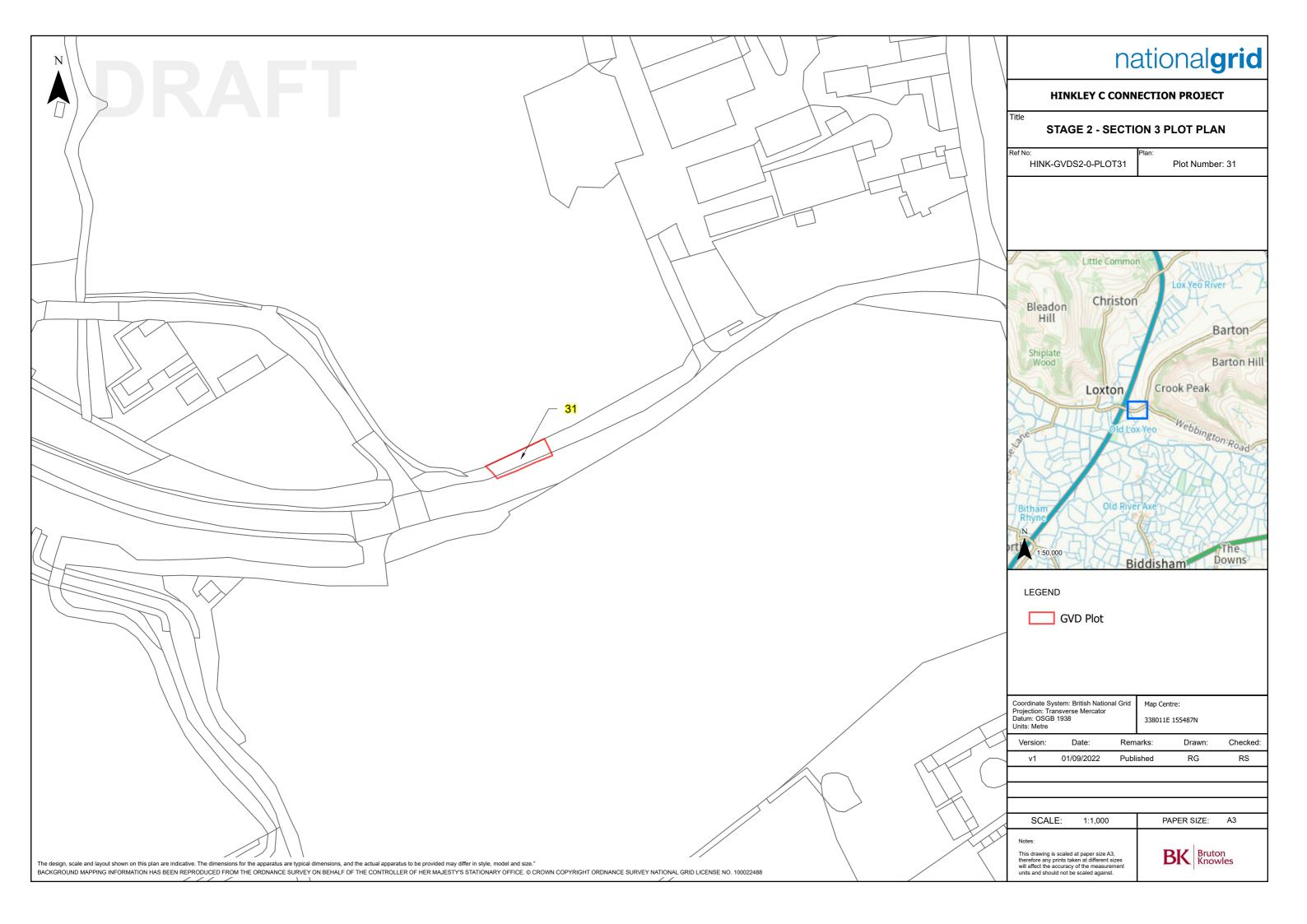


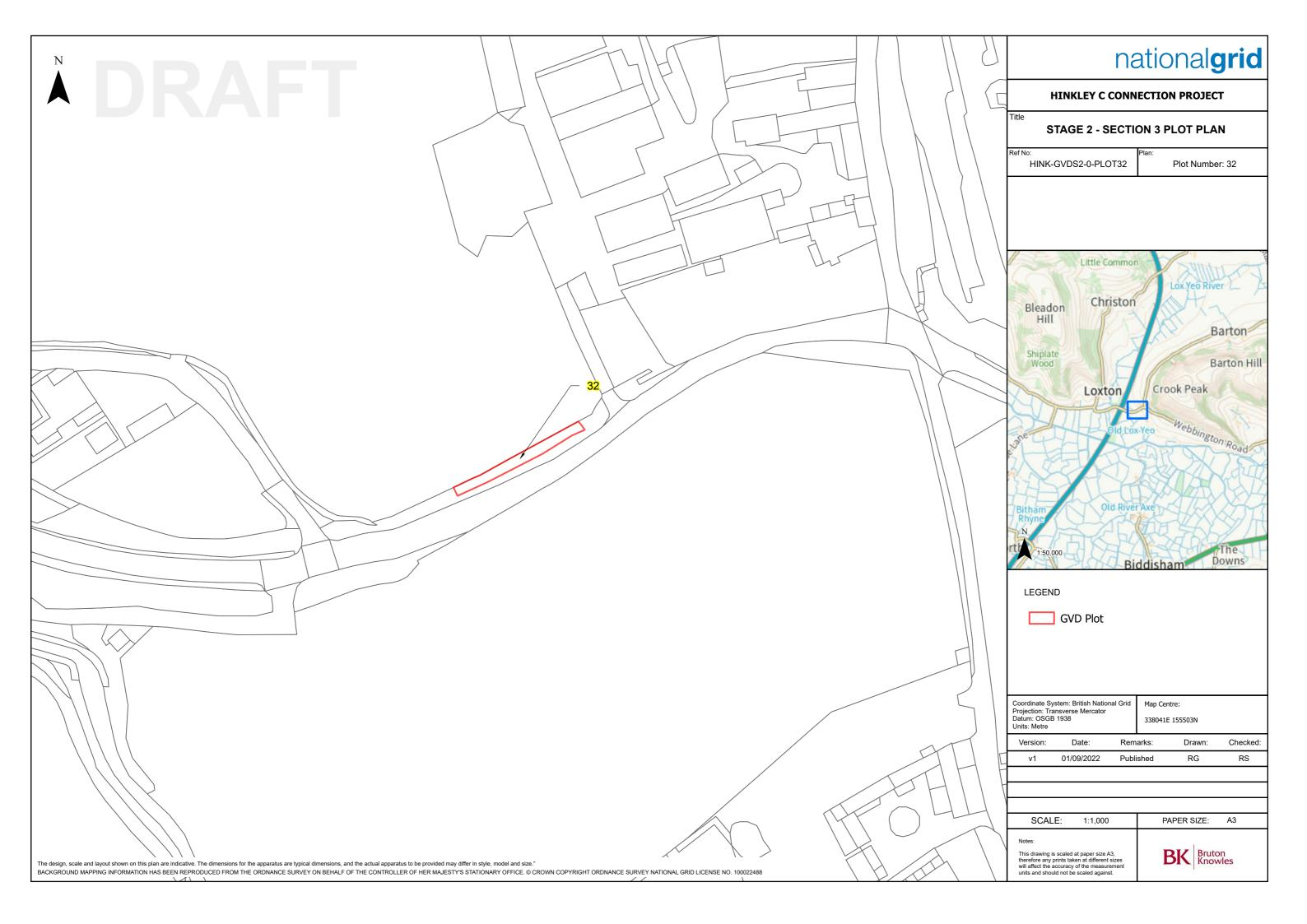


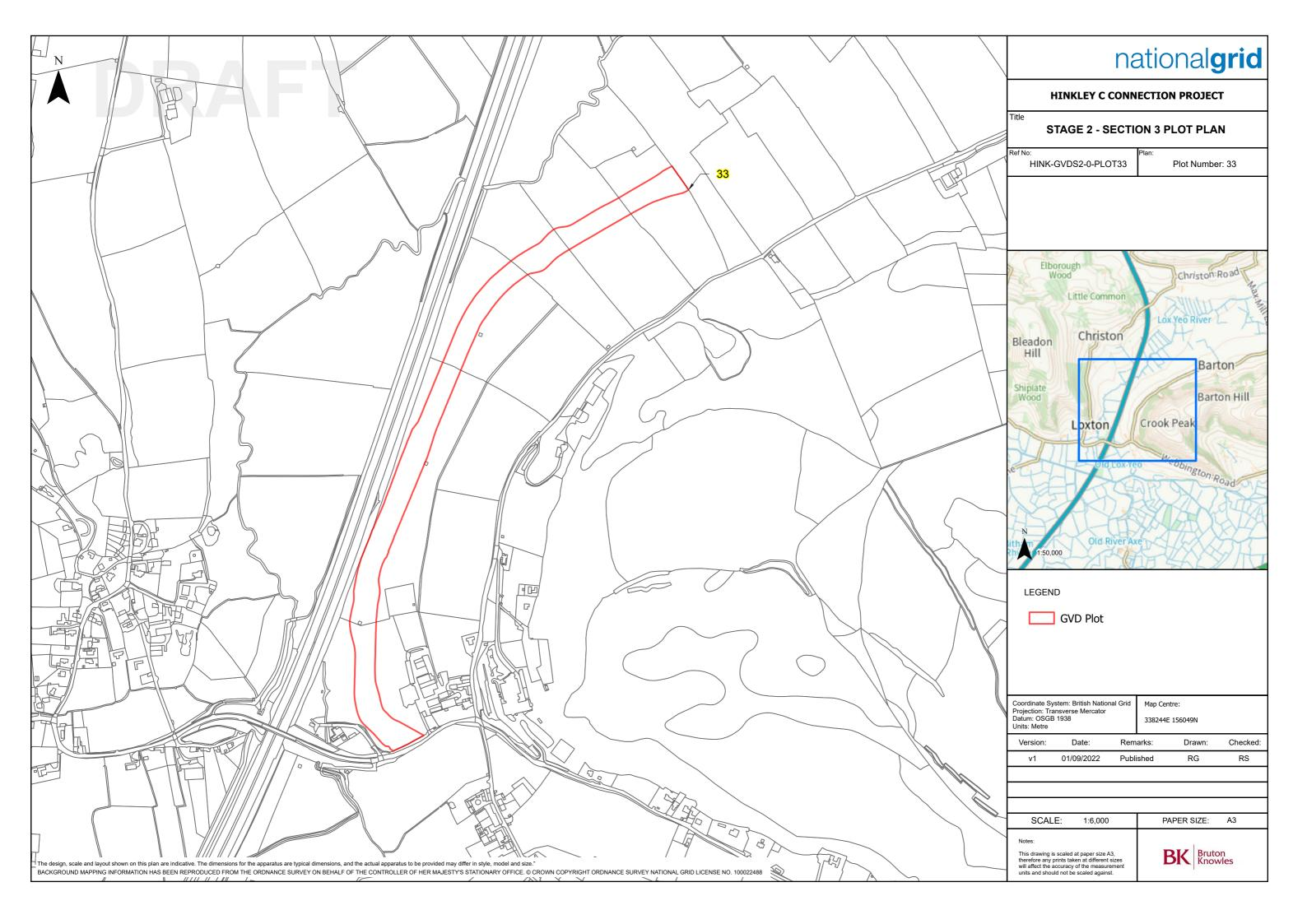


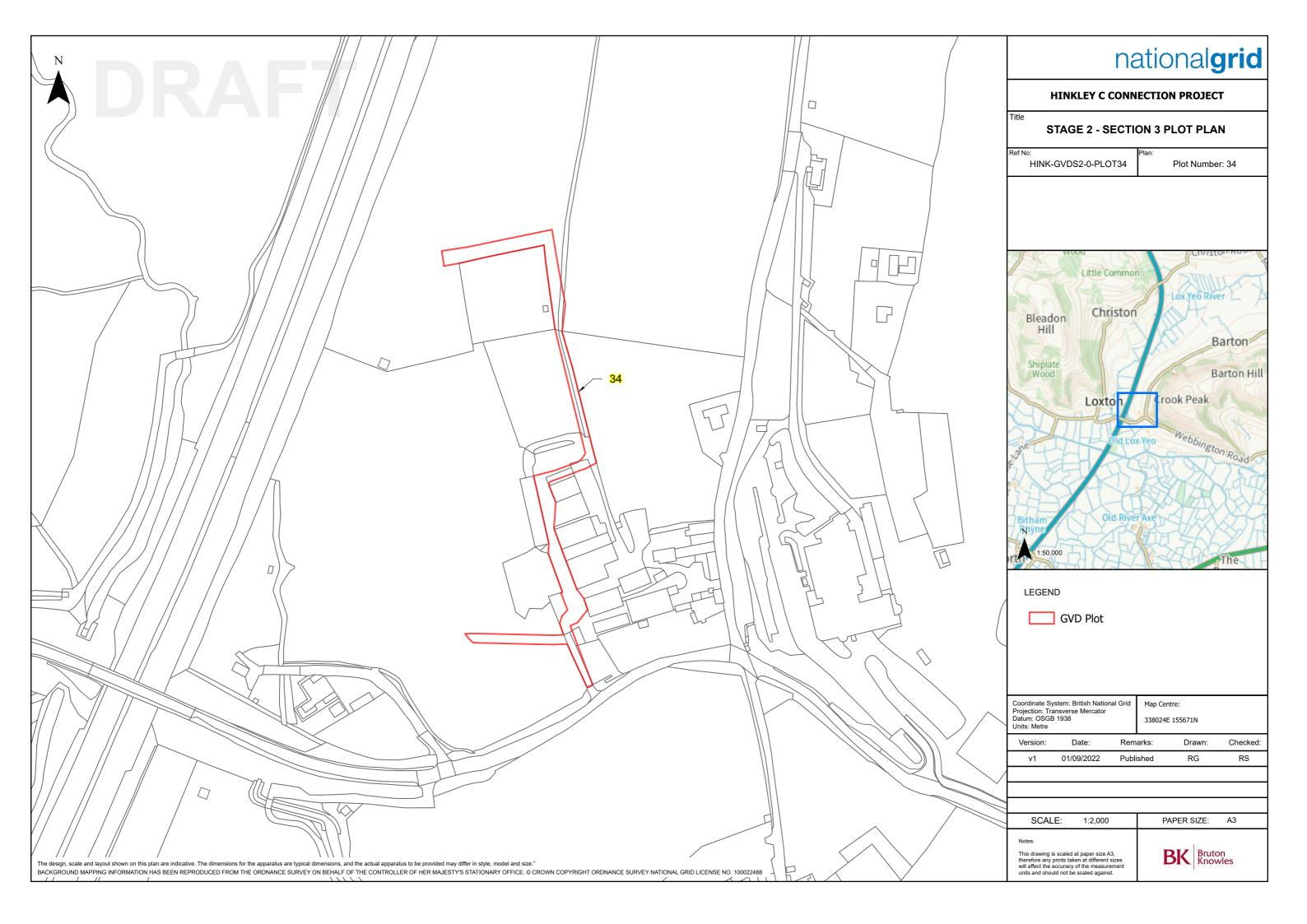


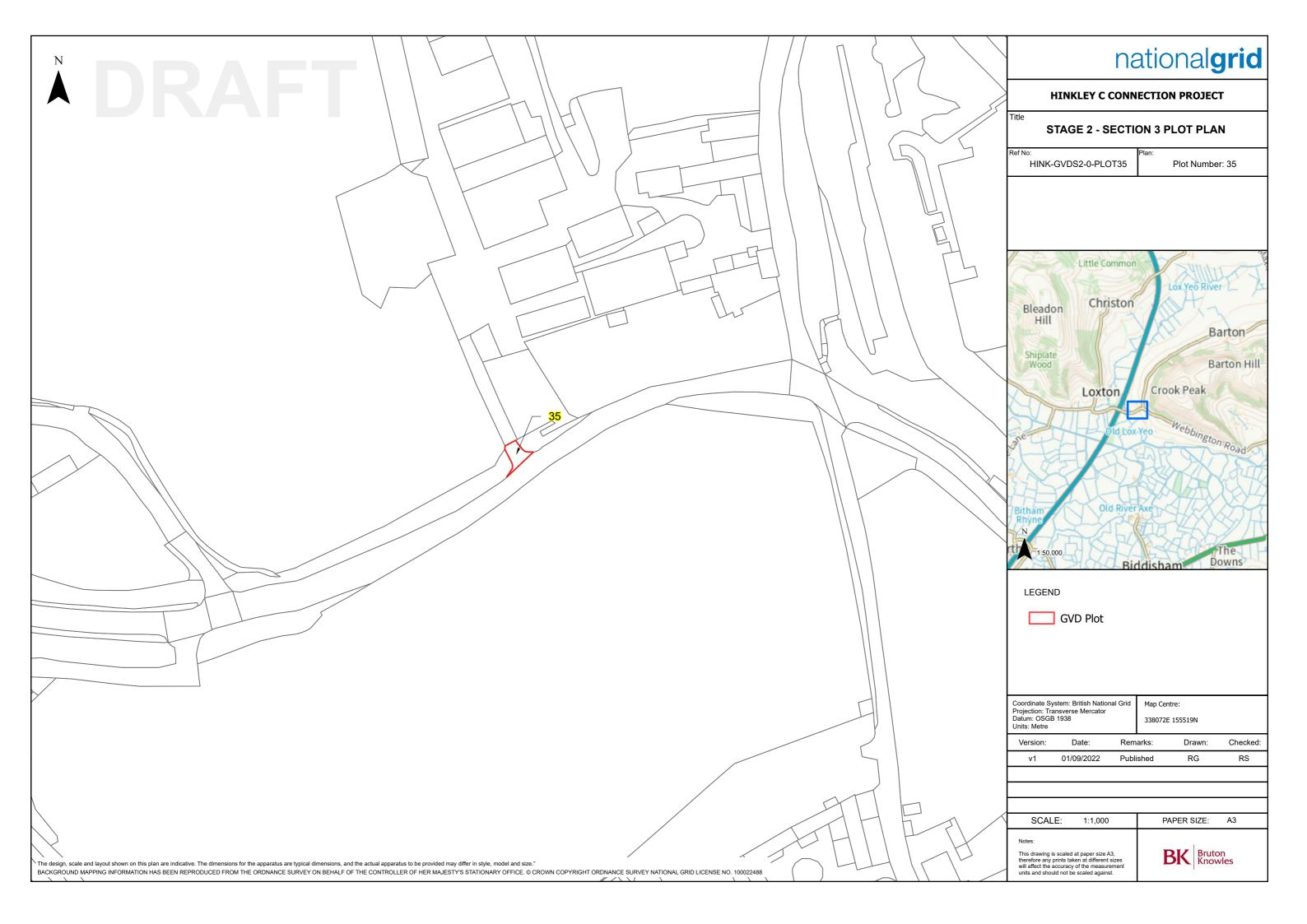


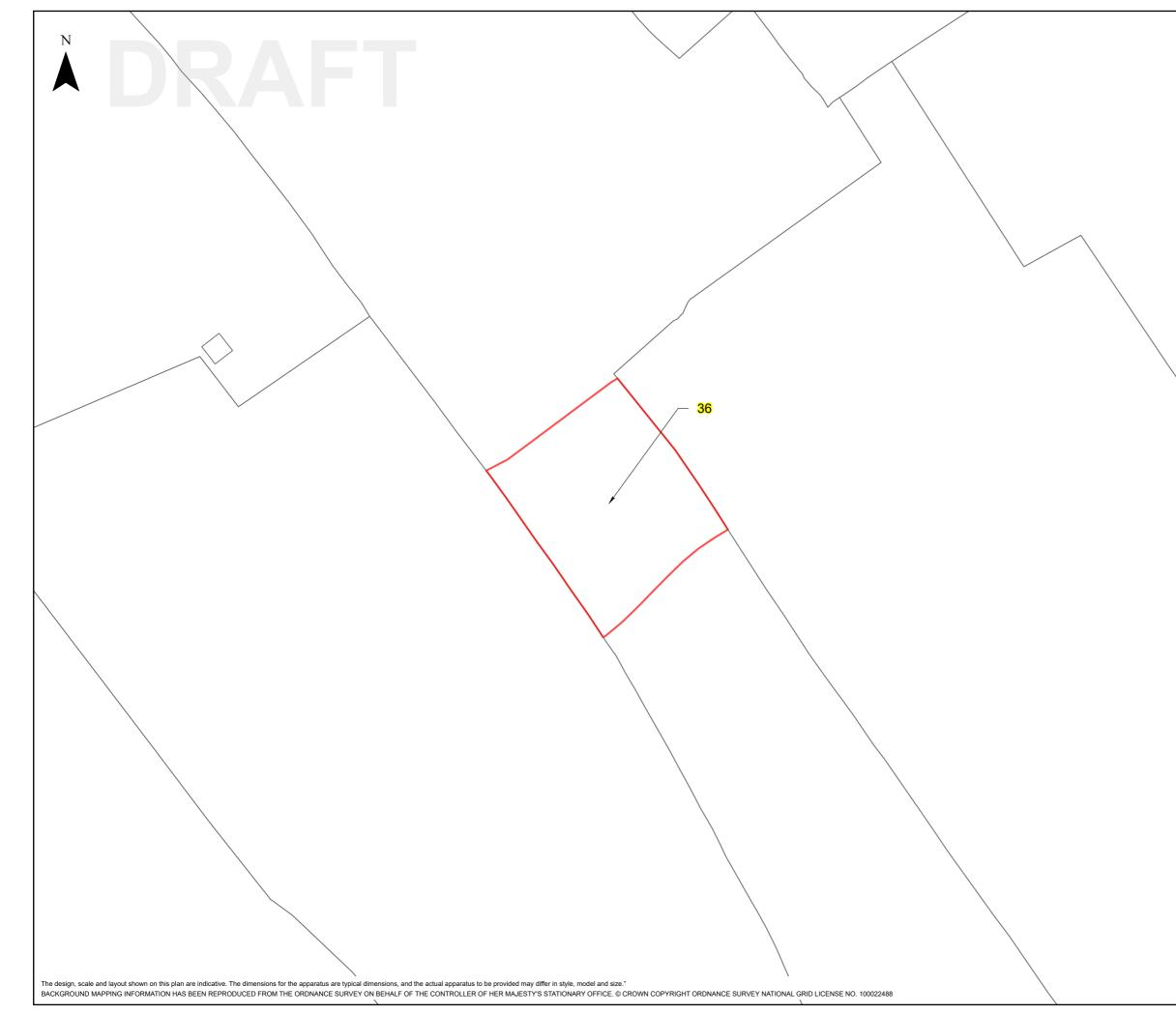




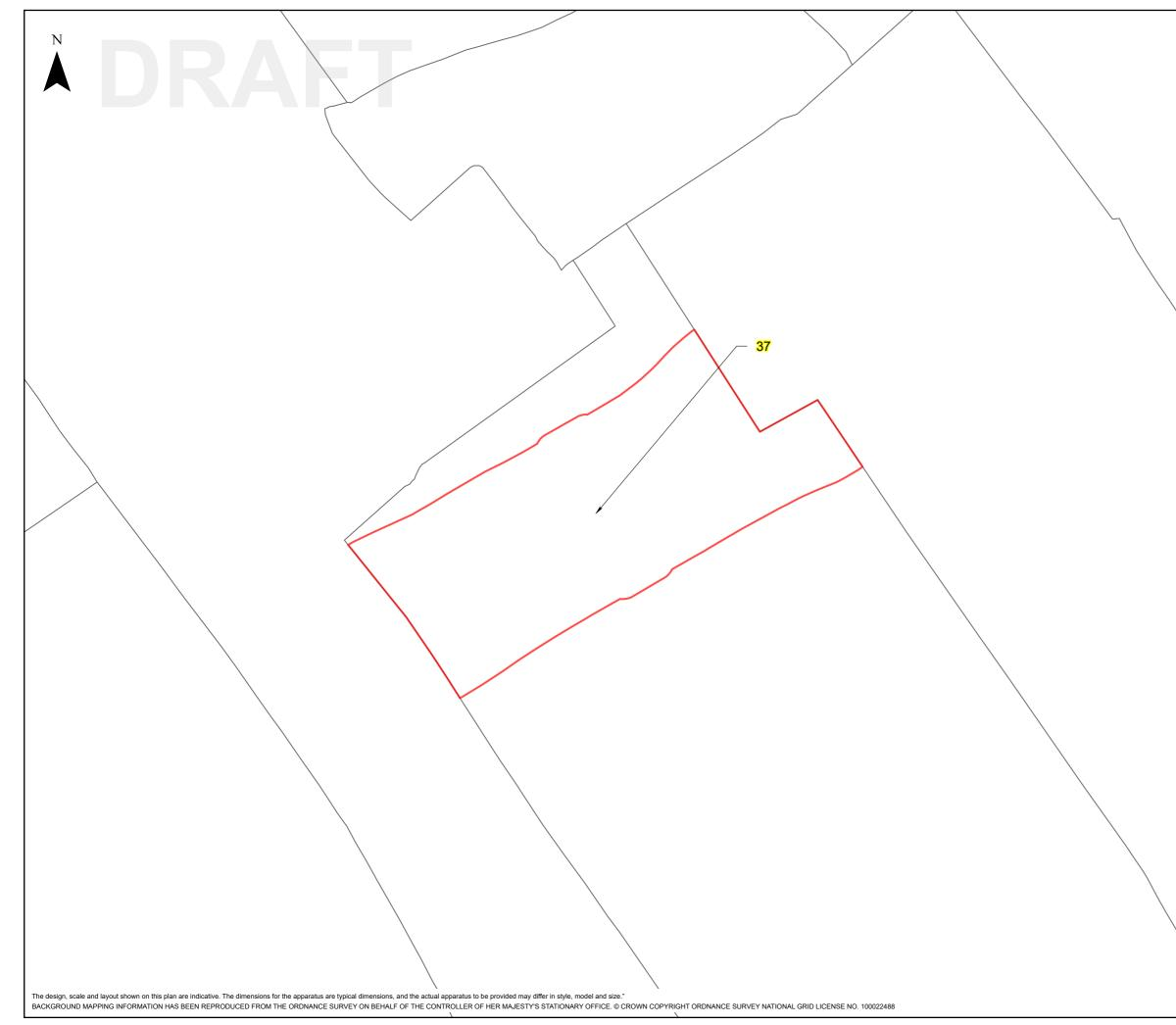




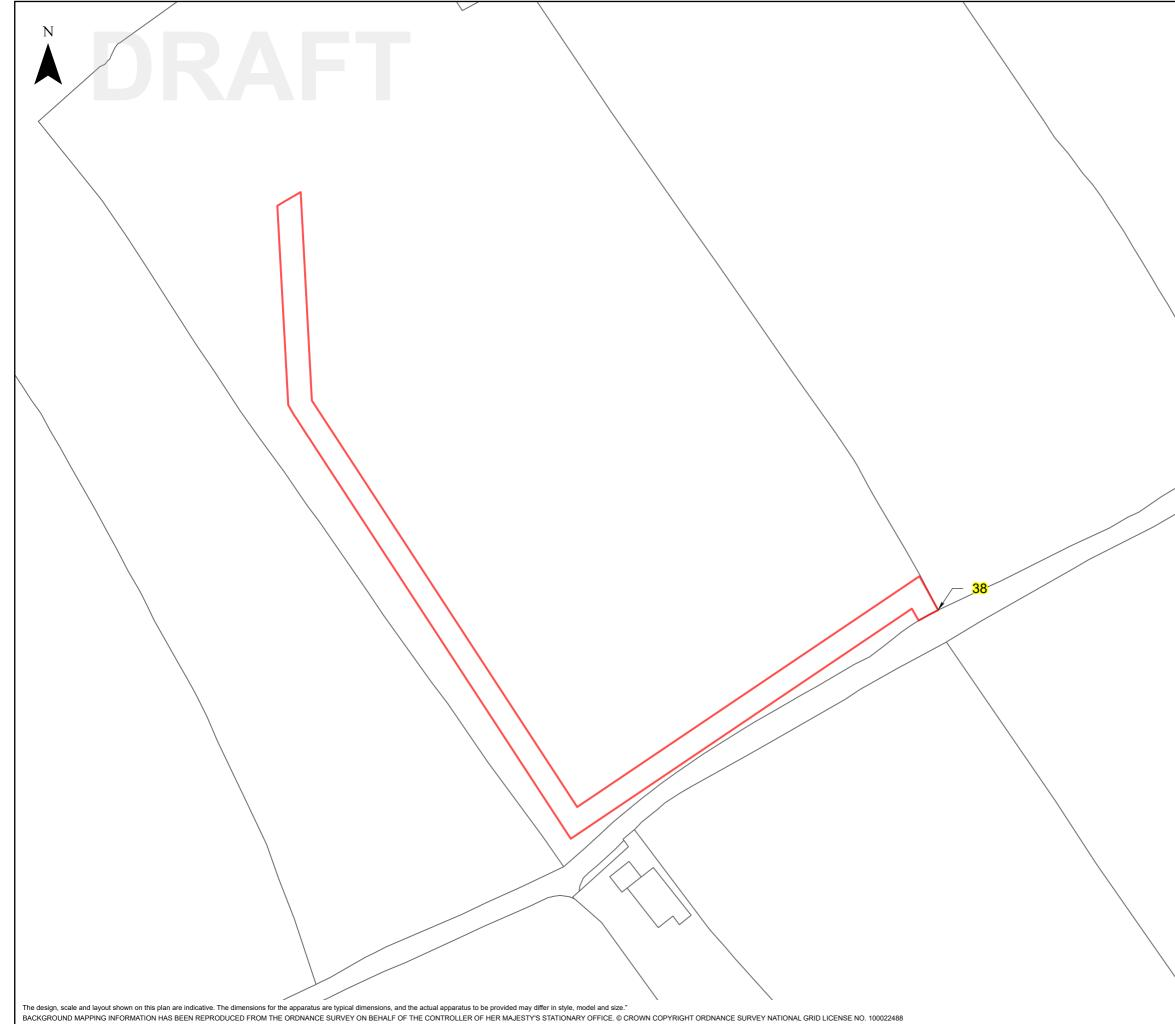




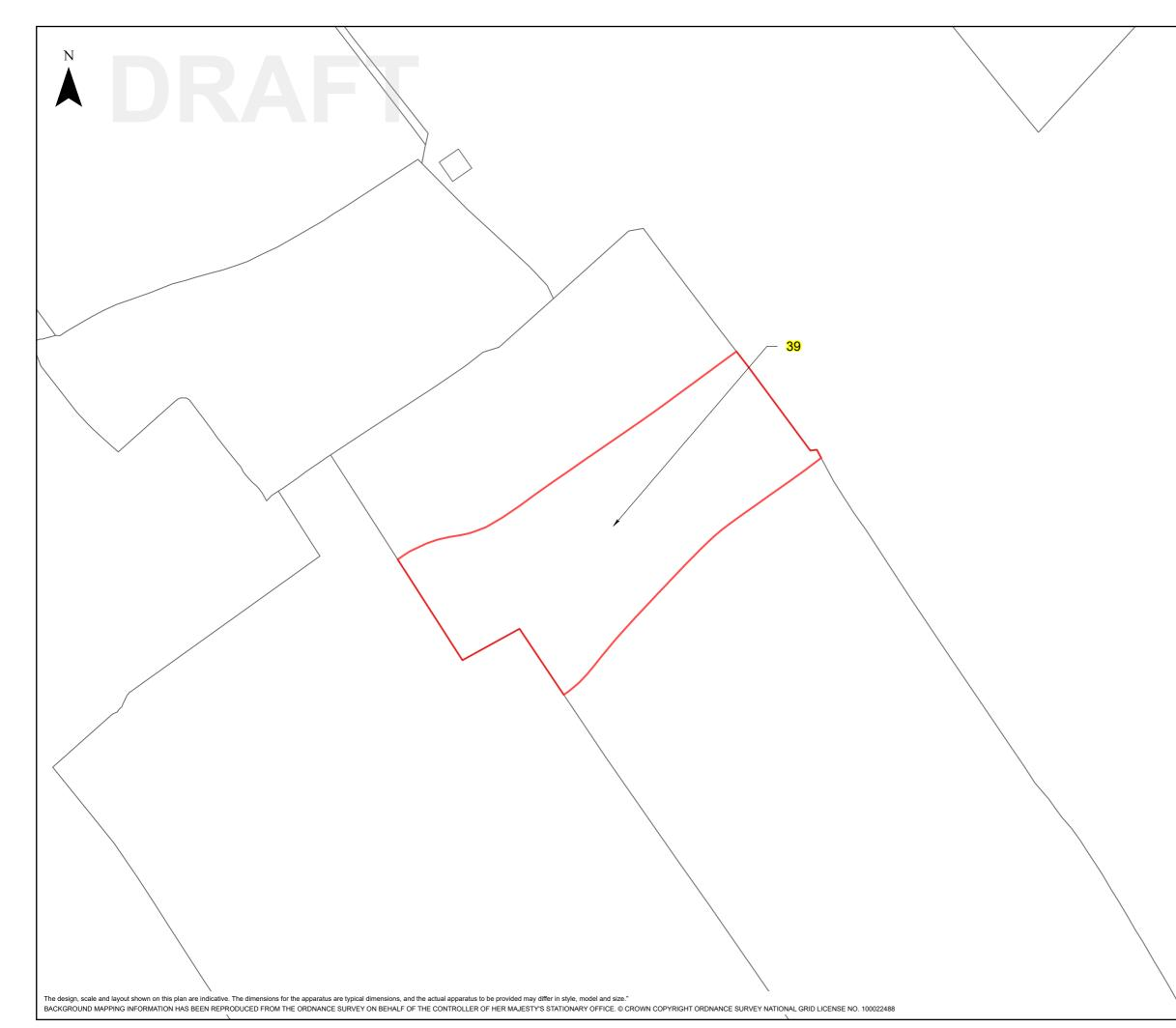
national grid				
HINKLEY C CONN	HINKLEY C CONNECTION PROJECT			
Title STAGE 2 - SECTION 3 PLOT PLAN				
Ref No: HINK-GVDS2-0-PLOT36	Plan: Plot Number: 36			
High:Street Banwell				
Elborough Little Common Hill Date Dod Did Lox Yeo N 1:50,000 Christon Lox Yeo River Barton Barton Webbington:Road				
			LEGEND GVD Plot	
Coordinate System: British National Grid Projection: Transverse Mercator Datum: OSGB 1938 Units: Metre	Map Centre: 338571E 156603N			
Version: Date: Rem	arks: Drawn: Checked:			
v1 01/09/2022 Publi	shed RG RS			
SCALE: 1:1,000	PAPER SIZE: A3			
Notes: This drawing is scaled at paper size A3, therefore any prints taken at different sizes will affect the accuracy of the measurement units and should not be scaled against.	BK Bruton Knowles			



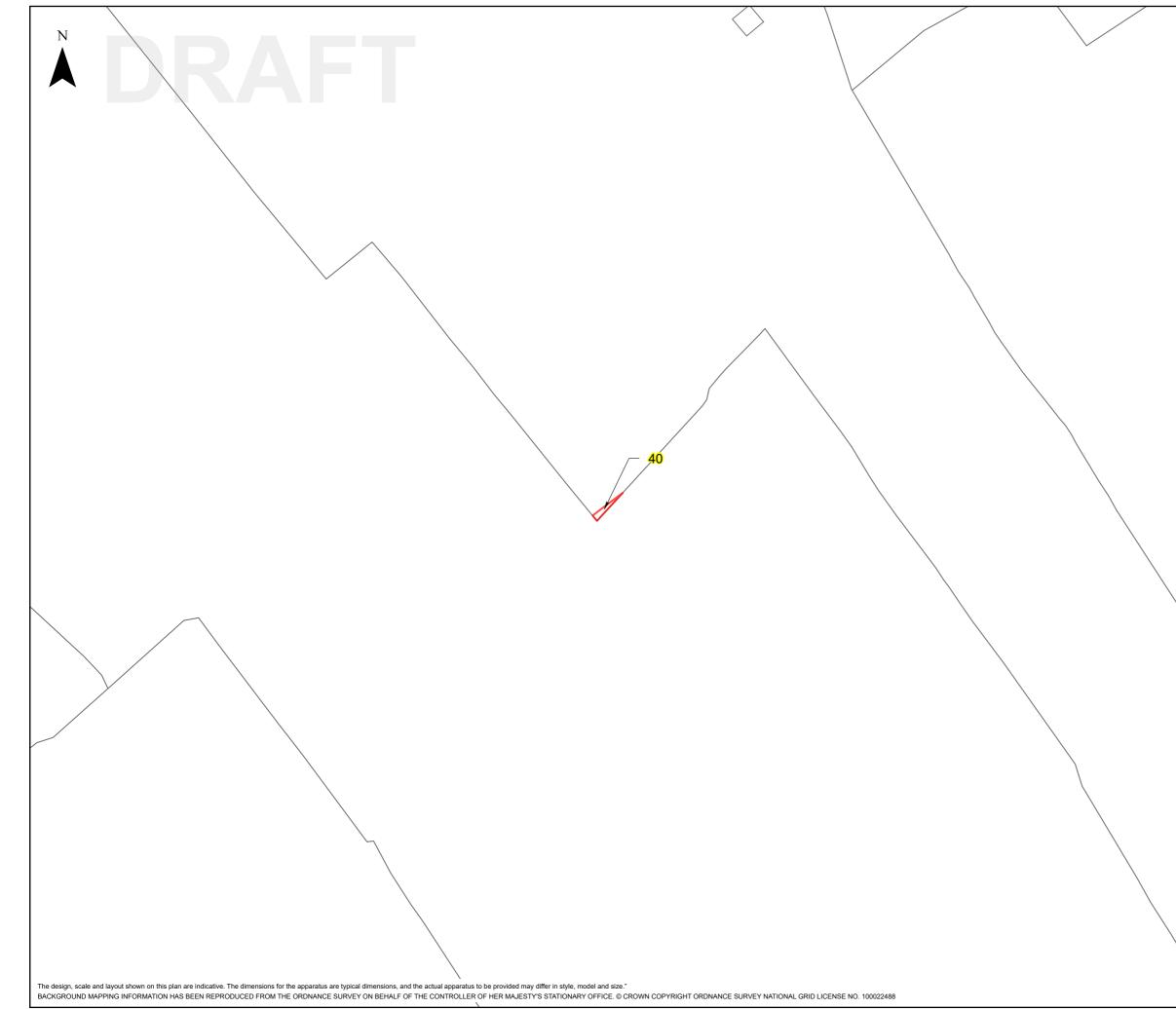
	na	ation	al g ı	rid
HINKLEY C	HINKLEY C CONNECTION PROJECT			
Title STAGE 2 - S	Title STAGE 2 - SECTION 3 PLOT PLAN			
Ref No: HINK-GVDS2-0-PL		Plan: Plot	Number: 3	7
Elborough Wood Little Common don ill ate bd Loxton Old Lox	Crool	Christon Christon Bar Bar k Peak	ton Hill	Winsc
LEGEND				
Coordinate System: British Nati Projection: Transverse Mercator Datum: OSGB 1938 Units: Metre		Map Centre: 338644E 15664	6N	
Version: Date:	Rema	ırks: Di	rawn: C	Checked:
v1 01/09/2022	Publis	hed F	RG	RS
SCALE: 1:1,00	0	PAPER	SIZE: A	3
Notes: This drawing is scaled at paper size therefore any prints taken at differer will affect the accuracy of the meass units and should not be scaled agai	nt sizes urement	BK	Bruton Knowles	



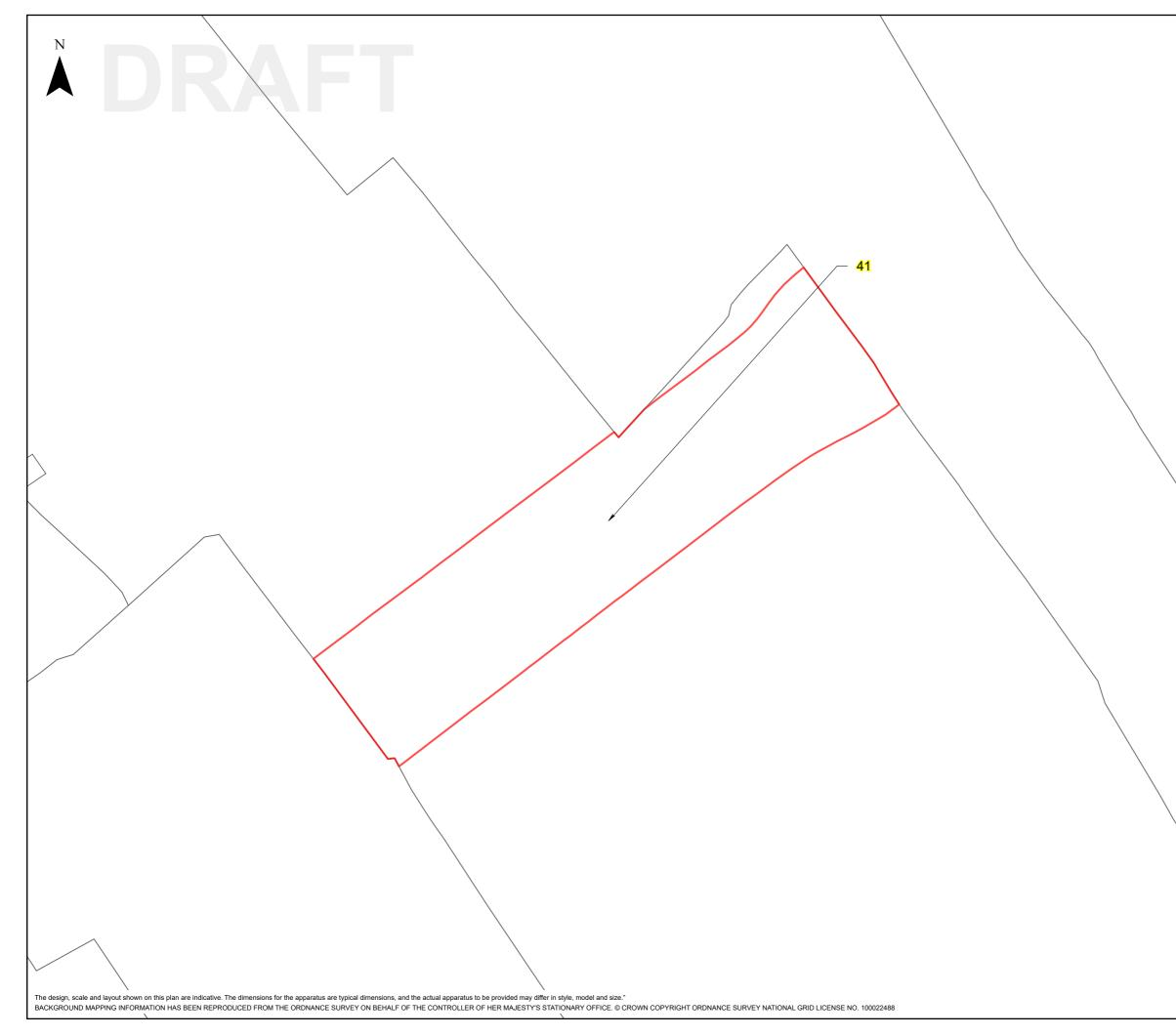
	na	ati	onal	grid
HINKLEY C CONNECTION PROJECT				
Title STAGE 2 - S	Title STAGE 2 - SECTION 3 PLOT PLAN		N	
Ref No: HINK-GVDS2-0-PL	ОТ38	Plan:	Plot Numbe	er: 38
Elborough Wood Little Common Ion Christon te d Loxton	Crook	Ch x Yeo	riston: Road River Barton Barton Hil	Castle:Hill
N 1:50,000 LEGEND GVD Plot				AV
Coordinate System: British Natio Projection: Transverse Mercator Datum: OSGB 1938 Units: Metre			Centre: 24E 156535N	
Version: Date:	Rema	arks:	Drawn:	Checked:
v1 01/09/2022	Publi	shed	RG	RS
SCALE: 1:1,00	D		PAPER SIZE:	A3
Notes: This drawing is scaled at paper size therefore any prints taken at differen will affect the accuracy of the measu units and should not be scaled again	it sizes irement		BK Brute Know	on vles



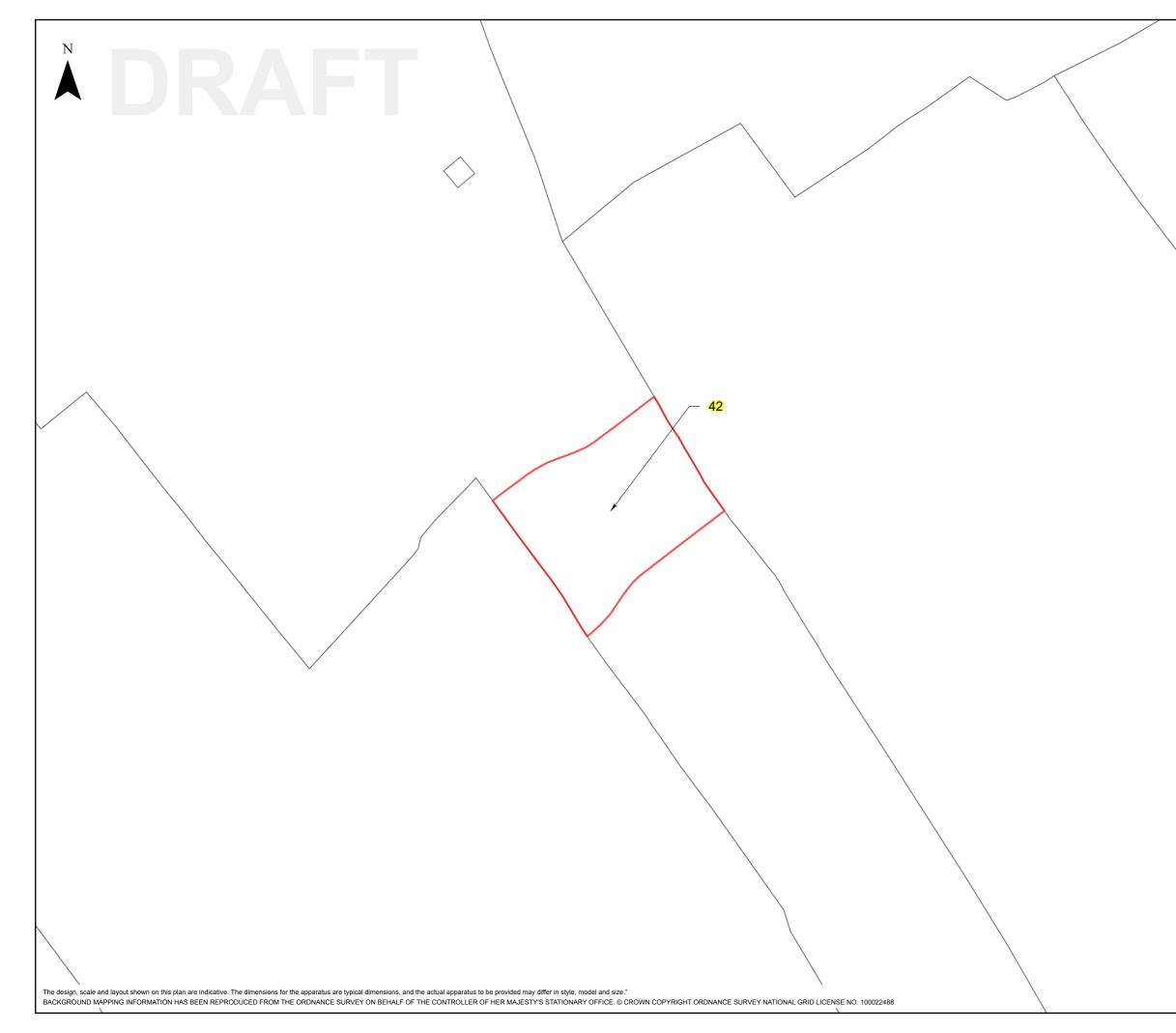
national grid		
HINKLEY C CONNECTION PROJECT		
Title STAGE 2 - SECTION		
Ref No: HINK-GVDS2-0-PLOT39	Plan: Plot Number: 39	
Elborough Little Common Little Common Lox Yeo River Christon Christon Barton Barton Barton Hill Lox Yeo Barton Hill Crook Peak Old Lox Yeo N		
LEGEND GVD Plot		
Coordinate System: British National Grid Projection: Transverse Mercator Datum: OSGB 1938 Units: Metre	Map Centre: 338726E 156706N	
Version: Date: Rem	arks: Drawn: Checked:	
v1 01/09/2022 Publi	shed RG RS	
SCALE: 1:1,000	PAPER SIZE: A3	
Notes: This drawing is scaled at paper size A3, therefore any prints taken at different sizes will affect the accuracy of the measurement units and should not be scaled against.	BK Bruton Knowles	



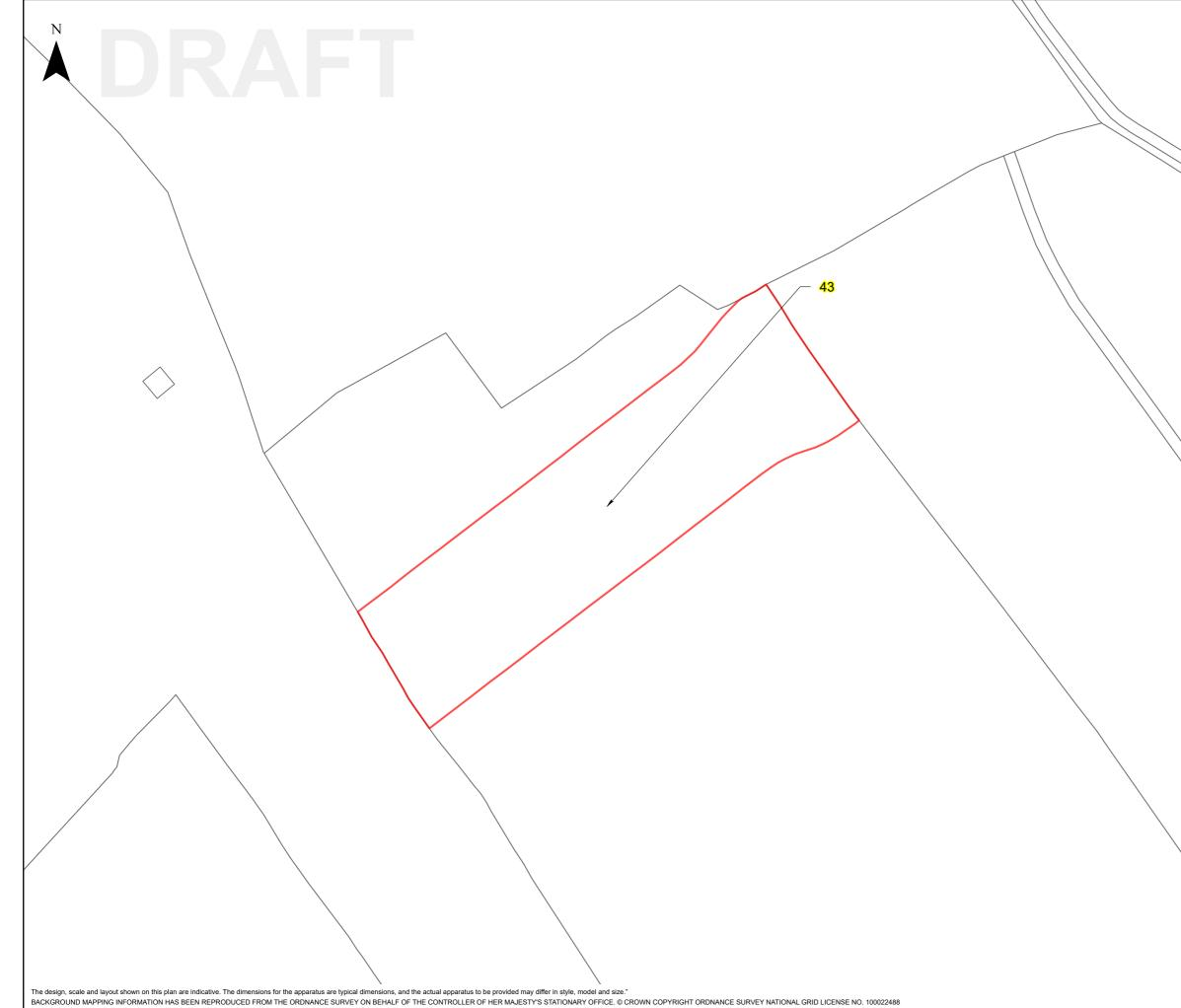
n	ational grid	
HINKLEY C CONNECTION PROJECT		
Title STAGE 2 - SECTION 3 PLOT PLAN		
Ref No: HINK-GVDS2-0-PLOT40	Plan: Plot Number: 40	
n Christon Loxton Crook	Christon:Road (Yeo River Barton Hill	
LEGEND		
Coordinate System: British National Grid Projection: Transverse Mercator Datum: OSGB 1938 Units: Metre	Map Centre: 338846E 156817N	
Version: Date: Ret	marks: Drawn: Checked:	
v1 01/09/2022 Put	blished RG RS	
SCALE: 1:1,000	PAPER SIZE: A3	
Notes: This drawing is scaled at paper size A3, therefore any prints taken at different sizes will affect the accuracy of the measurement units and should not be scaled against.	BK Bruton Knowles	



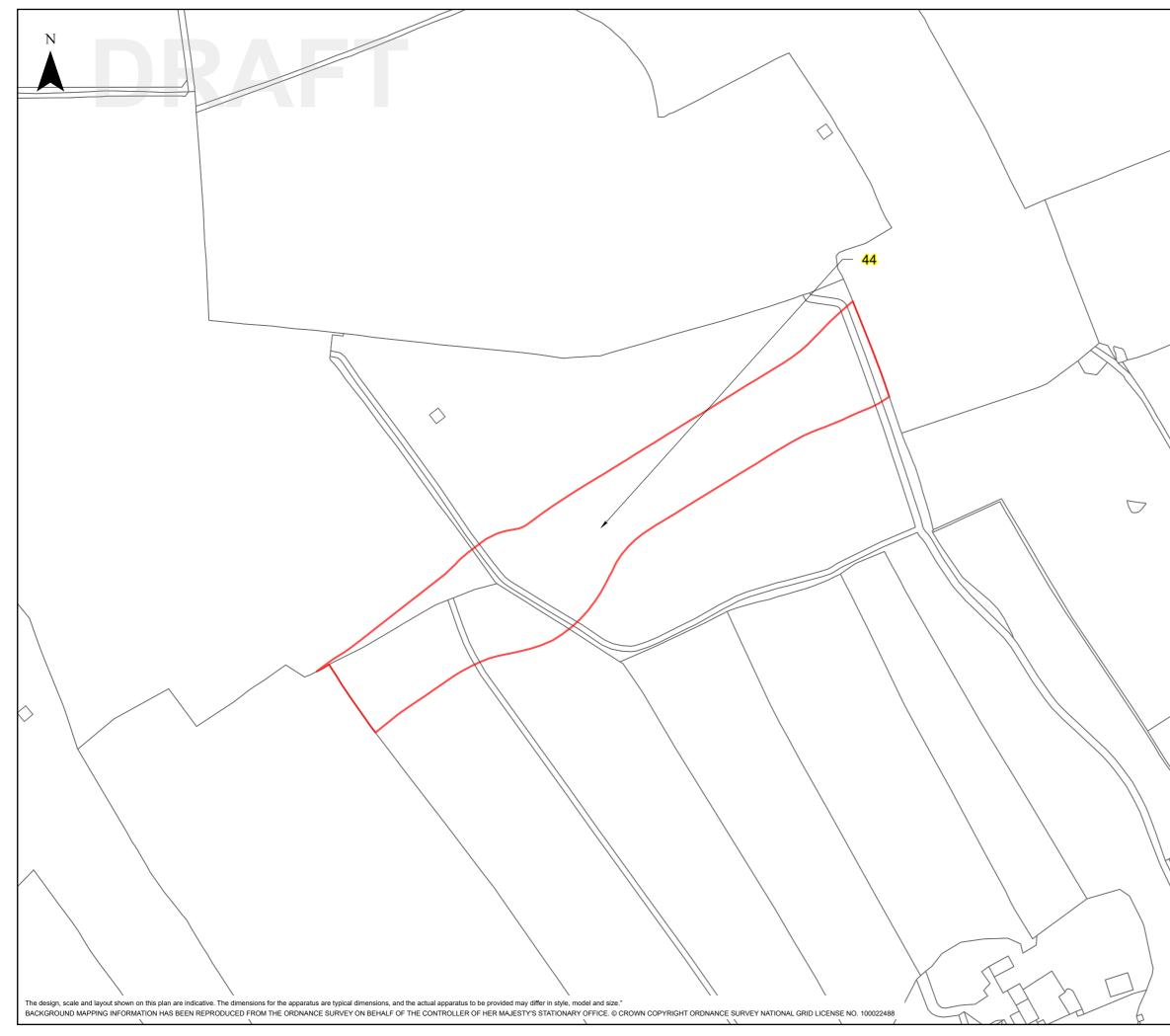
national grid		
HINKLEY C CONNECTION PROJECT		
Title STAGE 2 - SECTION 3 PLOT PLAN		
Ref No: HINK-GVDS2-0-PLOT41	Plan: Plot Number: 41	
Elborough High Street Banwell Christon Road Little Common Lox Yeo River Christon Barton Winscom Barton Hill Loxton Old Lox Yeo N 1:50,000		
LEGEND		
Coordinate System: British National Grid Projection: Transverse Mercator Datum: OSGB 1938 Units: Metre	Map Centre: 338840E 156791N	
Version: Date: Rem	arks: Drawn: Checked:	
v1 01/09/2022 Publi	ished RG RS	
SCALE: 1:1,000	PAPER SIZE: A3	
Notes: This drawing is scaled at paper size A3, therefore any prints taken at different sizes will affect the accuracy of the measurement units and should not be scaled against.	BK Bruton Knowles	



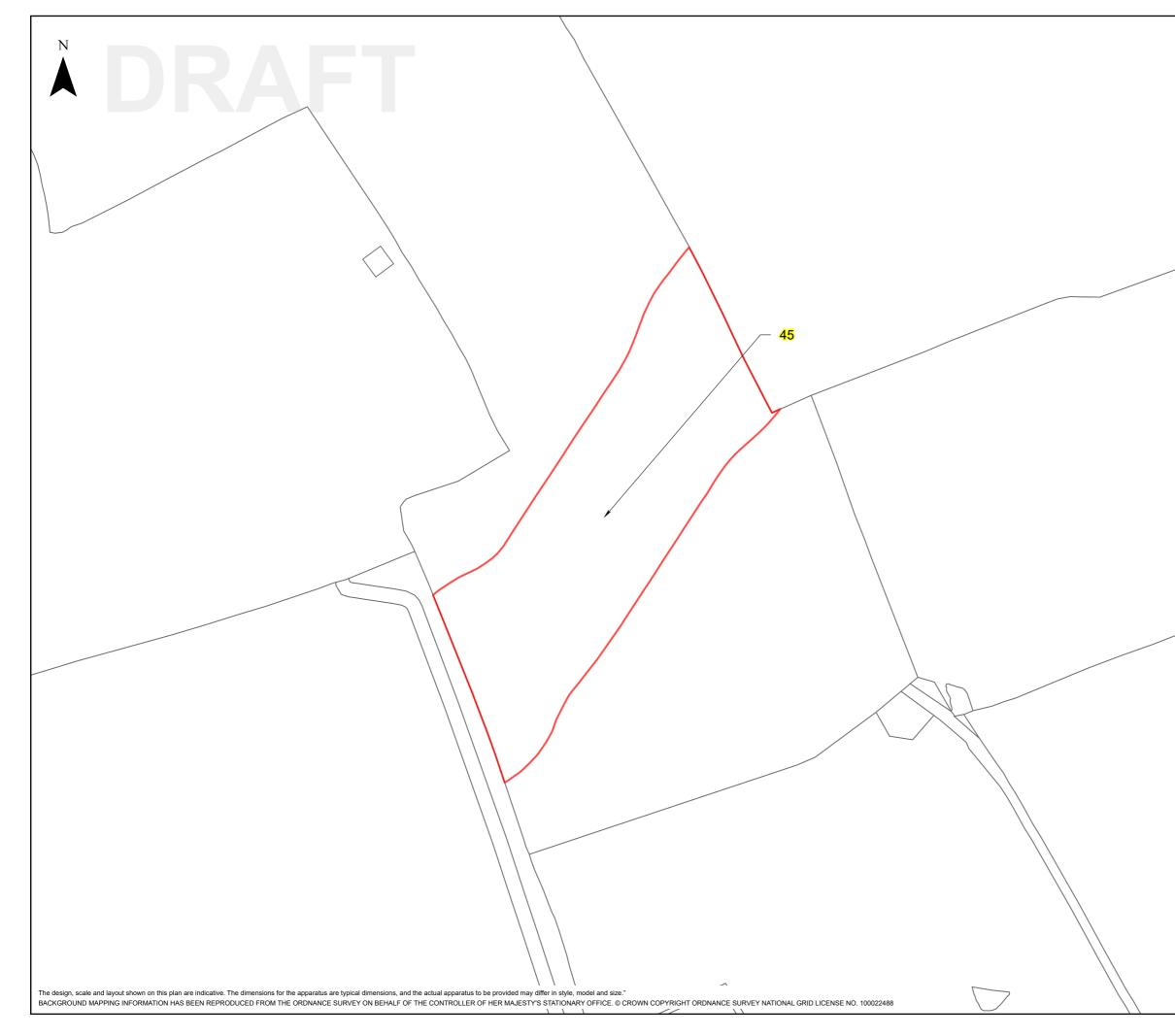
na	ational grid	
HINKLEY C CONNECTION PROJECT		
Title STAGE 2 - SECTION	ON 3 PLOT PLAN	
Ref No: HINK-GVDS2-0-PLOT42	Plan: Plot Number: 42	
Iborough	Populat	
	Christon:Road	
Little Common Lox Y Christon	eo River	
Barton Winscomb Barton Hill Loxton Crook Peak Old Lox Yeo Webbington:Road		
Coordinate System: British National Grid Projection: Transverse Mercator	Map Centre:	
Datum: OSGB 1938 Units: Metre	338925E 156855N	
	arks: Drawn: Checked:	
SCALE: 1:1,000	PAPER SIZE: A3	
Notes: This drawing is scaled at paper size A3, therefore any prints taken at different sizes will affect the accuracy of the measurement units and should not be scaled against.	BK Bruton Knowles	



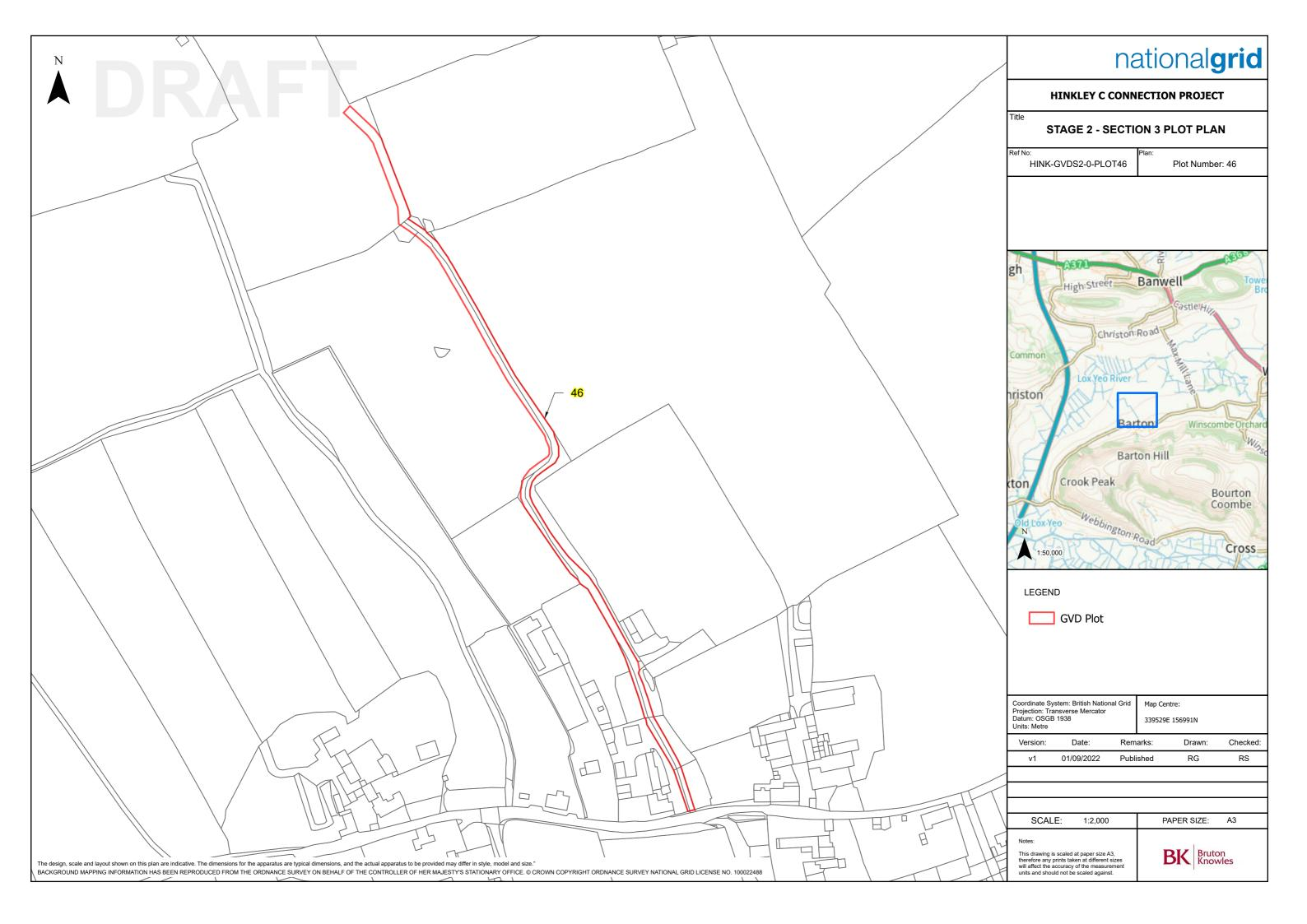
	national grid		
	HINKLEY C CONNECTION PROJECT		
	Title STAGE 2 - SECTION 3 PLOT PLAN		
///	Ref No: HINK-GVDS2-0-PLOT43 Plot Number: 43		
	borough High:Street Banwell Gastle:Hill Christon:Road Little Common Christon Christon Barton Winscombe		
	LEGEND GVD Plot		
	Coordinate System: British National Grid Projection: Transverse Mercator Datum: OSGB 1938 Units: Metre 339004E 156916N		
	Version: Date: Remarks: Drawn: Checked: v1 01/09/2022 Published RG RS		
	SCALE: 1:1,000 PAPER SIZE: A3 Notes: This drawing is scaled at paper size A3, therefore any prints taken at different sizes will affect the accuracy of the measurement BKK Bruton Knowles		

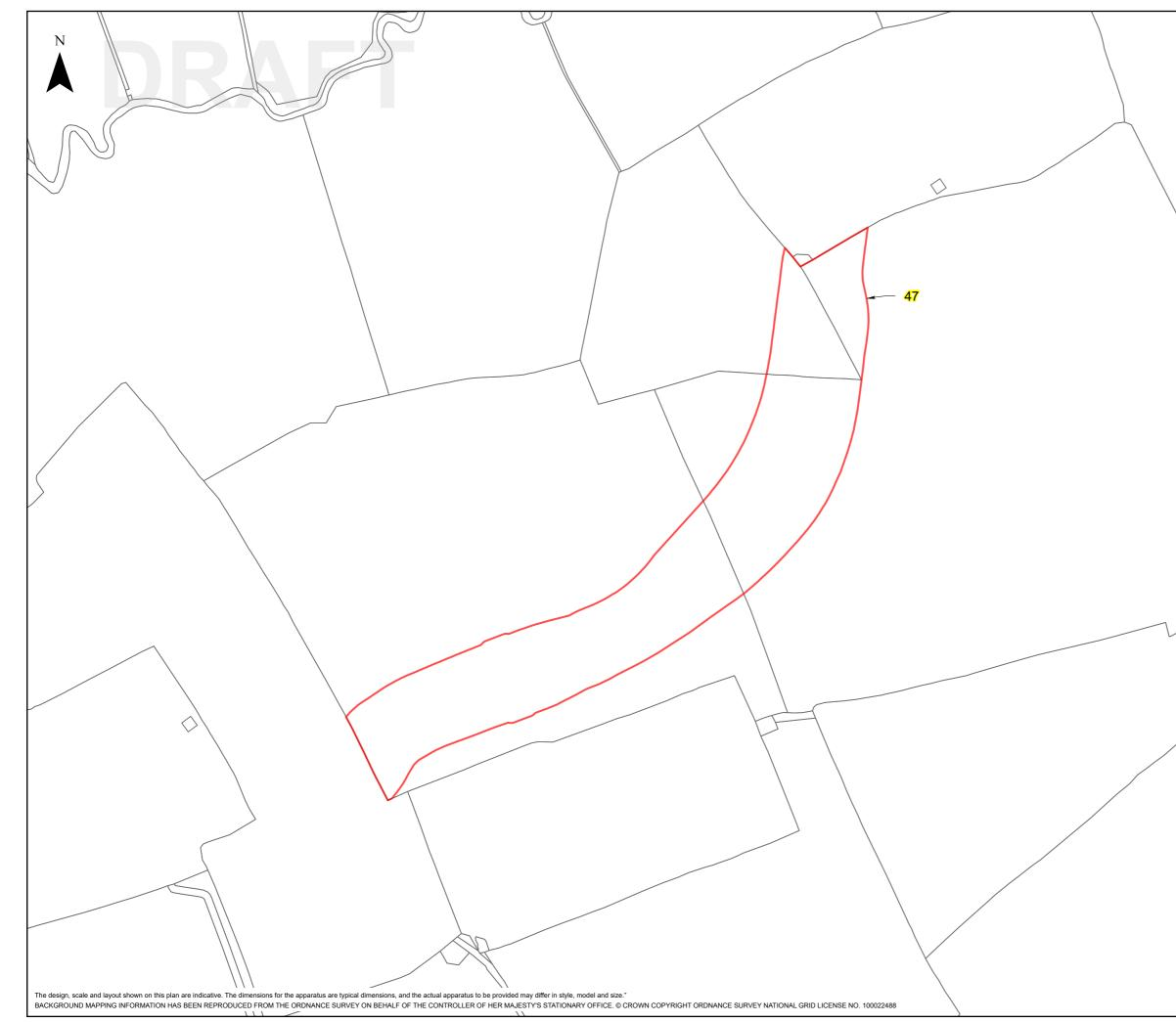


	national grid		
	HINKLEY C CONNECTION PROJECT		
	Title STAGE 2 - SECTION 3 PLOT PLAN		
	Ref No: HINK-GVDS2-0-PLOT44	Plan: Plot Number: 44	
	Little Common Christon Lox Yeo R Christon Christon	Banwell Ston:Road Ner Barton Hill Bourto Coomb	
	LEGEND	(Antar Al	
	GVD Plot		
	Coordinate System: British National Grid Projection: Transverse Mercator Datum: OSGB 1938 Units: Metre	Map Centre: 339194E 157054N	
\langle	Version: Date: Rem	arks: Drawn: Checked:	
	v1 01/09/2022 Publ	ished RG RS	
	SCALE: 1:2,000	PAPER SIZE: A3	
	Notes: This drawing is scaled at paper size A3, therefore any prints taken at different sizes will affect the accuracy of the measurement units and should not be scaled against.	BK Bruton Knowles	

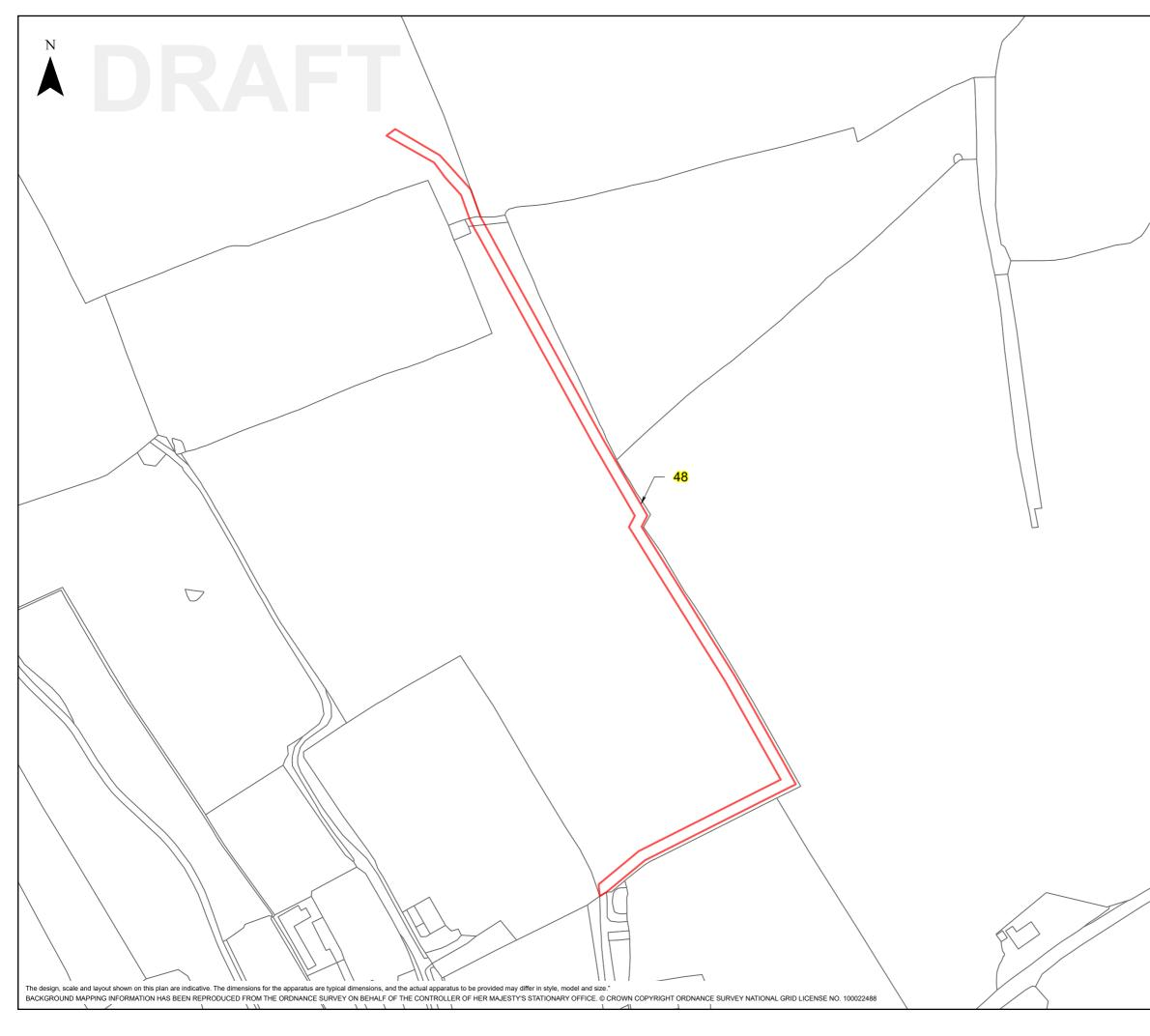


national grid		
HINKLEY C CONNECTION PROJECT		
Title STAGE 2 - SECTION 3 PLOT PLAN		
Ref No: HINK-GVDS2-0-PLOT45	Plan: Plot Number: 45	
bugh High:Street	Banwell Toy	
tle Common Lox Yeo Rive Christon	A A A A A A A A A A A A A A A A A A A	
Oxton Crook Peak Nid Lox Yeo Webbington:Road Cross		
LEGEND		
Coordinate System: British National Grid Projection: Transverse Mercator Datum: OSGB 1938 Units: Metre	Map Centre: 339375E 157192N	
Version: Date: Rem	-	
v1 01/09/2022 Publi	shed RG RS	
SCALE: 1:1,000	PAPER SIZE: A3	
Notes: This drawing is scaled at paper size A3, therefore any prints taken at different sizes will affect the accuracy of the measurement units and should not be scaled against.	BK Bruton Knowles	

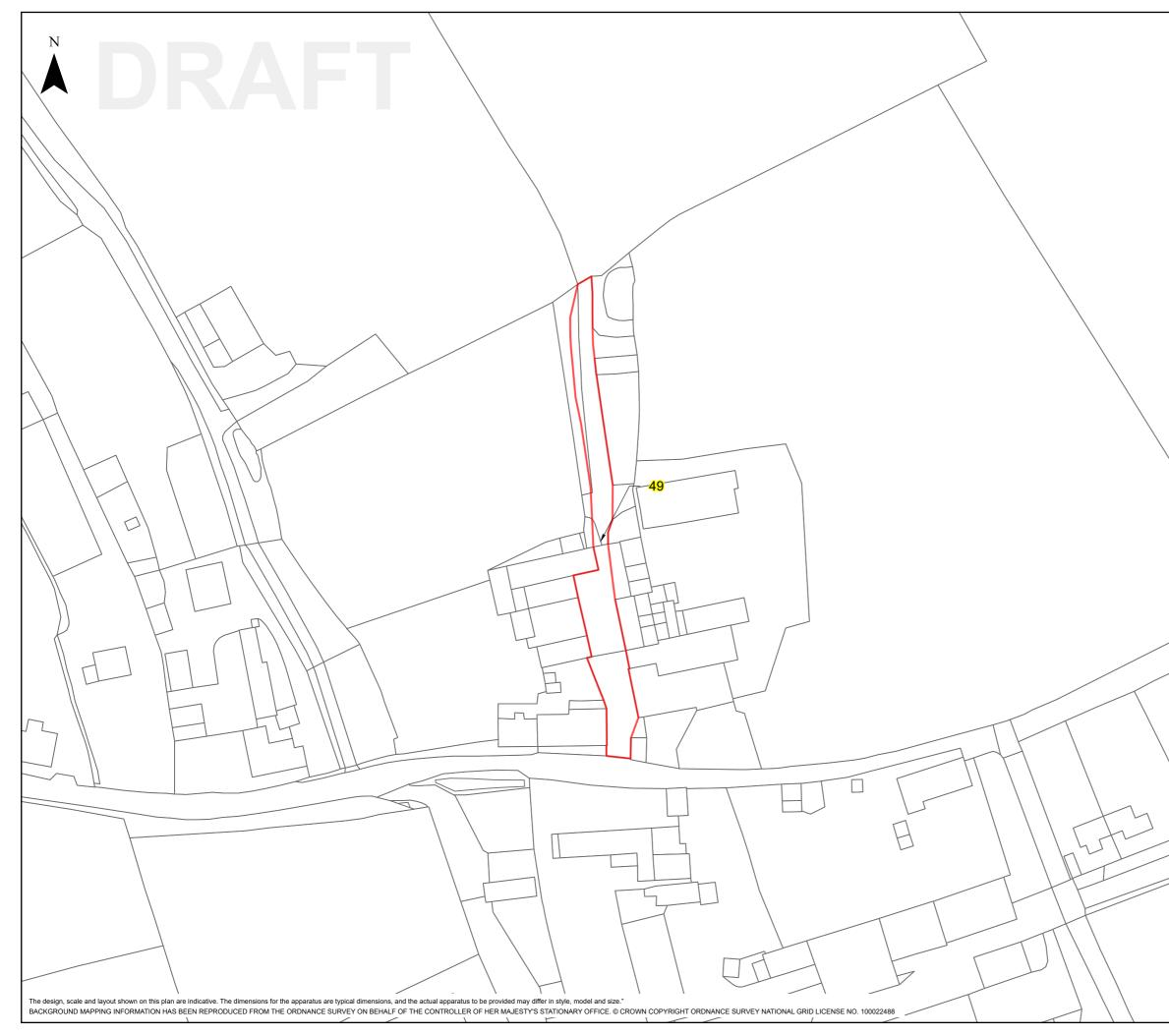




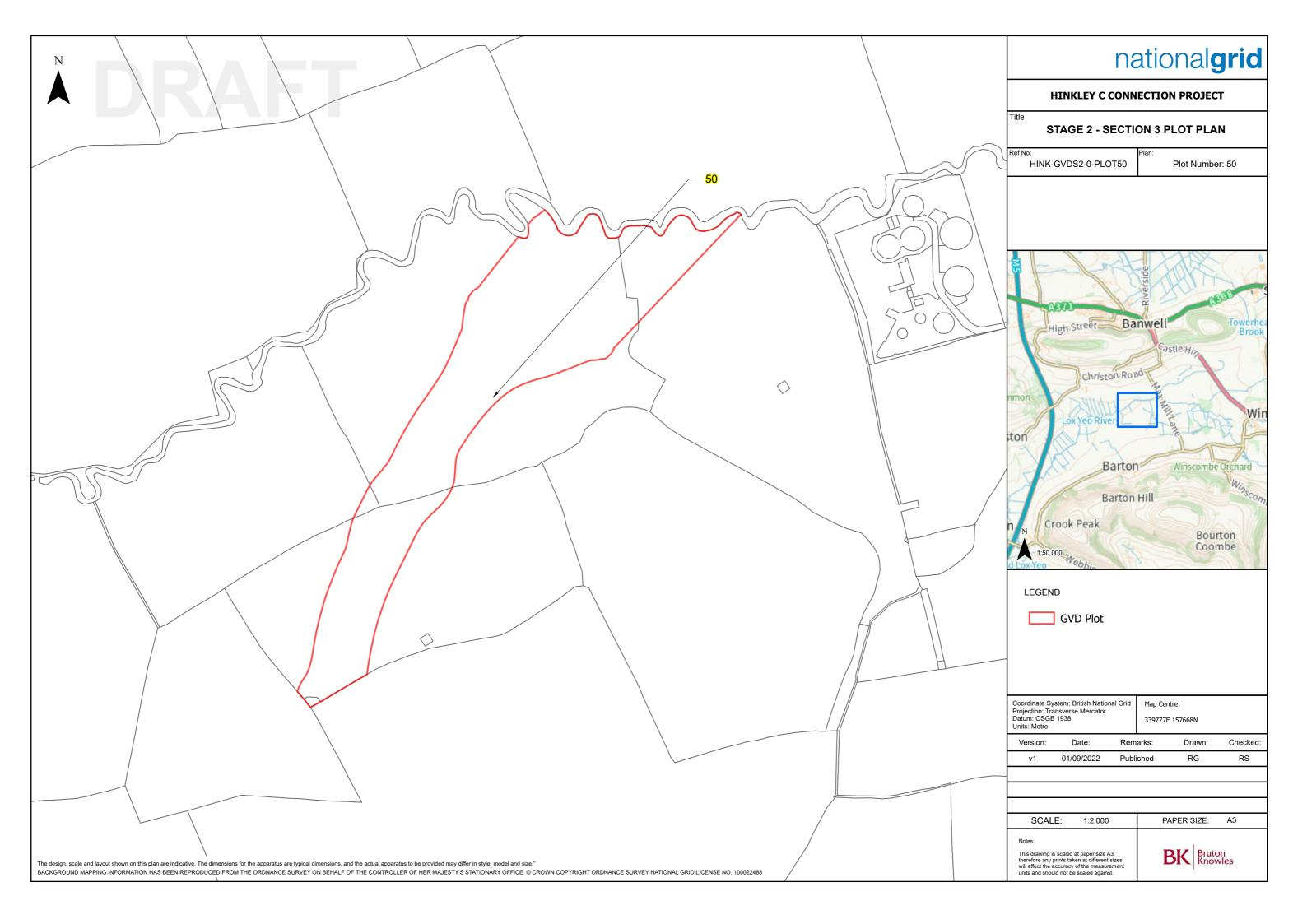
	national grid		
	HINKLEY C CONNECTION PROJECT		
	Title STAGE 2 - SECTION 3 PLOT PLAN		
	Ref No: HINK-GVDS2-0-PLOT47 Plot Number: 47		
_			
	gh		
	High:Street Banwell Tower Bro Christon:Road		
	Common Lox Yeo River		
	Barton Winscombe Orchard Barton Hill Crook Peak Bourton Coombe		
	LEGEND GVD Plot		
	Coordinate System: British National Grid Projection: Transverse Mercator Datum: OSGB 1938 Units: Metre		
	Version: Date: Remarks: Drawn: Checked:		
	v1 01/09/2022 Published RG RS		
	SCALE: 1:2,000 PAPER SIZE: A3		
	Notes: This drawing is scaled at paper size A3, therefore any prints taken at different sizes will affect the accuracy of the measurement units and should not be scaled against. BRK Bruton Knowles		

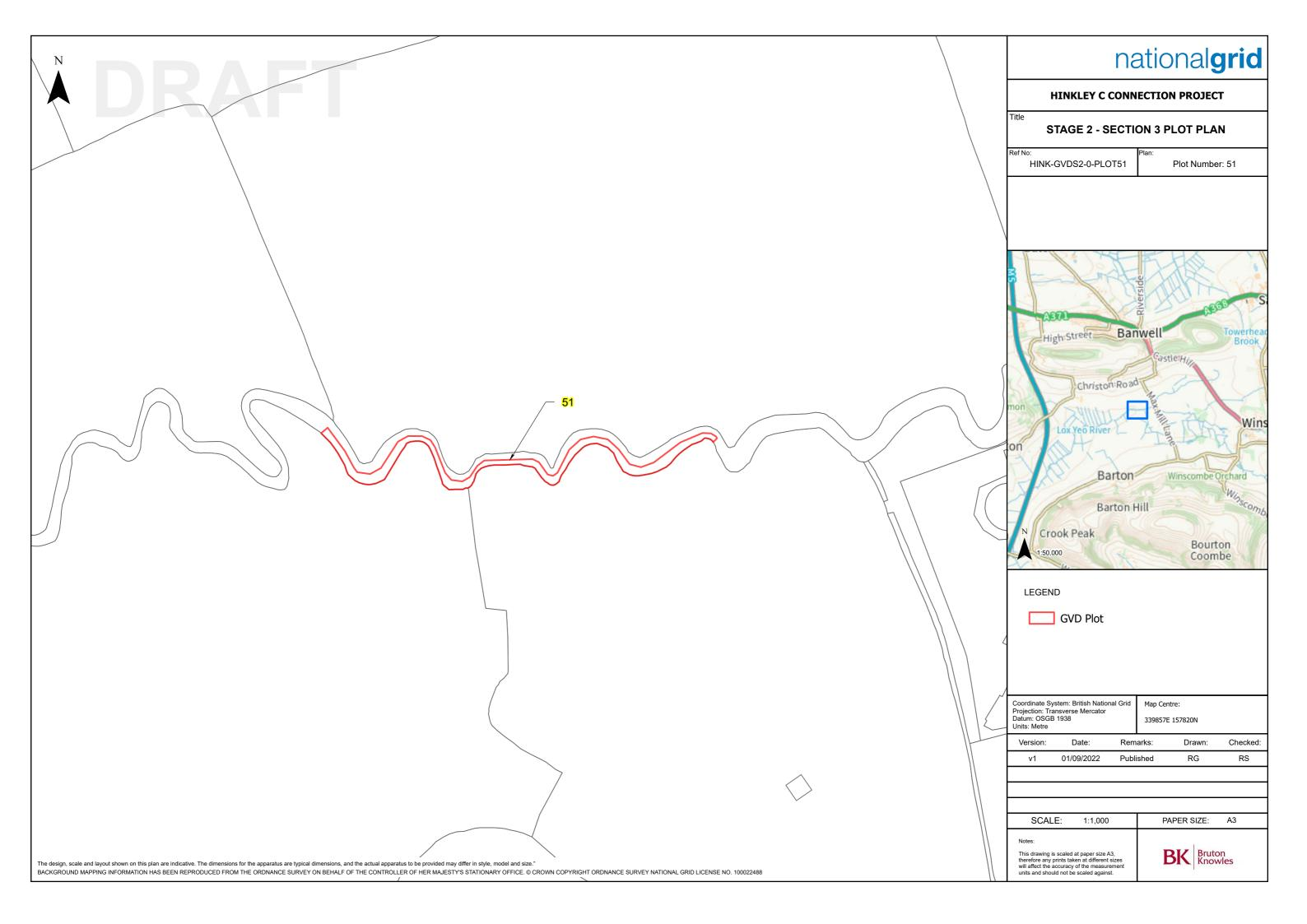


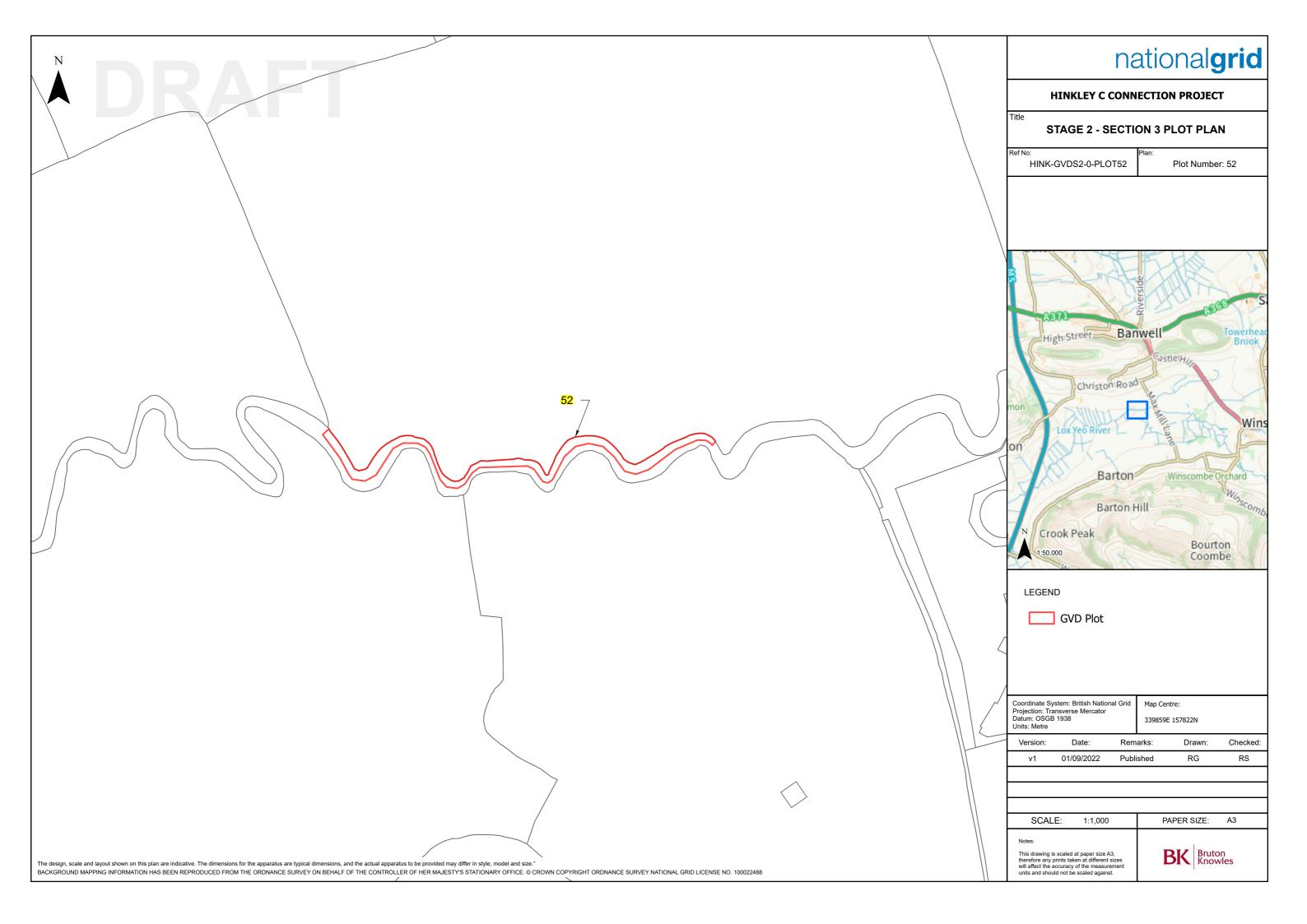
national grid		
HINKLEY C CONNECTION PROJECT		
Title STAGE 2 - SECTION 3 PLOT PLAN		
Ref No: HINK-GVDS2-0-PLOT48	^{tlan:} Plot Number: 48	
High-Street Ba	nwell Towerhe	
High Strott	Gastle:Hill	
Christon:Roa	de la companya de la comp	
Lox Yeo River	THE ROAD WI	
iston		
Barton	Wis	
Barton On Crook Peak	Hill Bourton Coombe	
Id Nox Yeo Webbington:Road	Cross	
LEGEND		
GVD Plot		
Coordinate System: British National Grid Projection: Transverse Mercator Datum: OSGB 1938 Units: Metre	Map Centre: 339696E 157105N	
Version: Date: Remar		
v1 01/09/2022 Publisł	ned RG RS	
SCALE: 1:2,000	PAPER SIZE: A3	
Notes: This drawing is scaled at paper size A3, therefore any prints taken at different sizes will affect the accuracy of the measurement	BK Bruton Knowles	
will affect the accuracy of the measurement units and should not be scaled against.		

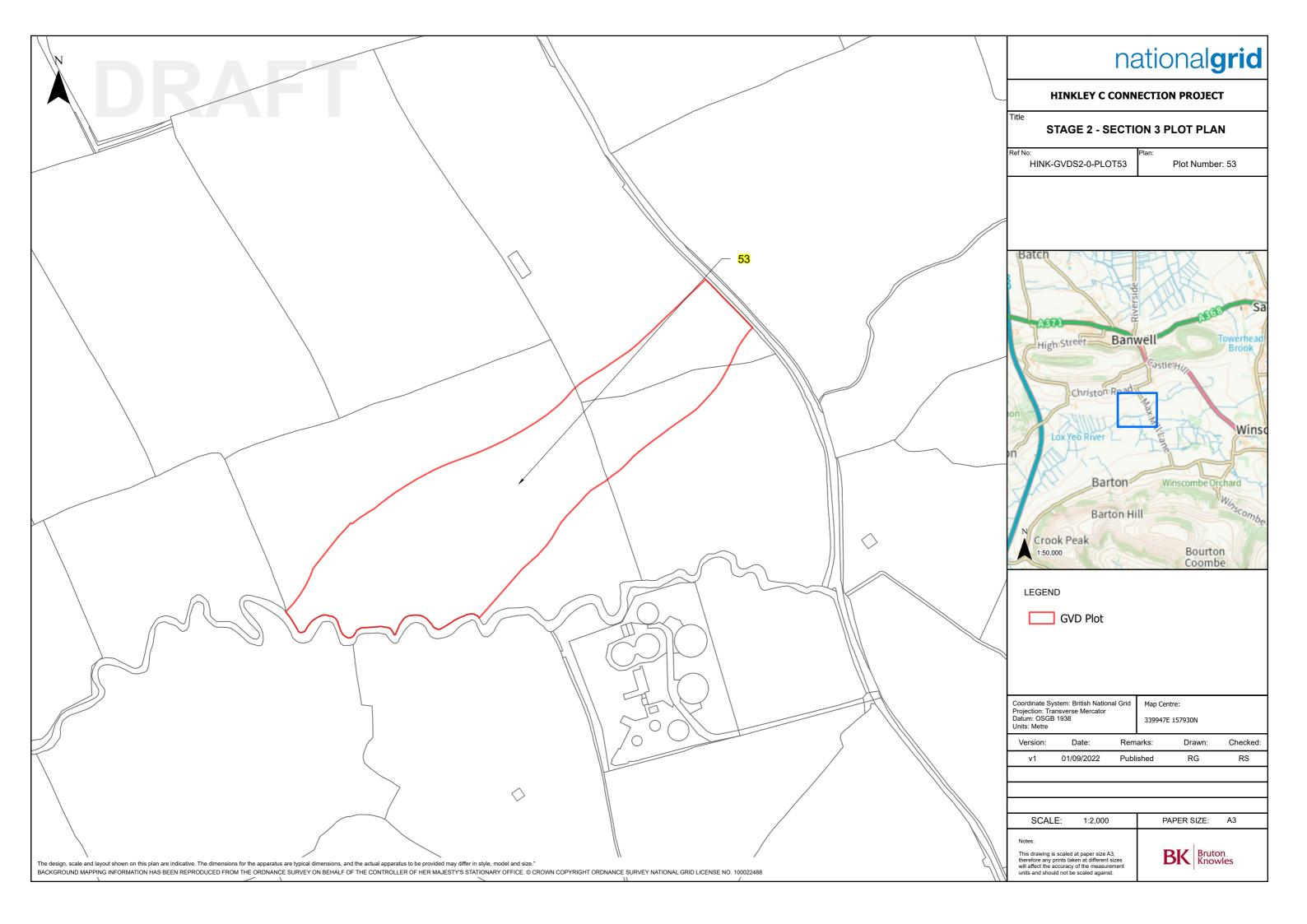


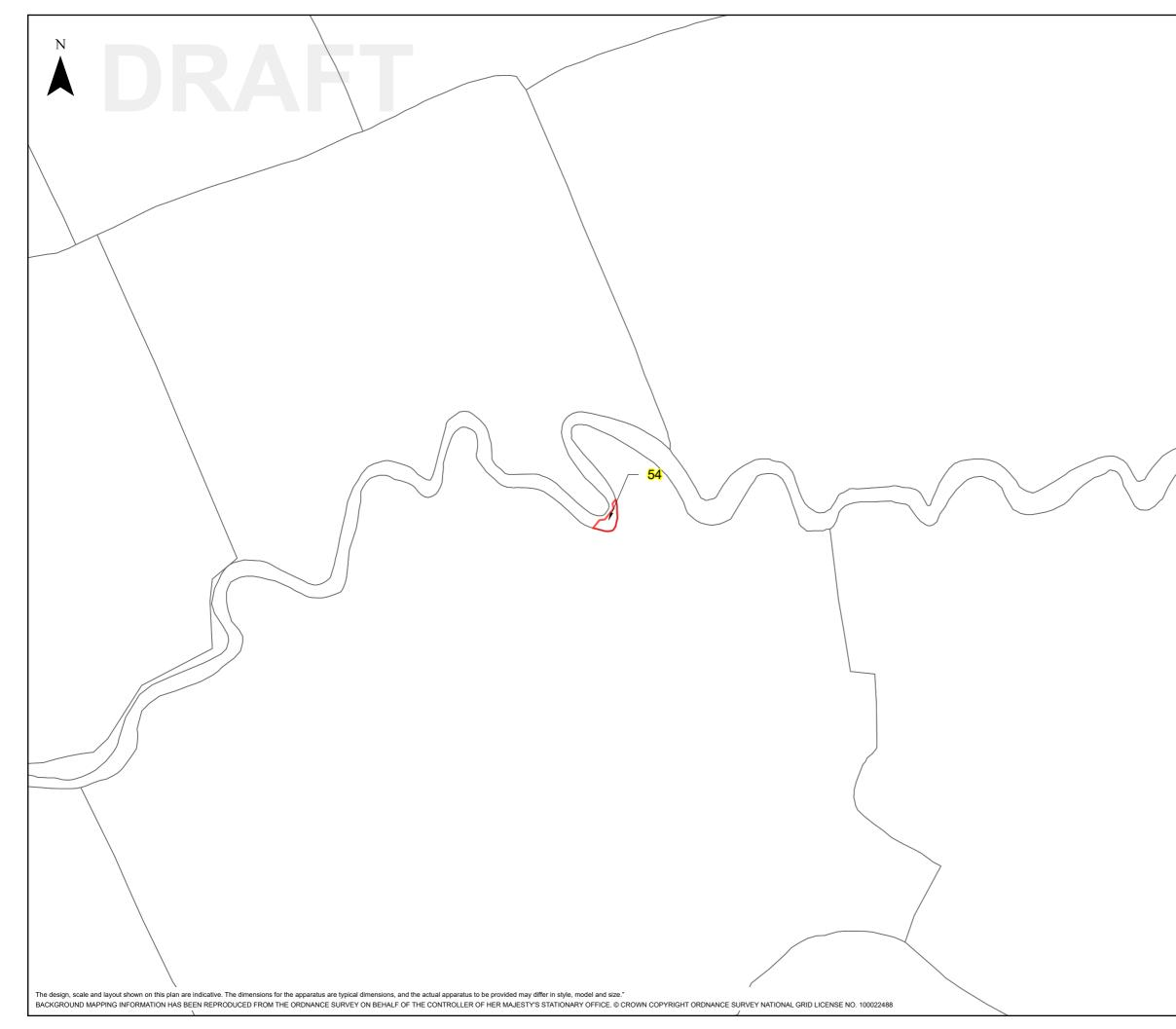
n	ational grid	
HINKLEY C CONNECTION PROJECT		
Title STAGE 2 - SECTION 3 PLOT PLAN		
Ref No: HINK-GVDS2-0-PLOT49	Plan: Plot Number: 49	
christon River ston Bart	on Winscombe Orchard Winscombe Orchard Winscombe Orchard Bourton Coombe	
LEGEND GVD Plot	14ALSS S	
Coordinate System: British National Grid Projection: Transverse Mercator Datum: OSGB 1938 Units: Metre	Map Centre: 339708E 156832N	
Version: Date: Re	narks: Drawn: Checked:	
v1 01/09/2022 Pul	olished RG RS	
SCALE: 1:1,000	PAPER SIZE: A3	
Notes: This drawing is scaled at paper size A3, therefore any prints taken at different sizes will affect the accuracy of the measurement units and should not be scaled against.	BK Bruton Knowles	







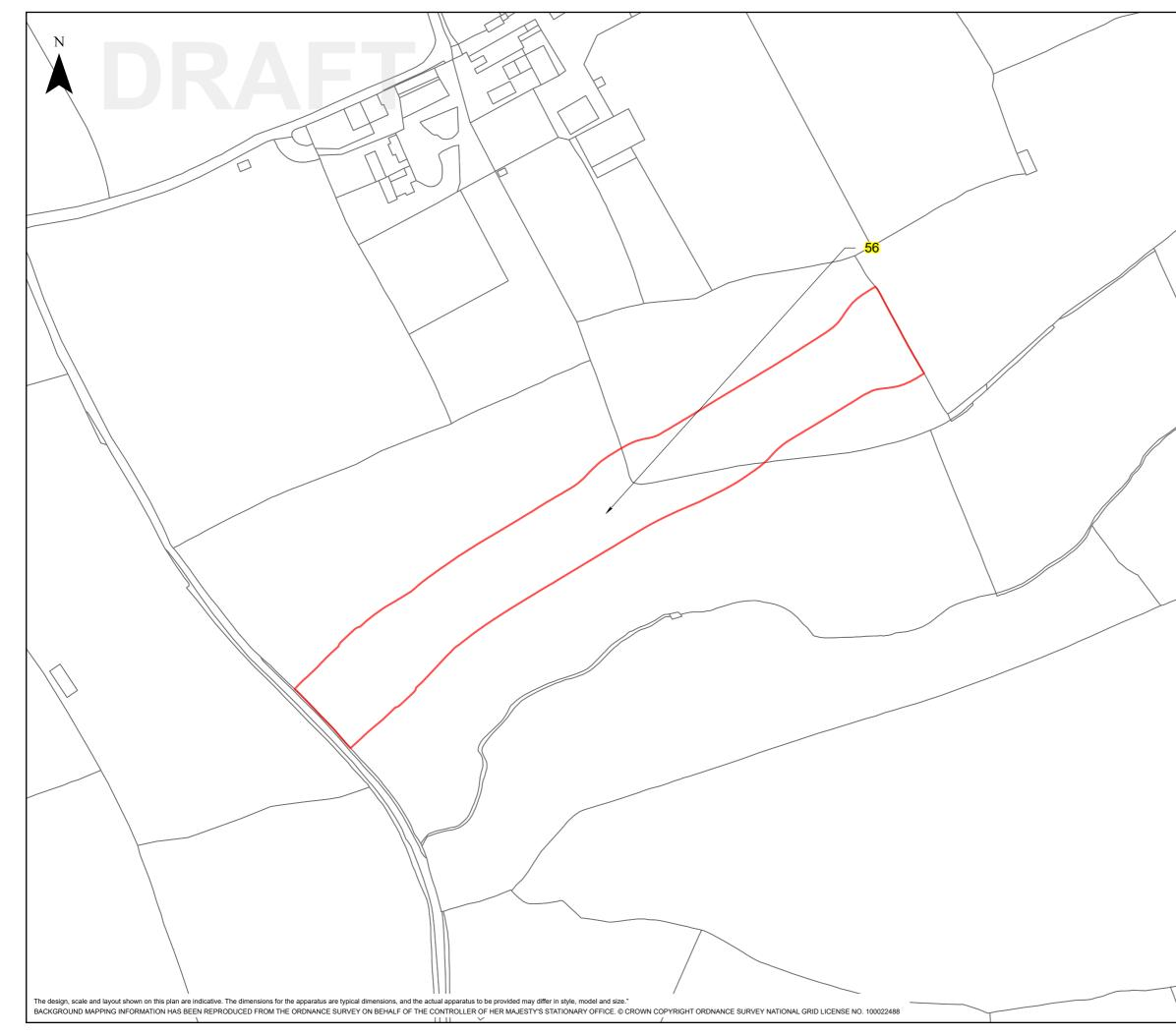




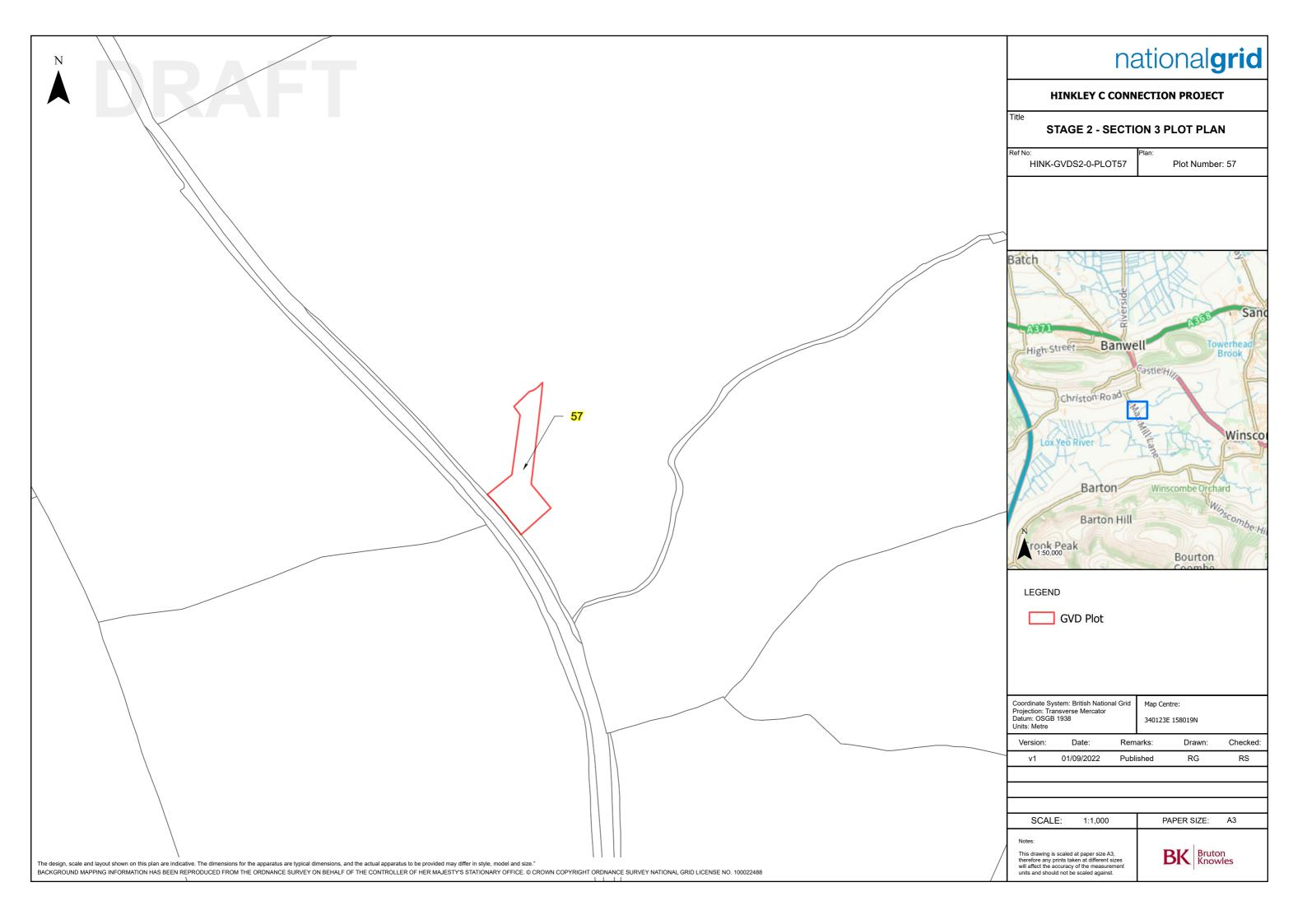
national grid			
HINKLEY C CONN	HINKLEY C CONNECTION PROJECT		
Title STAGE 2 - SECTIO	ON 3 PLOT PLAN		
Ref No: HINK-GVDS2-0-PLOT54	Plan: Plot Number: 54		
ASTON Peak			
LEGEND GVD Plot			
Coordinate System: British National Grid Projection: Transverse Mercator Datum: OSGB 1938 Units: Metre 339780E 157814N			
	arks: Drawn: Checked:		
v1 01/09/2022 Publi	ished RG RS		
SCALE: 1:1,000	PAPER SIZE: A3		
Notes: This drawing is scaled at paper size A3, therefore any prints taken at different sizes will affect the accuracy of the measurement units and should not be scaled against.	BK Bruton Knowles		

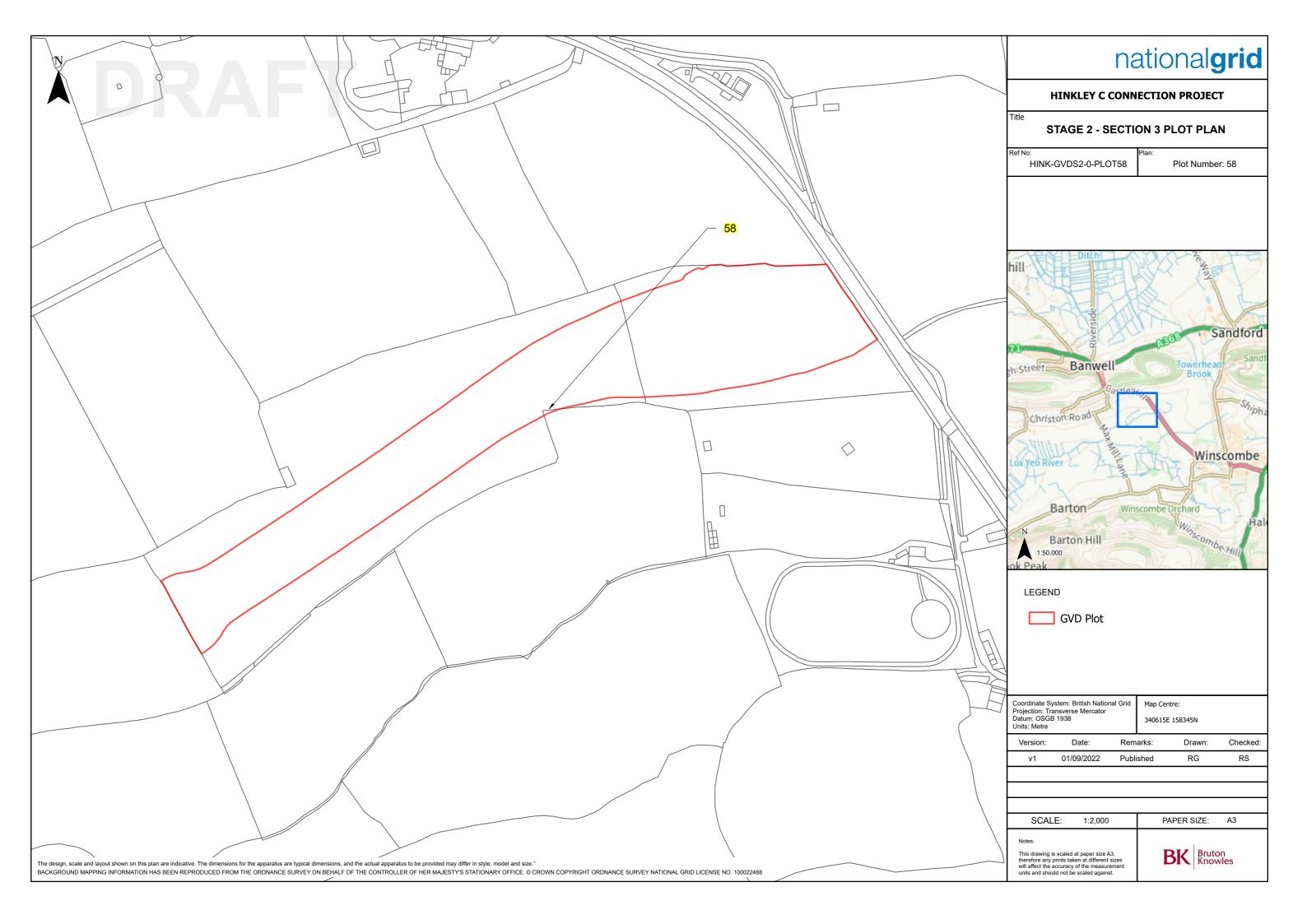


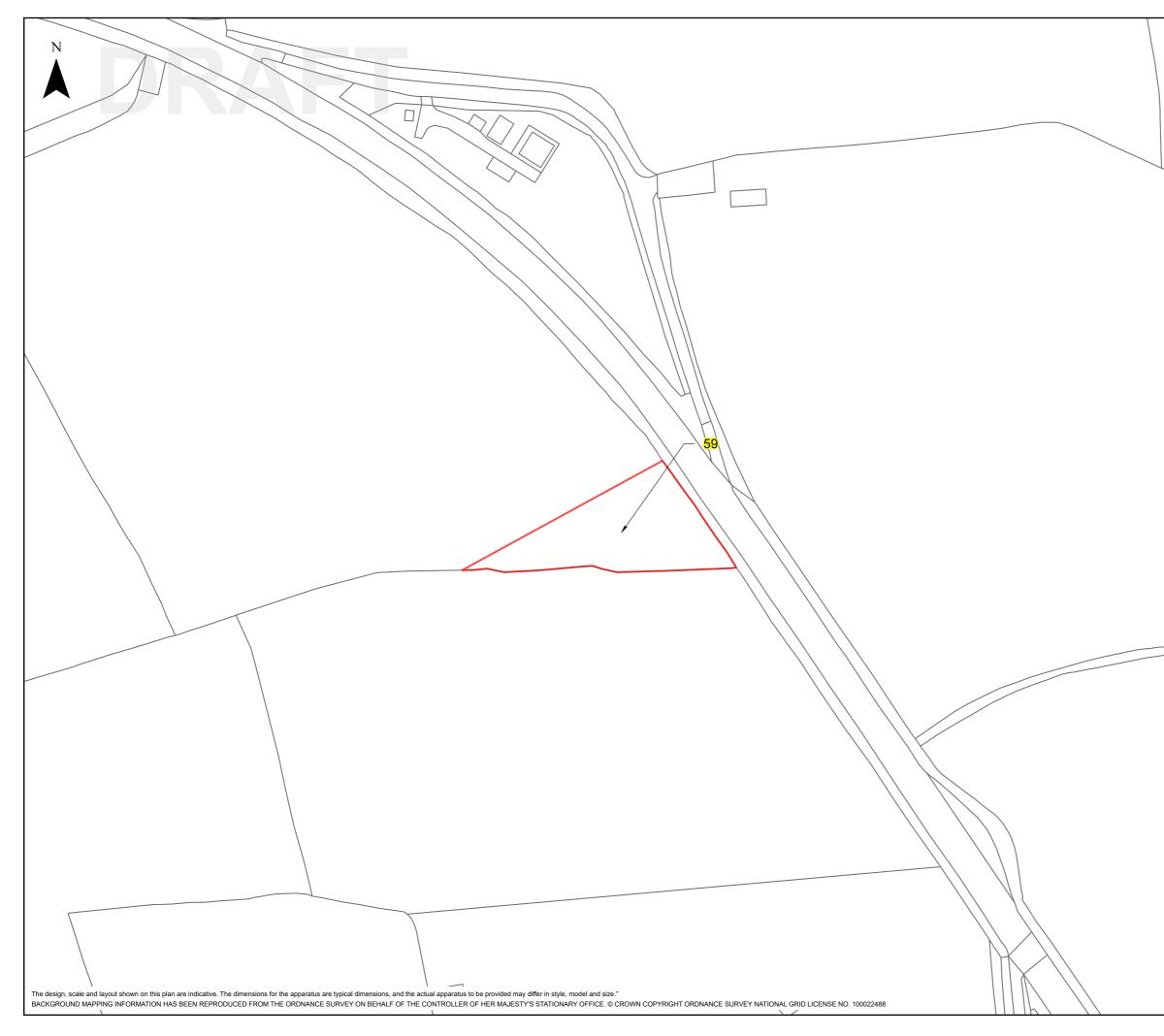
	national grid		
	HINKLEY C CONNECTION PROJECT		
	Title STAGE 2 - SECTION 3 PLOT PLAN		
	Ref No: HINK-GVDS2-0-PLOT55	^{an:} Plot Number: 55	
	Batch	San San	
	High Street Banwel	Brook	
	Christon:Road	Winscombe Orchard	
	Barton Hill	Wijscombe:Hi Bourton	
	LEGEND		
	Projection: Transverse Mercator	Map Centre: 340085E 158032N	
	Version: Date: Remark		
	v1 01/09/2022 Publish	ed RG RS	
_	-		
	SCALE: 1:1,000	PAPER SIZE: A3	
	Notes: This drawing is scaled at paper size A3, therefore any prints taken at different sizes will affect the accuracy of the measurement units and should not be scaled against.	BK Bruton Knowles	



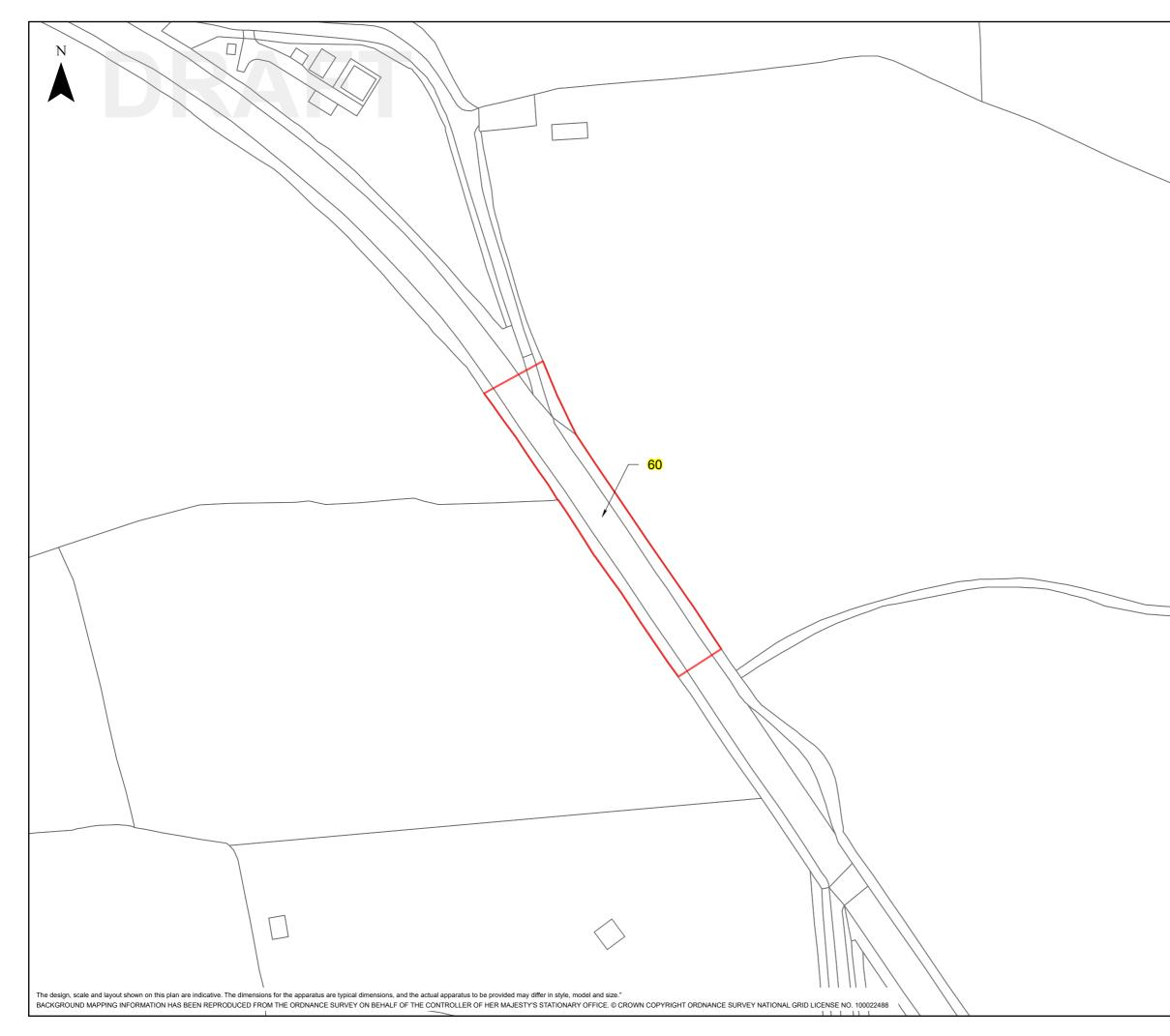
	national grid		
	HINKLEY C CONNECTION PROJECT Title STAGE 2 - SECTION 3 PLOT PLAN		
	Ref No: HINK-GVDS2-0-PLOT56	Plan: Plot Number: 56	
	vershill atch	A S	andf
	AS70	Towerhead	6
	-ingres	PstleiHill	
	Christon:Road	Win	scom
	Lox Yeo River	Winscombe Orchard	Ser Ser
/	N Barton Hill	Winscomb	e:Hill
	LEGEND	Bourton	Rđ
	GVD Plot		
	Coordinate System: British National Grid Projection: Transverse Mercator Datum: OSGB 1938 Units: Metre	Map Centre: 340241E 158142N	
	Version: Date: Rem	arks: Drawn: Che	ecked:
	v1 01/09/2022 Publi	ished RG F	RS
	SCALE: 1:2,000	PAPER SIZE: A3	
	Notes: This drawing is scaled at paper size A3, therefore any prints taken at different sizes will affect the accuracy of the measurement units and should not be scaled against.	BK Bruton Knowles	



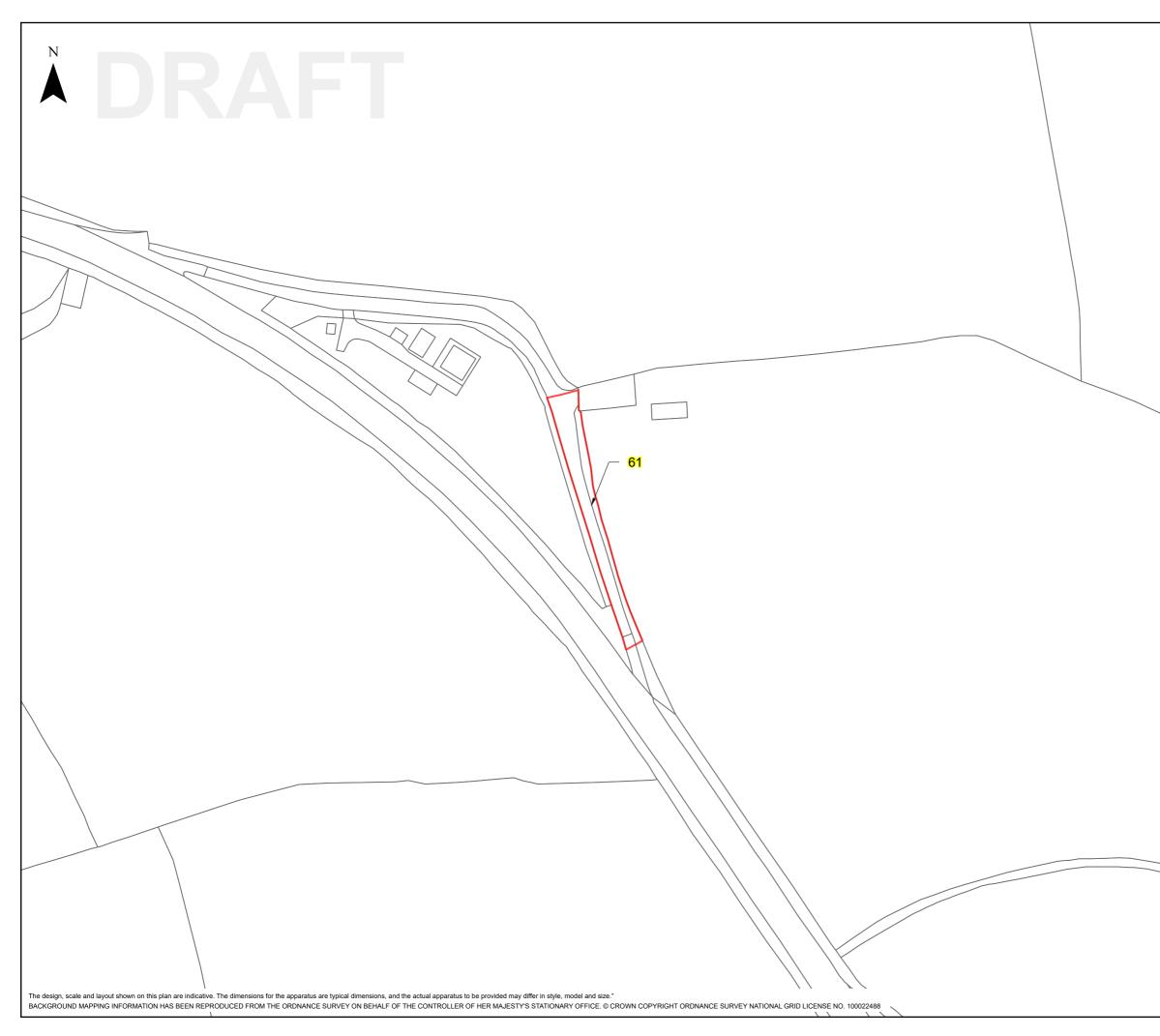




	national grid		
	HINKLEY C CONNECTION PROJECT		
	Title STAGE 2 - SECTION 3 PLOT PLAN		
/	Ref No: HINK-GVDS2-0-PLOT59 Plot Number: 59		
	Il Josef Banwell Street Banwell Christon:Road Minscombe Orchard		
	N Hale O Hale O Hale O Hale O Hale O Hale O		
	LEGEND GVD Plot		
	Coordinate System: British National Grid Projection: Transverse Mercator Datum: OSGB 1938 Units: Metre		
	Version: Date: Remarks: Drawn: Checked:		
	v1 01/09/2022 Published RG RS		
	SCALE: 1:1,000 PAPER SIZE: A3		
	Notes: This drawing is scaled at paper size A3, therefore any prints taken at different sizes will affect the accuracy of the measurement units and should not be scaled against.		



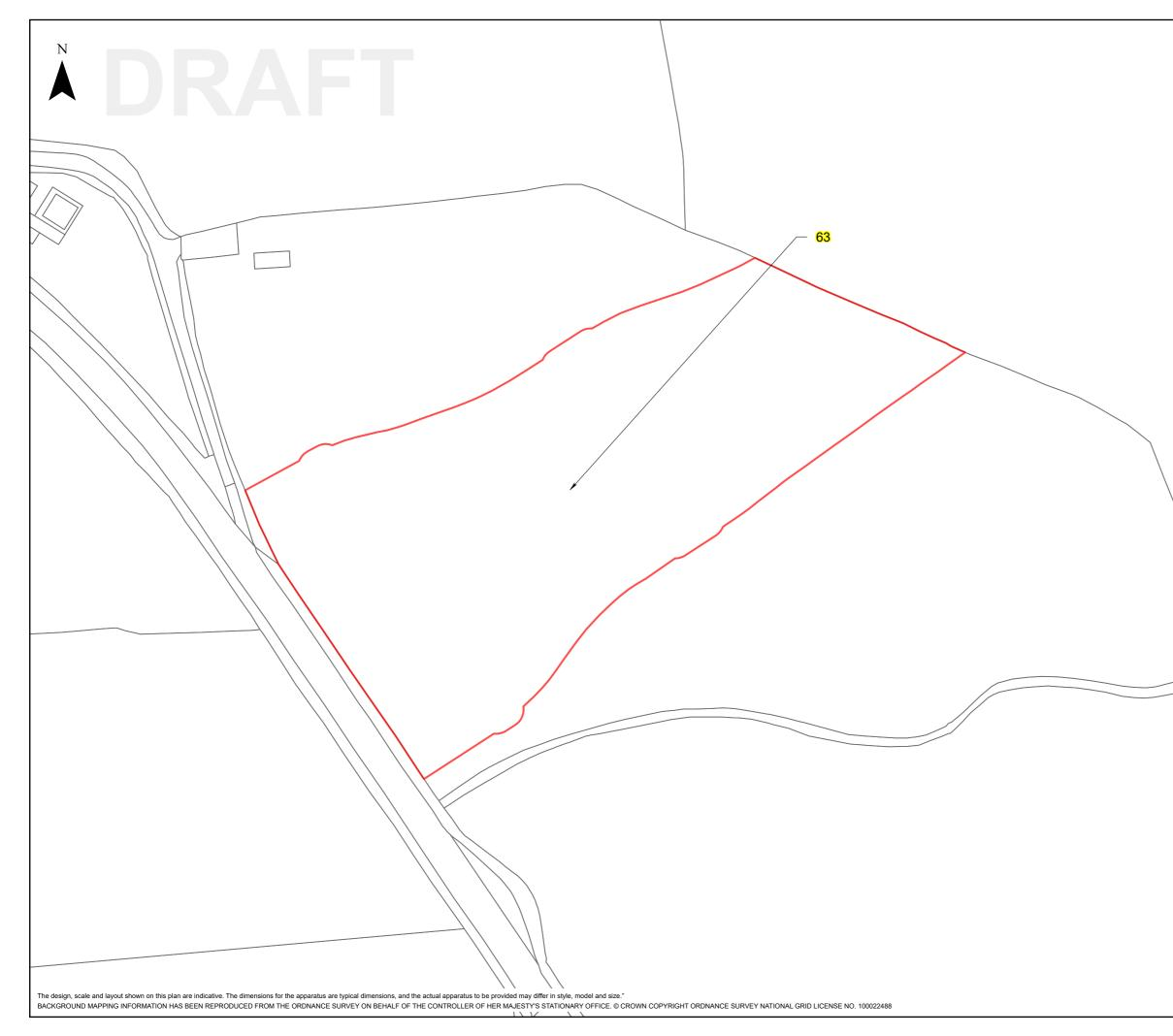
	national grid		
Γ	HINKLEY C CONNECTION PROJECT		
Т	STAGE 2 - SECTI	ON 3 PLOT PLAN	
R	ef No: HINK-GVDS2-0-PLOT60	Plan: Plot Number: 60	
	reet Banwell Christon Road Barton Winsco	Sandford Sandford Sandford Shipham Winscombe Winscombe Hale C	
	LEGEND GVD Plot		
	Coordinate System: British National Grid Map Centre: Projection: Transverse Mercator Datum: OSGB 1938 Units: Metre 340824E 158465N		
		narks: Drawn: Checked:	
	v1 01/09/2022 Publ	ished RG RS	
F	SCALE: 1:1,000	PAPER SIZE: A3	
	Notes: This drawing is scaled at paper size A3, therefore any prints taken at different sizes will affect the accuracy of the measurement units and should not be scaled against.	BK Bruton Knowles	



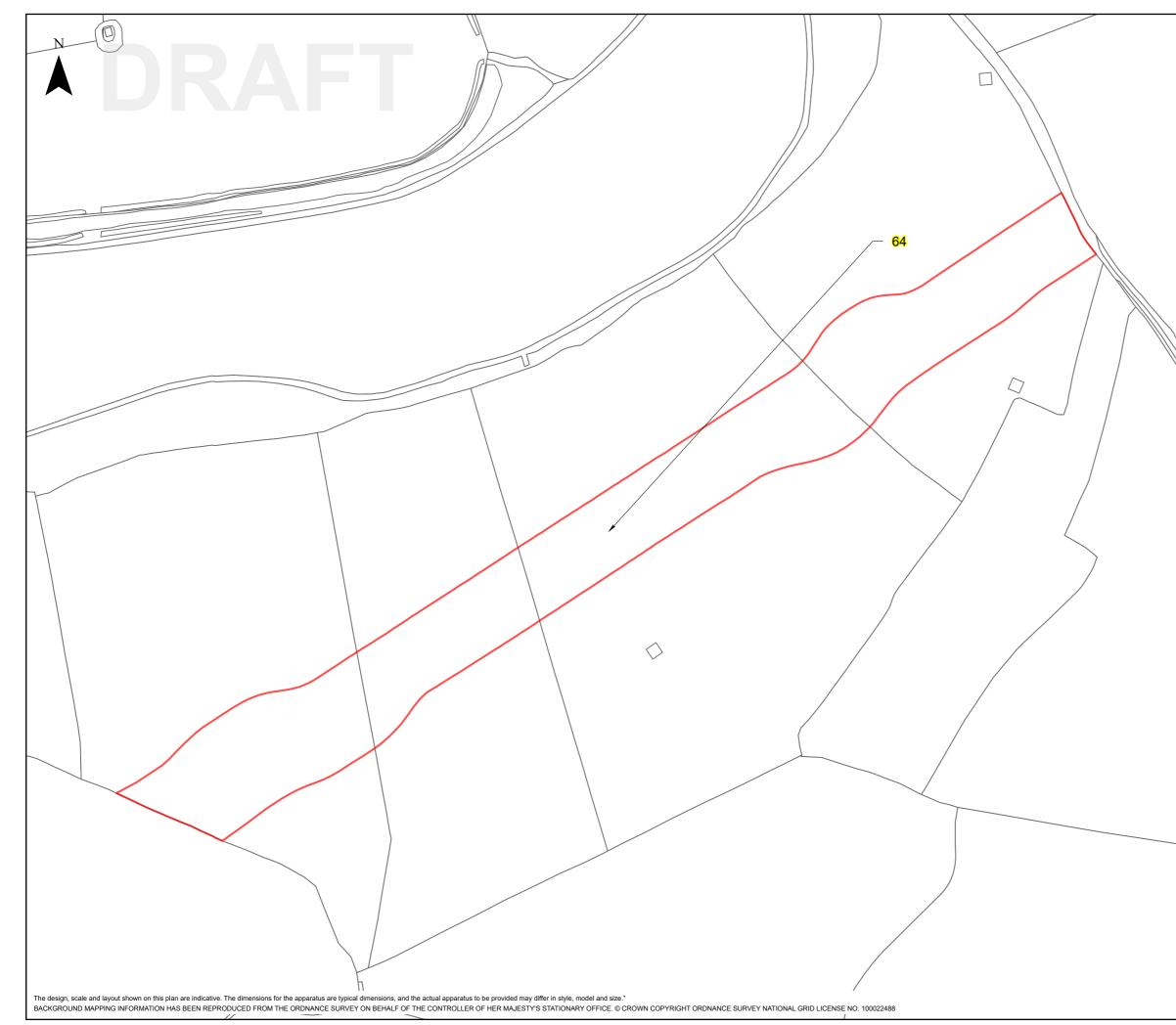
	national grid		
	HINKLEY C CONNECTION PROJECT		
	Title STAGE 2 - SECTION 3 PLOT PLAN		
	Ref No: HINK-GVDS2-0-PLOT61 Plan: Plot Number: 61		
	Blind Ditch June June June June June June June June		
/	Street Banwell Towerhead Sandford		
	Christon:Ro ad		
	Barton Winscombe Orchard Hale O		
	LEGEND GVD Plot		
	Coordinate System: British National Grid Projection: Transverse Mercator Datum: OSGB 1938 Units: Metre		
	Version: Date: Remarks: Drawn: Checked:		
	v1 01/09/2022 Published RG RS		
	SCALE: 1:1,000 PAPER SIZE: A3		
	Notes: This drawing is scaled at paper size A3, therefore any prints taken at different sizes will affect the accuracy of the measurement units and should not be scaled against.		

N DRAFT	
	62 –7
The design, scale and layout shown on this plan are indicative. The dimensions for the apparatus are typical dimensions, and the actual apparatus to be provided may differ in style, model an BACKGROUND MAPPING INFORMATION HAS BEEN REPRODUCED FROM THE ORDNANCE SURVEY ON BEHALF OF THE CONTROLLER OF HER MAJESTY'S STATIONARY OFFIC	nd size." CE. © CROWN COPYRIGHT ORDNANCE SURVEY NATIONAL GRID LICENSE NO. 100022488

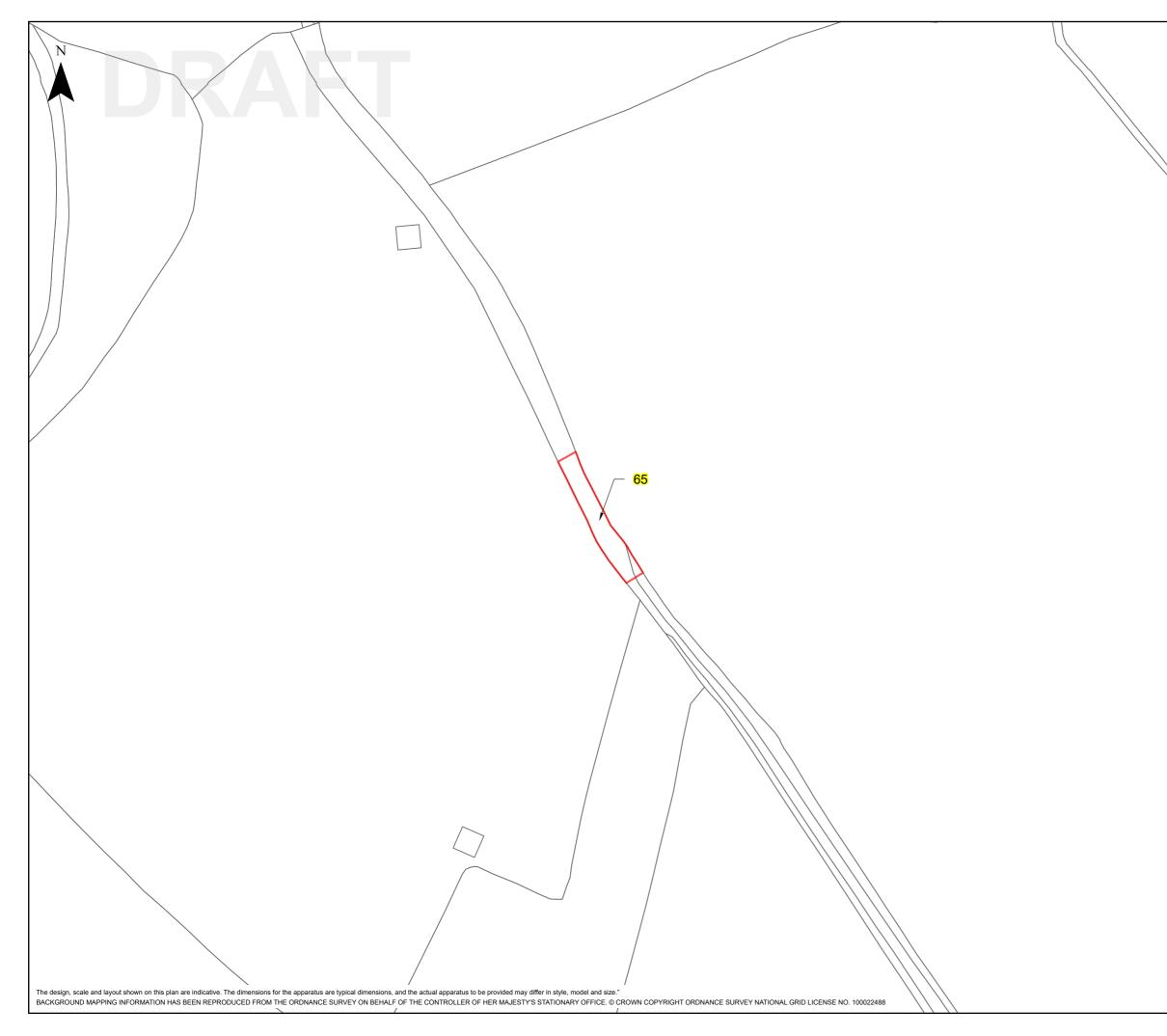
	national grid		
	HINKLEY C CONNECTION PROJECT		
Title STAGE 2 - SECTION 3 PLOT PI		ON 3 PLOT PLAN	N
	Ref No: HINK-GVDS2-0-PLOT62	Plan: Plot Number	:: 62
	treet Banwell Christon Road Yeo River Barton Winscor	Combe Orchard Winscombe : Hill	Iford Sandford
	LEGEND GVD Plot		
	Coordinate System: British National Grid Projection: Transverse Mercator Datum: OSGB 1938 Units: Metre	Map Centre: 340869E 158579N	
	Version: Date: Rem	arks: Drawn:	Checked:
	v1 01/09/2022 Publ	ished RG	RS
	SCALE: 1:1,000	PAPER SIZE:	A3
	SCALE: 1:1,000	I AFLIN OIZE.	/ 10
	This drawing is scaled at paper size A3, therefore any prints taken at different sizes will affect the accuracy of the measurement units and should not be scaled against.	BK Bruto Know	n Ies



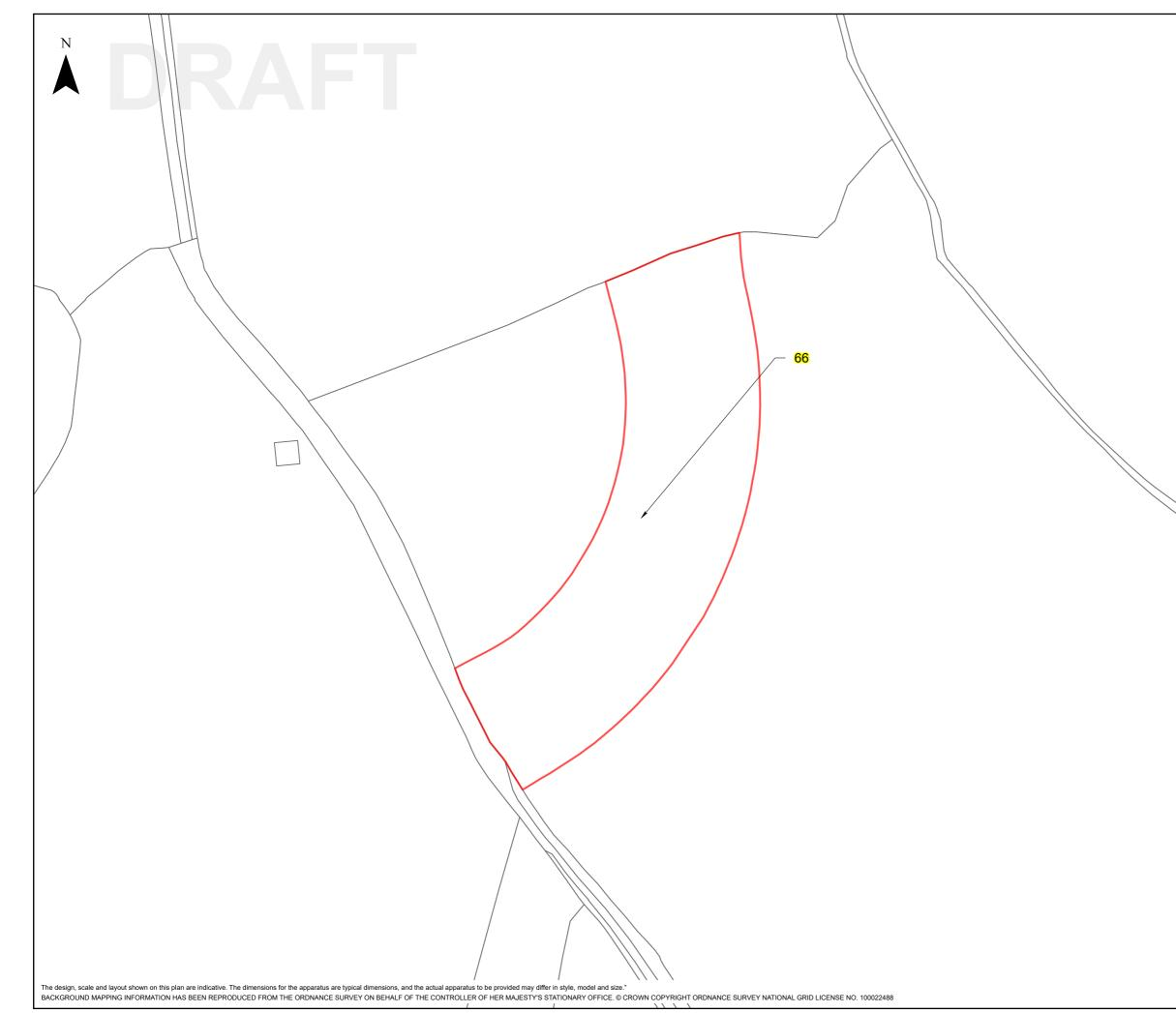
national grid		
HINKLEY C CONNECTION PROJECT		
Title STAGE 2 - SECTION 3 PLOT PLAN		
Ref No: HINK-GVDS2-0-PLOT63 Plan: Plot Number: 63		
Por River		
Barton Winscombe Orchard Hale Co		
LEGEND GVD Plot		
Coordinate System: British National Grid Projection: Transverse Mercator Datum: OSGB 1938 Units: Metre 340906E 158501N		
Version: Date: Remarks: Drawn: Checked:		
v1 01/09/2022 Published RG RS		
SCALE: 1:1,000 PAPER SIZE: A3		
Notes: This drawing is scaled at paper size A3, therefore any prints taken at different sizes will affect the accuracy of the measurement units and should not be scaled against.		



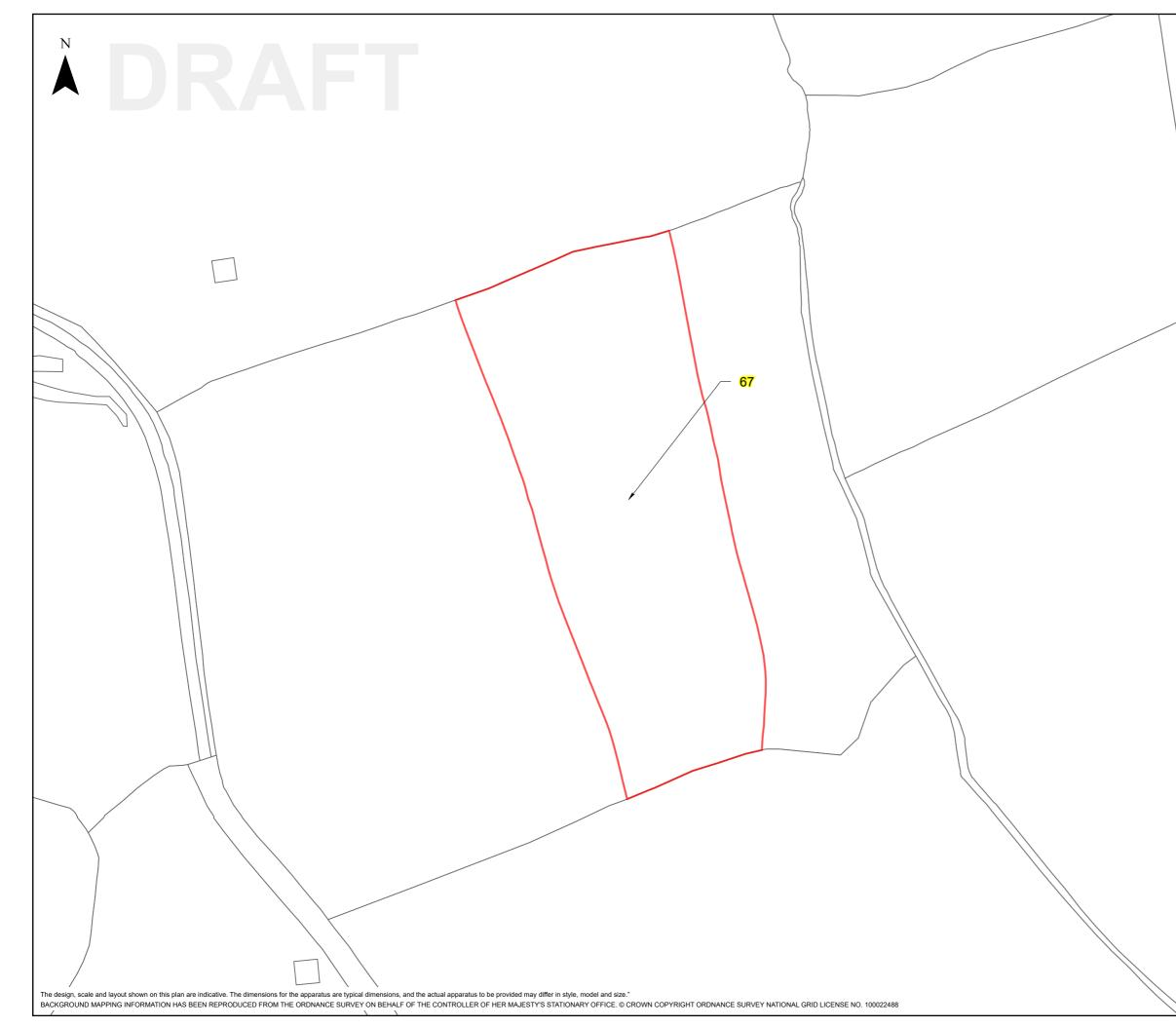
	national grid		
	HINKLEY C CONNECTION PROJECT		
Title STAGE 2 - SECTION 3 PLOT PLAN			
	Ref No: HINK-GVDS2-0-PLOT64 Plot Number: 64		
Towerhead Sandford Winscombe Orchard Winscombe O			
	LEGEND GVD Plot		
	Coordinate System: British National Grid Map Centre: Projection: Transverse Mercator 7 Datum: OSGB 1938 341212E 158721N Units: Metre 341212E 158721N		
	Version: Date: Remarks: Drawn: Checked:		
	v1 01/09/2022 Published RG RS		
	SCALE: 1:2,000 PAPER SIZE: A3		
	Notes: This drawing is scaled at paper size A3, therefore any prints taken at different sizes will affect the accuracy of the measurement units and should not be scaled against.		



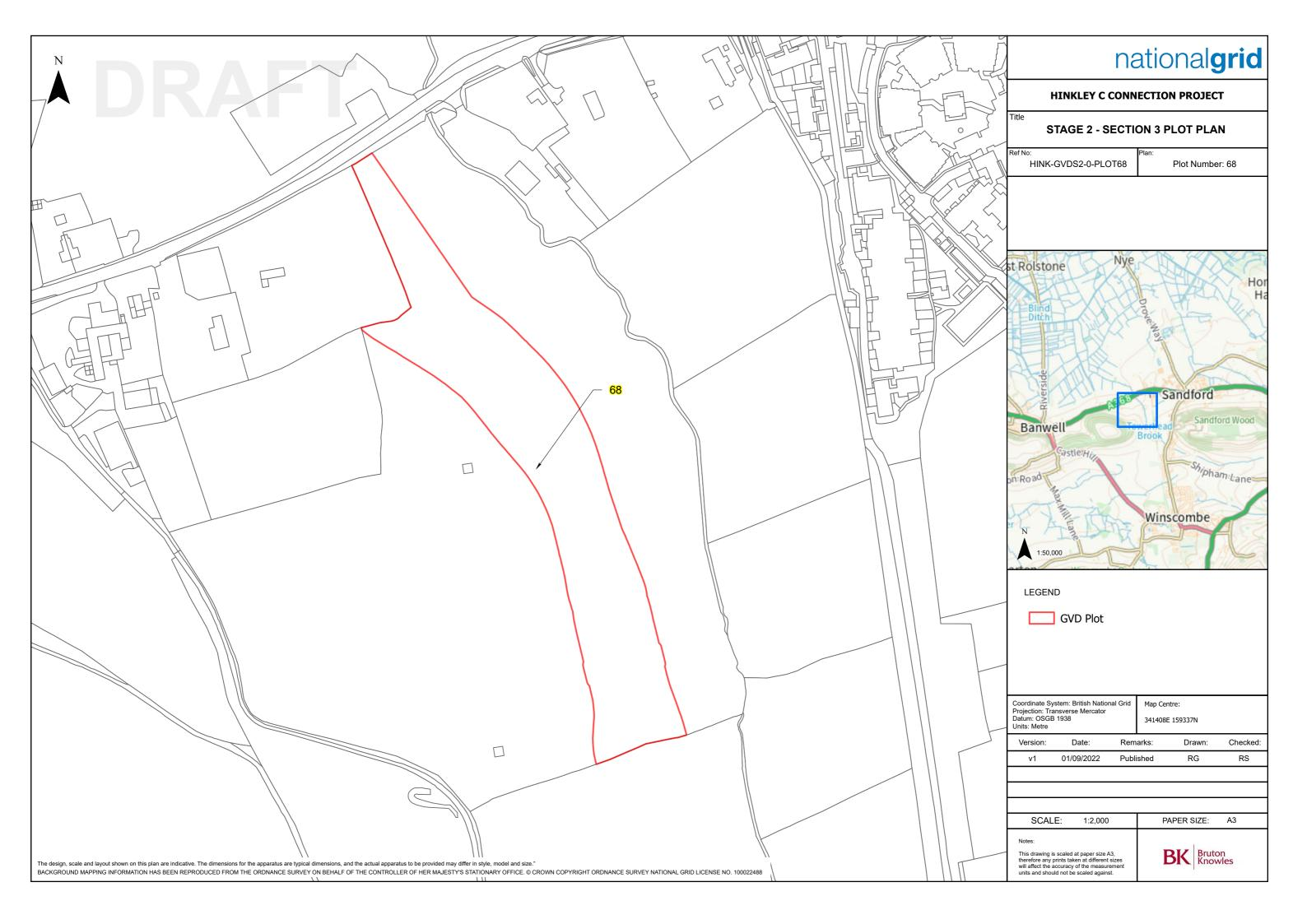
national grid		
HINKLEY C CONNECTION PROJECT		
Title STAGE 2 - SECTION 3 PLOT PLAN		
Ref No: HINK-GVDS2-0-PLOT65	Plan: Plot Number: 65	
Banwell Gastler/// N Barton Winscombe Orcha	Sandford Sandford Wood Shipham:Lane	
LEGEND GVD Plot		
Coordinate System: British National Grid Projection: Transverse Mercator Datum: OSGB 1938 Units: Metre	Map Centre: 341470E 158881N	
Version: Date: Rem	arks: Drawn: Checked:	
v1 01/09/2022 Publi	shed RG RS	
SCALE: 1:1,000	PAPER SIZE: A3	
Notes: This drawing is scaled at paper size A3, therefore any prints taken at different sizes will affect the accuracy of the measurement units and should not be scaled against.	BK Bruton Knowles	

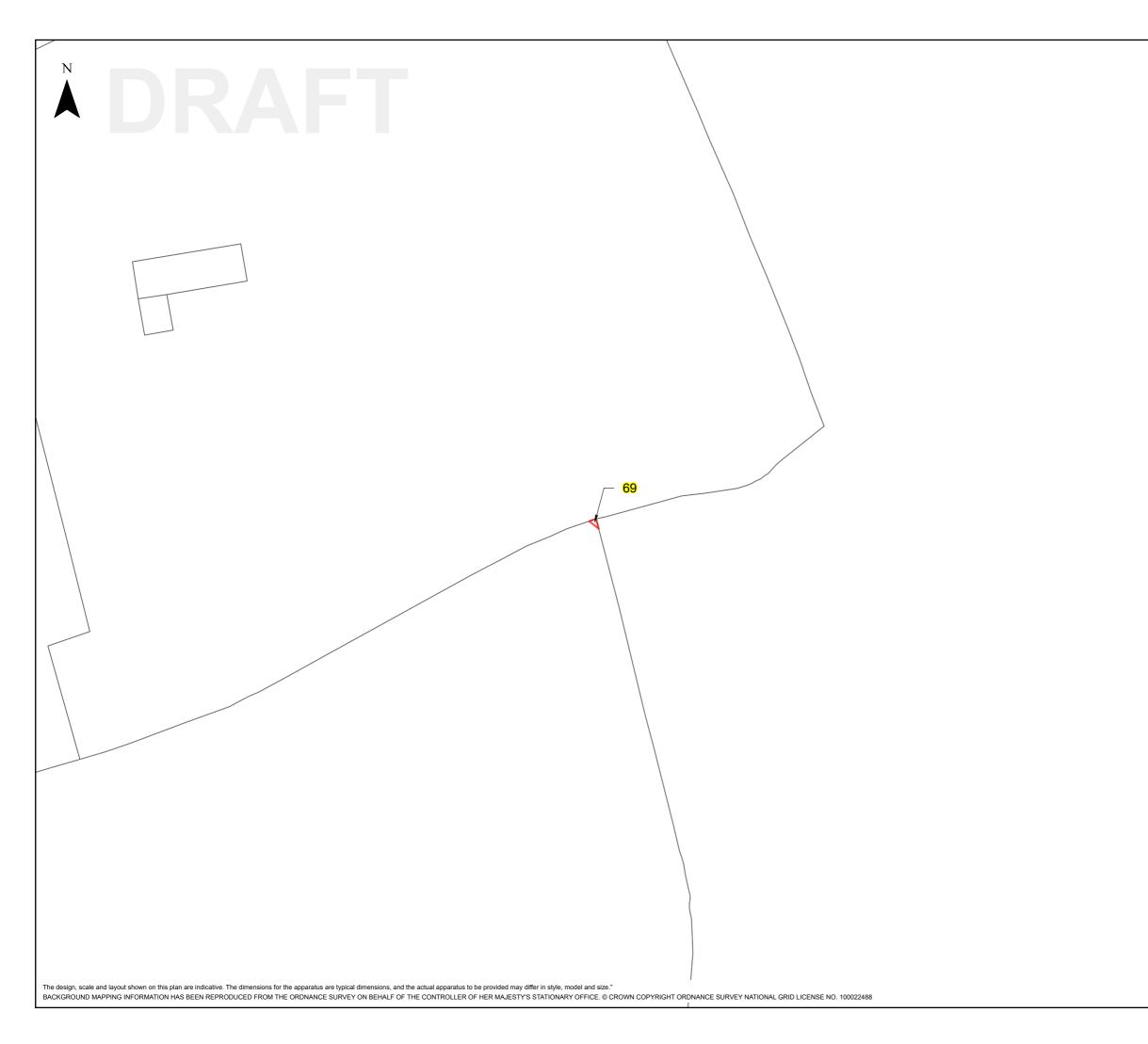


national grid		
HINKLEY C CONNECTION PROJECT		
Title STAGE 2 - SECTIO	ON 3 PLOT PLAN	
Ref No: HINK-GVDS2-0-PLOT66	Plan: Plot Number: 66	
Hone Hal		
Banwell Gastle/Him Road N 1:50,000 Winscombe Orcha	Sandford Wood Shipham:Lane Winscombe Hale Coombe	
LEGEND		
Coordinate System: British National Grid Projection: Transverse Mercator Datum: OSGB 1938 Units: Metre	Map Centre: 341504E 158942N	
Version: Date: Rem		
v1 01/09/2022 Publi	shed RG RS	
SCALE: 1:1,000 Notes: This drawing is scaled at paper size A3, therefore any prints taken at different sizes will affect the accuracy of the measurement units and should not be scaled against.	PAPER SIZE: A3 BK Bruton Knowles	



	ational grid		
	ECTION PROJECT		
	Title STAGE 2 - SECTIO	ON 3 PLOT PLAN	
	Ref No: HINK-GVDS2-0-PLOT67	Plan: Plot Number: 67	
	Blind Ditch Banwell Ro ad	Sandford Sandford Sandford Wood ook	
	N 1:50,000 Winscombe Orchar	d Hale Coombe	
	LEGEND		
	GVD Plot		
	Coordinate System: British National Grid Projection: Transverse Mercator Datum: OSGB 1938 Units: Metre	Map Centre: 341499E 159082N	
	Version: Date: Rema	arks: Drawn: Checked:	
	v1 01/09/2022 Publis	shed RG RS	
	SCALE: 1:1,000	PAPER SIZE: A3	
/	Notes: This drawing is scaled at paper size A3, therefore any prints taken at different sizes will affect the accuracy of the measurement units and should not be scaled against.	BK Bruton Knowles	





national grid			
HINKLEY C CONNECTION PROJECT			
Title STAGE 2 - SECTION 3 PLOT PLAN			
Ref No: HINK-GVDS2-0-PLOT69	Plan: Plot Number: 69		
ast Rolstone Nye Ho Blind Ditch OroceMag Sandford			
Banwell Towerhead Sandford Wood			
ton:Road Winscombe 1:50,000			
LEGEND GVD Plot			
Coordinate System: British National Grid Projection: Transverse Mercator Datum: OSGB 1938 Units: Metre	Map Centre: 341306E 159420N		
	arks: Drawn: Checked:		
v1 01/09/2022 Published RG RS			
SCALE: 1:500	PAPER SIZE: A3		
Notes: This drawing is scaled at paper size A3, therefore any prints taken at different sizes will affect the accuracy of the measurement units and should not be scaled against.	BK Bruton Knowles		

