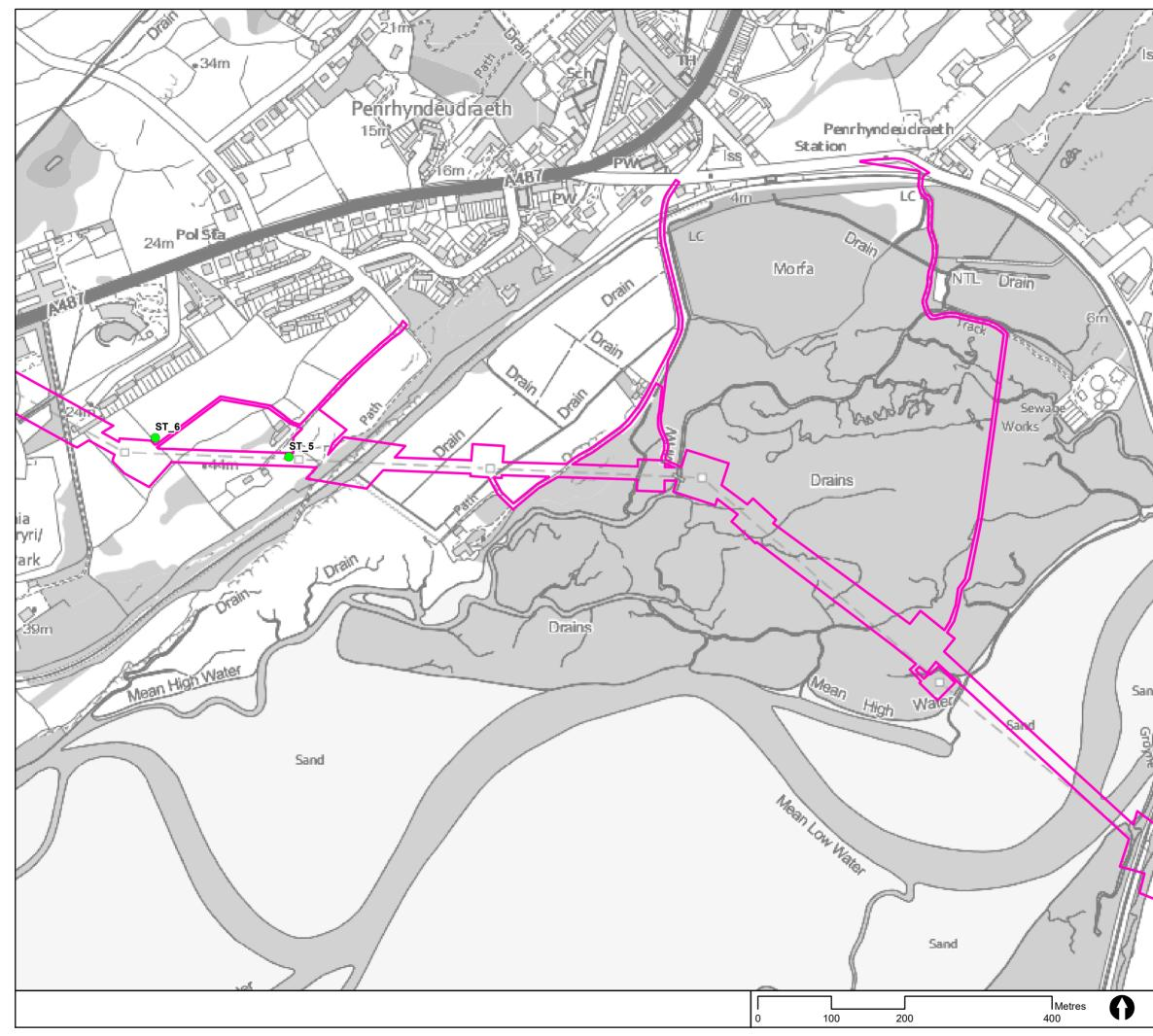
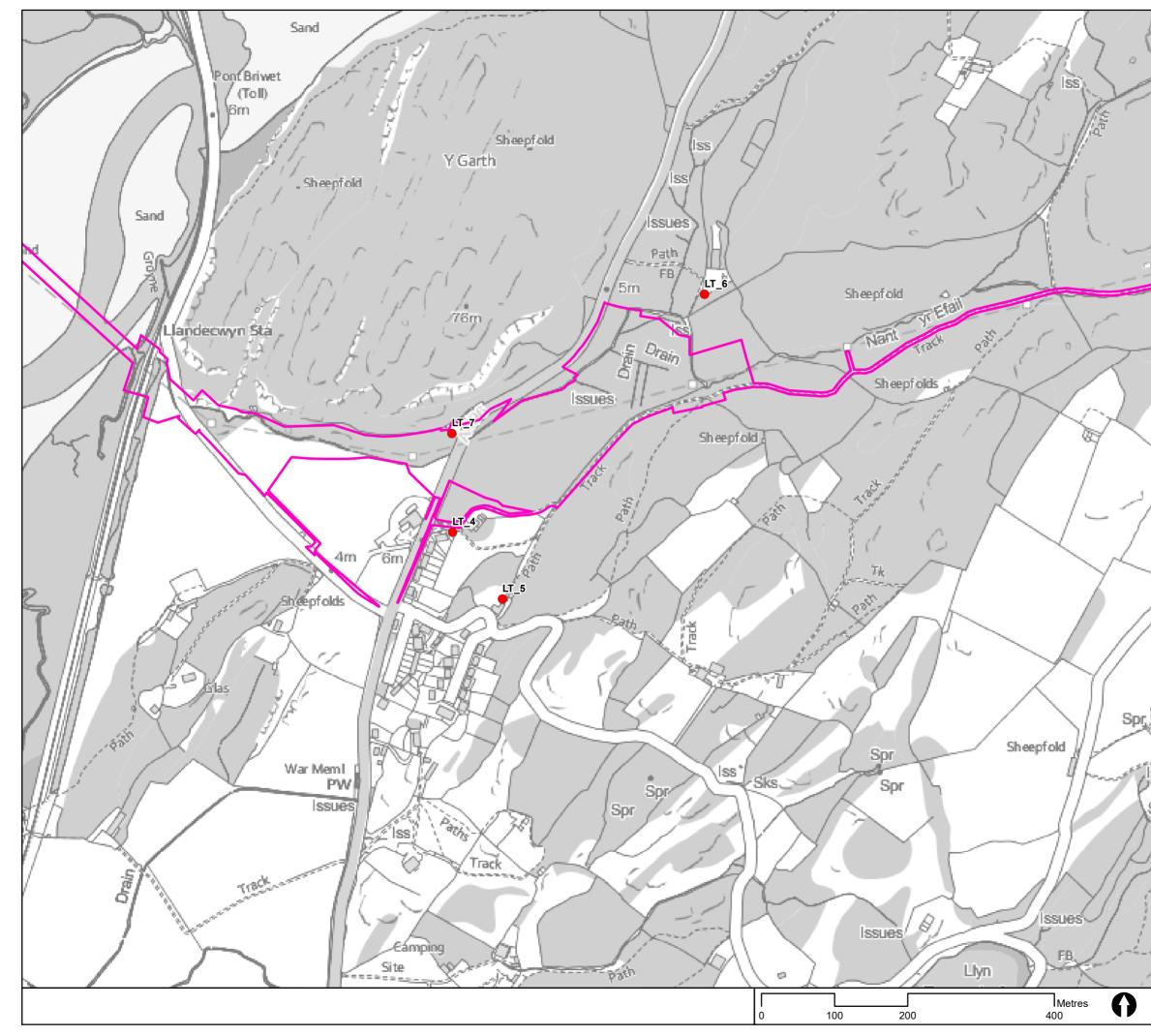


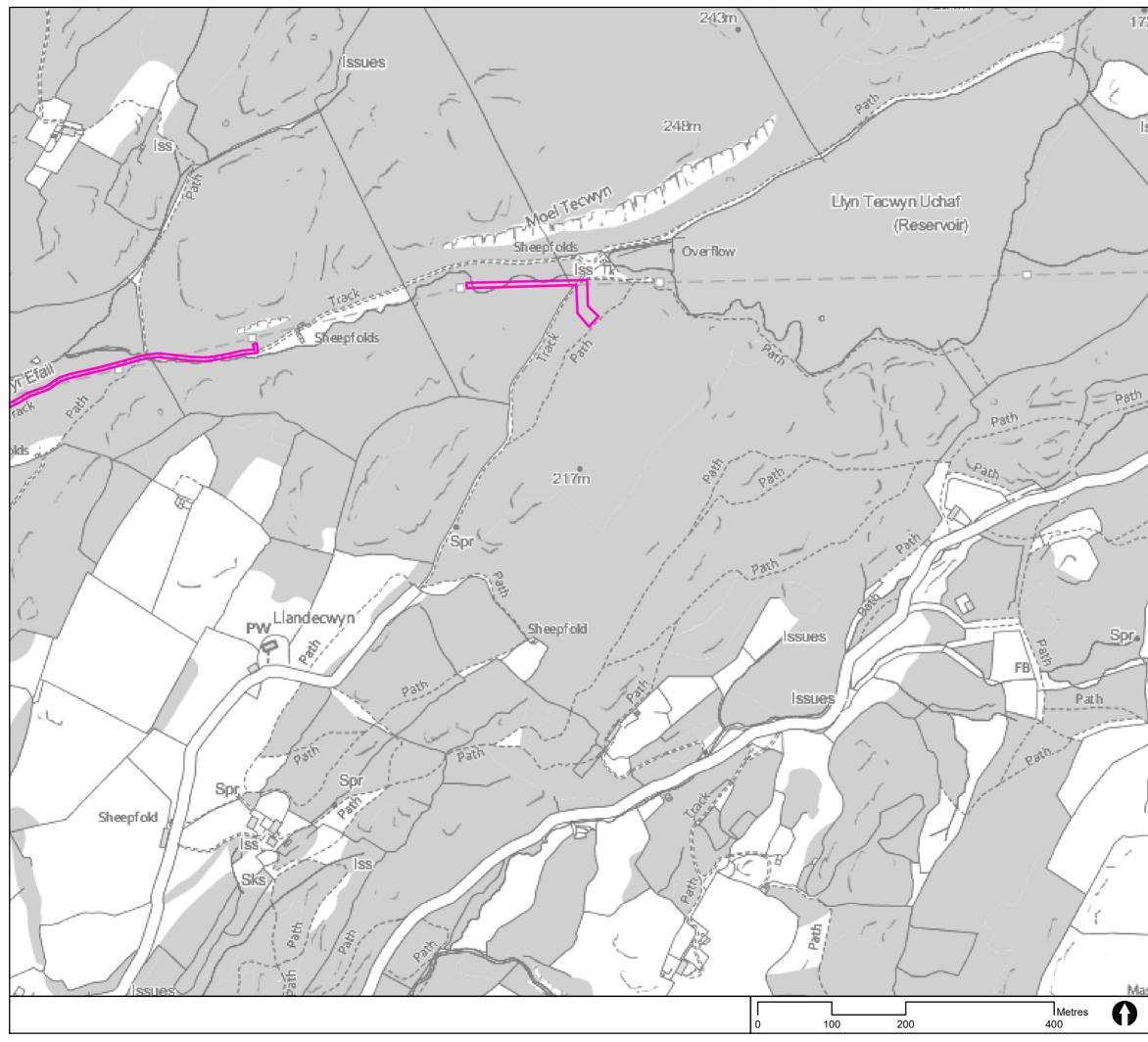
_									
	Overvi	ew							
	Penmo	Tremado	Prente	Primyrodeutra Minflorda 2	Janfrothen		Ded Felinit	Maentwrog	Coch Uan Efestinic Bo Gellilydan
_	Morfa Bychar	Borth-y	Gëst Portr	teirion Tolsarnau Ynys	3 4				thm Fransfreydd
ļ	Leg	end							
			Site Bo	oundary					
	•)	Long 1	ferm Rec	eptor	Loc	cati	on	
	•		Short ⁻	Term Re	ceptor	Lo	cat	ion	
1									
/									
1									
6									
Ş									
	Service	Layer	Credits: ©	OpenStreetM	ap (and) o	contri	buto	rs, CC-E	3Y-SA
	02	Eor info	rmation		AH	MVE	м	KT	05/02/2020
l	02		rmation		AH	BL		KT	03/10/2019
Å	Rev	Descript			Cre'd	Chk'd	ł	App'd	Date
L.	Master Sch			tion	al,	g	ri	id	
All N	- Scheme Na		-		-				
			npact P	Provision	(VIP)	Sno	owo	donia	Project
	Ba	seli		Figure bise Mo Sheet	onito 1 of 4				
	Created by J. Murra		ite: 5/02/2020	Checked by: M. Van Der Merwe	Date: 05/02/20	020		omos	Date: 05/02/2020
	Developmen	·	cument Type:	Scale:	Format:		Shee		Rev:
	C. Carr National	- Grid Doo	cument Numl	1:5,000 ber:	A3		1 of	4	02
			Number						
	FEED Do	cument	NUTIDEľ:						



L	Overvi	ew								
3	Penmo	rfa Tre	nadog Porthmade	Y	Garreg Martinetor	Janfrothen		Ded Felimin	Maentwrog	Gelliydan
	A State State			~	Talsarnau Ynys					Um Irowstynydd Trawsfyn
	Leg	en	d							
			Sit	te B	oundary					
	•		Lo	ng T	Ferm Rec	eptor	Loc	cati	on	
Ş		•	Sh	nort ⁻	Term Red	ceptor	Lo	cat	ion	
and the second s										
1										
1										
100 m										
100 Mar.										
2										
	Service	Laye	er Cred	lits: ©	OpenStreetMa	ap (and) o	contri	buto	rs, CC-E	3Y-SA
1		1				1	1			
\mathbf{F}	02	For i	nformati	ion		AH	MVE	DM	кт	05/02/2020
ł	01	<u> </u>	nformati			AH	BL		кт	03/10/2019
ţ	Rev	Desc	ription			Cre'd	Chk'o	ł	App'd	Date
			na	at	ion	al	g	ri	id	
	Master Sch	neme N	lo:	Sub-So	cheme No:	Site:				
	Scheme Na Visu		Impa	act F	Provision	(VIP)	Sno	SWC	donia	Project
ľ	Document	Title:			Figure	11	1			
1	Ba	se	line	e No	Figure bise Mo Sheet 2	onito		g L	_oca	tions
ľ			_		1	-				
ſ	Created by J. Murra		Date: 05/02/2	2020	Checked by: M. Van Der Merwe	Date: 05/02/20)20		oved by:	Date: 05/02/2020
	Created by J. Murra Developmen C. Carr	у	05/02/2		M. Van Der Merwe Scale:	05/02/20)20	K. T Shee	omos t(s):	
	J. Murra	y it Eng:	05/02/2 Documer -	nt Type:	M. Van Der Merwe Scale: 1:5,000	05/02/20)20	К. Т	omos t(s):	05/02/2020 Rev:
	J. Murra Developmen C. Carr	y _{it Eng:} Grid [05/02/2 Documer - Documer	nt Type: nt Numl	M. Van Der Merwe Scale: 1:5,000	05/02/20	020	K. T Shee	omos t(s):	05/02/2020 Rev:



ľ	Overvi	ew								
1 10 1	Permit	orfa Tree	madog Porthmadi rth-y-Gést	Y	sy Carre un to the Carre	Llanfrothen		oed Felini	Maentwrog	Cool II Un Festive Gelliydan Un Knestewae Trawster
	Leg	en	d							
			Si	te B	oundary					
1	 Long Term Receptor Location 									
	•		Sh	nort ⁻	Term Re	ceptor	r Lo	cat	ion	
/										
/										
100	Service Layer Credits: © OpenStreetMap (and) contributors, CC-BY-SA									
									1	
	02	For	nformat	ion		AH	MVI	м	кт	05/02/2020
	01	<u> </u>	nformati			AH	BL	5111	кт	03/10/2019
	Rev	Des	ription			Cre'd	Chk'	d	App'd	Date
N 10 11 11	national grid									
100 10 1	Master Sch	neme I	No:	Sub-So	cheme No:	Site:				
101	Scheme Na		Impa	act F	Provision	(VIP)	Sn	owo	donia	a Project
	Document	Title:								
11	Figure 14.1 Baseline Noise Monitoring Locations Sheet 3 of 4									
	Created by J. Murra		Date: 05/02/2	2020	Checked by: M. Van Der Merw	Date: 05/02/2	020		oved by: omos	Date: 05/02/2020
	Developmen C. Carr	-			Scale:	Format:		Shee	t(s):	Rev: 02
	National	Grid I	⁻ Docume	nt Numl	1:5,000 ber:	A3		3 0	14	02
	FEED Do	cum	ent Num	ber:						



2	Overview							
2 1 22	Pentors Pentors Temmalog Porthmadog Po							
~	Legend							
	Site Boundary							
	Long Term Receptor Location							
/	 Short Term Receptor Location 							
_								
1								
A A								
1								
100								
-								
	Service Layer Credits: © OpenStreetMap (and) contributors, CC-BY-SA							
	02 For information AH MVDM KT 05/02/2020							
-	01 For information AH BL KT 03/10/2019 Rev Description Cre'd Chk'd App'd Date							
	Master Scheme No: - Sub-Scheme No: - Site: 							
	Scheme Name: Visual Impact Provision (VIP) Snowdonia Project							
	Document Title: Figure 14.1 Baseline Noise Monitoring Locations Sheet 4 of 4							
	Created by: Date: Checked by: Date: Approved by: Date: J. Murray 05/02/2020 M. Van Der Merwei 05/02/2020 K. Tomos 05/02/2020							
	J. Murray 05/02/2020 M. Van Der Merwe 05/02/2020 K. Tomos 05/02/2020 Development Eng: Document Type: Scale: Format: Sheet(s): Rev: C. Carr - 1:5,000 A3 4 of 4 02							
c+	National Grid Document Number:							
- 6	FEED Document Number:							