Volume II: Figures

Part 19 of 27:

Figures 13.9.57 - 13.9.61 - Wireline Visualisations





OS reference: 589360E 225941N
AOD: 59.7 m
Direction of view: 75°
Nearest structure: 1.6 km

Field of view (cylindrical projection): 90° (horizontal) x 27° (vertical)
Image enlargement factor: 96%
Paper size: 841 x 297 mm (half A1)
Correct printed image size: 820 x 250 mm

Camera: NIKON D750
Lens: 50mm Fixed Focal Length
Camera height: 1.5 m (above AOD)

Photography Date: 01/03/2023 Photography Time: 09:35





Direction of view: 75°

Nearest structure: 1.6 km

589360E 225941N

Image enlargement factor: Paper size: Correct printed image size:

Field of view (cylindrical projection): 90° (horizontal) x 27° (vertical) 841 x 297 mm (half A1) 820 x 250 mm `

NIKON D750 50mm Fixed Focal Length Camera height: 1.5 m (above AOD)

Photography Date: 01/03/2023 Photography Time: 09:35



Direction of view: 165°
Nearest structure: 1.6 km

Field of view (cylindrical projection): 90° (horizontal) x 27° (vertical) lmage enlargement factor: 96% Paper size: 841 x 297 mm (half A1) Correct printed image size: 820 x 250 mm

Camera: NIKON D750
Lens: 50mm Fixed Focal Length
Camera height: 1.5 m (above AOD)

Photography Date: 01/03/2023 Photography Time: 09:35





589360E 225941N Direction of view: 165°

Nearest structure: 1.6 km

Image enlargement factor: Paper size:

Field of view (cylindrical projection): 90° (horizontal) x 27° (vertical) 841 x 297 mm (half A1) 820 x 250 mm Correct printed image size:

NIKON D750 50mm Fixed Focal Length Camera height: 1.5 m (above AOD)

Photography Date: 01/03/2023 Photography Time: 09:35




OS reference: 591753E 225437N
AOD: 46.4 m
Direction of view: 45°
Nearest structure: 0.2 km

Field of view (cylindrical projection): 90° (horizontal) x 27° (vertical) lmage enlargement factor: 96%
Paper size: 841 x 297 mm (half A1)
Correct printed image size: 820 x 250 mm

Camera: NIKON D750
Lens: 50mm Fixed Focal Length
Camera height: 1.5 m (above AOD)

Photography Date: 06/12/2023 Photography Time: 14:30

Norwich to Tilbury Figure No: 13.9.58a Viewpoint 4.11: Aldham





591753E 225437N AOD: Direction of view: 45°

Nearest structure: 0.2 km

Image enlargement factor: Paper size:

Correct printed image size:

Field of view (cylindrical projection): 90° (horizontal) x 27° (vertical) 841 x 297 mm (half A1) 820 x 250 mm `

NIKON D750 50mm Fixed Focal Length Camera height: 1.5 m (above AOD)

Photography Date: 06/12/2023 Photography Time: 14:30





OS reference: 591753E 225437N
AOD: 46.4 m
Direction of view: 135°
Nearest structure: 0.2 km

Field of view (cylindrical projection): 90° (horizontal) x 27° (vertical) Image enlargement factor: 96%
Paper size: 841 x 297 mm (half A1)
Correct printed image size: 820 x 250 mm

Camera: NIKON D750
Lens: 50mm Fixed Focal Length
Camera height: 1.5 m (above AOD)

Photography Date: 06/12/2023 Photography Time: 14:30

Norwich to Tilbury Figure No: 13.9.58c Viewpoint 4.11: Aldham





591753E 225437N Direction of view: 135°

Nearest structure: 0.2 km

Field of view (cylindrical projection): 90° (horizontal) x 27° (vertical) Image enlargement factor: 841 x 297 mm (half A1) Paper size: 820 x 250 mm `

Correct printed image size:

Camera: NIKON D750
Lens: 50mm Fixed Focal Length
Camera height: 1.5 m (above AOD)

Photography Date: 06/12/2023 Photography Time: 14:30

Type 4 photowirelines have been produced in accordance with the Landscape Institute's Technical Guidance Note 06/19 - Visual Representation of Development Proposals. Wireline overlay images have been aligned with the baseline photography using a Digital Terrain Model (DTM) created from LiDAR 2m height data. The DTM overlay shows the topography as a series of line markings in white.

The Project is shown in blue to clearly illustrate the scale, form and extent of development, and to help differentiate between the Project and existing electricity infrastructure. The photowirelines do not account for screening or filtering of views towards the Project by existing buildings and / or vegetation in baseline views.

Norwich to Tilbury Figure No: 13.9.58d Viewpoint 4.11: Aldham





OS reference: 591753E 225437N
AOD: 46.4 m
Direction of view: 225°
Nearest structure: 0.2 km

Field of view (cylindrical projection): 90° (horizontal) x 27° (vertical) Image enlargement factor: 96%
Paper size: 841 x 297 mm (half A1)
Correct printed image size: 820 x 250 mm

Camera: NIKON D750
Lens: 50mm Fixed Focal Length
Camera height: 1.5 m (above AOD)

Photography Date: 06/12/2023 Photography Time: 14:30





591753E 225437N Direction of view: 225°
Nearest structure: 0.2 km

Image enlargement factor:

Field of view (cylindrical projection): 90° (horizontal) x 27° (vertical) 841 x 297 mm (half A1) Correct printed image size: 820 x 250 mm `

NIKON D750 Lens: 50mm Fixed Focal Length Camera height: 1.5 m (above AOD) Photography Date: 06/12/2023 Photography Time: 14:30



Direction of view: 225°
Nearest structure: 1.1 km

Field of view (cylindrical projection): 90° (horizontal) x 27° (vertical)
Image enlargement factor: 96%
Paper size: 841 x 297 mm (half A1)
Correct printed image size: 820 x 250 mm

Camera: NIKON D750
Lens: 50mm Fixed Focal Length
Camera height: 1.5 m (above AOD)

Photography Date: 06/12/2023 Photography Time: 15:22



Direction of view: 225°

Nearest structure: 1.1 km

Correct printed image size:

Field of view (cylindrical projection): 90° (horizontal) x 27° (vertical) 841 x 297 mm (half A1)

820 x 250 mm `

NIKON D750 50mm Fixed Focal Length Camera height: 1.5 m (above AOD)

Photography Date: 06/12/2023 Photography Time: 15:22



OS reference: 590874E 223576N
AOD: 39.8 m
Direction of view: 315°
Nearest structure: 1.1 km

Field of view (cylindrical projection): 90° (horizontal) x 27° (vertical) Image enlargement factor: 96%
Paper size: 841 x 297 mm (half A1)
Correct printed image size: 820 x 250 mm

Camera: NIKON D750
Lens: 50mm Fixed Focal Length
Camera height: 1.5 m (above AOD)

Photography Date: 06/12/2023 Photography Time: 15:22



39.8 m Direction of view: 315°

Nearest structure: 1.1 km

Correct printed image size:

Field of view (cylindrical projection): 90° (horizontal) x 27° (vertical) 841 x 297 mm (half A1) 820 x 250 mm

NIKON D750 Lens: 50mm Fixed Focal Length Camera height: 1.5 m (above AOD) Photography Date: 06/12/2023 Photography Time: 15:22



OS reference: 590874E 223576N
AOD: 39.8 m
Direction of view: 45°
Nearest structure: 1.1 km

Field of view (cylindrical projection): 90° (horizontal) x 27° (vertical)
Image enlargement factor: 96%
Paper size: 841 x 297 mm (half A1)
Correct printed image size: 820 x 250 mm

Camera: NIKON D750
Lens: 50mm Fixed Focal Length
Camera height: 1.5 m (above AOD)

Photography Date: 06/12/2023 Photography Time: 15:22

Norwich to Tilbury Figure No: 13.9.59e Viewpoint 4.12: Marks Tey





Direction of view: 45°

Nearest structure: 1.1 km

Image enlargement factor:

Correct printed image size:

Field of view (cylindrical projection): 90° (horizontal) x 27° (vertical) 841 x 297 mm (half A1) Paper size:

820 x 250 mm

NIKON D750 Lens: 50mm Fixed Focal Length Camera height: 1.5 m (above AOD) Photography Date: 06/12/2023 Photography Time: 15:22



OS reference: 593582E 231541N AOD: 65.1 m Direction of view: 135°
Nearest structure: 2.0 km

Field of view (cylindrical projection): 90° (horizontal) x 27° (vertical) Image enlargement factor: 96%
Paper size: 841 x 297 mm (half A1)
Correct printed image size: 820 x 250 mm

Camera: NIKON D750
Lens: 50mm Fixed Focal Length
Camera height: 1.5 m (above AOD)

Photography Date: 05/04/2023 Photography Time: 12:53





593582E 231541N 65.1 m Direction of view: 135°

Nearest structure: 2.0 km

Image enlargement factor: Paper size:

Field of view (cylindrical projection): 90° (horizontal) x 27° (vertical) 841 x 297 mm (half A1) 820 x 250 mm Correct printed image size:

NIKON D750 50mm Fixed Focal Length Camera height: 1.5 m (above AOD)

Photography Date: 05/04/2023 Photography Time: 12:53





OS reference: 593582E 231541N
AOD: 65.1 m
Direction of view: 225°
Nearest structure: 2.0 km

Field of view (cylindrical projection): 90° (horizontal) x 27° (vertical) lmage enlargement factor: 96%
Paper size: 841 x 297 mm (half A1)
Correct printed image size: 820 x 250 mm

Camera: NIKON D750 Photography Date: 05/04/2023
Lens: 50mm Fixed Focal Length
Camera height: 1.5 m (above AOD)





593582E 231541N 65.1 m Direction of view: 225°

Nearest structure: 2.0 km

Image enlargement factor:

Field of view (cylindrical projection): 90° (horizontal) x 27° (vertical) 841 x 297 mm (half A1) Correct printed image size: 820 x 250 mm `

NIKON D750 50mm Fixed Focal Length Camera height: 1.5 m (above AOD)

Photography Date: 05/04/2023 Photography Time: 12:53



OS reference: 594135E 229217N
AOD: 47.2 m
Direction of view: 45°
Nearest structure: 0.3 km

Field of view (cylindrical projection): 90° (horizontal) x 27° (vertical)
Image enlargement factor: 96%
Paper size: 841 x 297 mm (half A1)
Correct printed image size: 820 x 250 mm

Camera: NIKON D750
Lens: 50mm Fixed Focal Length
Camera height: 1.5 m (above AOD)

Photography Date: 05/04/2023 Photography Time: 14:19

Norwich to Tilbury Figure No: 13.9.61a Viewpoint 4.14: Fordham Road





AOD: 47.2 m Direction of view: 45°

Nearest structure: 0.3 km

Paper size:

Correct printed image size:

Field of view (cylindrical projection): 90° (horizontal) x 27° (vertical) Image enlargement factor: 841 x 297 mm (half A1) 820 x 250 mm `

NIKON D750 Lens: 50mm Fixed Focal Length Camera height: 1.5 m (above AOD) Photography Date: 05/04/2023 Photography Time: 14:19

Type 4 photowirelines have been produced in accordance with the Landscape Institute's Technical Guidance Note 06/19 - Visual Representation of Development Proposals. Wireline overlay images have been aligned with the baseline photography using a Digital Terrain Model (DTM) created from LiDAR 2m height data. The DTM overlay shows the topography as a series of line markings in white.

The Project is shown in blue to clearly illustrate the scale, form and extent of development, and to help differentiate between the Project and existing electricity infrastructure. The photowirelines do not account for screening or filtering of views towards the Project by existing buildings and / or vegetation in baseline views.

Norwich to Tilbury Figure No: 13.9.61b Viewpoint 4.14: Fordham Road



Direction of view: 135°
Nearest structure: 0.3 km

Field of view (cylindrical projection): 90° (horizontal) x 27° (vertical)
Image enlargement factor: 96%
Paper size: 841 x 297 mm (half A1)
Correct printed image size: 820 x 250 mm

Camera: NIKON D750
Lens: 50mm Fixed Focal Length
Camera height: 1.5 m (above AOD)

Photography Date: 05/04/2023 Photography Time: 14:19

Norwich to Tilbury Figure No: 13.9.61c Viewpoint 4.14: Fordham Road





AOD: 47.2 m Direction of view: 135°

Nearest structure: 0.3 km


Field of view (cylindrical projection): 90° (horizontal) x 27° (vertical) 841 x 297 mm (half A1)

Correct printed image size:

820 x 250 mm `

NIKON D750 50mm Fixed Focal Length Camera height: 1.5 m (above AOD)

Photography Date: 05/04/2023 Photography Time: 14:19




OS reference: 594135E 229217N
AOD: 47.2 m
Direction of view: 225°
Nearest structure: 0.3 km

Field of view (cylindrical projection): 90° (horizontal) x 27° (vertical) Image enlargement factor: 96%
Paper size: 841 x 297 mm (half A1)
Correct printed image size: 820 x 250 mm

Camera: NIKON D750
Lens: 50mm Fixed Focal Length
Camera height: 1.5 m (above AOD)

Photography Date: 05/04/2023 Photography Time: 14:19

Norwich to Tilbury Figure No: 13.9.61e Viewpoint 4.14: Fordham Road





Direction of view: 225° Nearest structure: 0.3 km

Field of view (cylindrical projection): 90° (horizontal) x 27° (vertical) 841 x 297 mm (half A1) 820 x 250 mm ` Correct printed image size:

Camera: NIKON D750
Lens: 50mm Fixed Focal Length
Camera height: 1.5 m (above AOD)

Photography Date: 05/04/2023 Photography Time: 14:19

Type 4 photowirelines have been produced in accordance with the Landscape Institute's Technical Guidance Note 06/19 - Visual Representation of Development Proposals. Wireline overlay images have been aligned with the baseline photography using a Digital Terrain Model (DTM) created from LiDAR 2m height data. The DTM overlay shows the topography as a series of line markings in white.

The Project is shown in blue to clearly illustrate the scale, form and extent of development, and to help differentiate between the Project and existing electricity infrastructure. The photowirelines do not account for screening or filtering of views towards the Project by existing buildings and / or vegetation in baseline views.

Norwich to Tilbury Figure No: 13.9.61f Viewpoint 4.14: Fordham Road