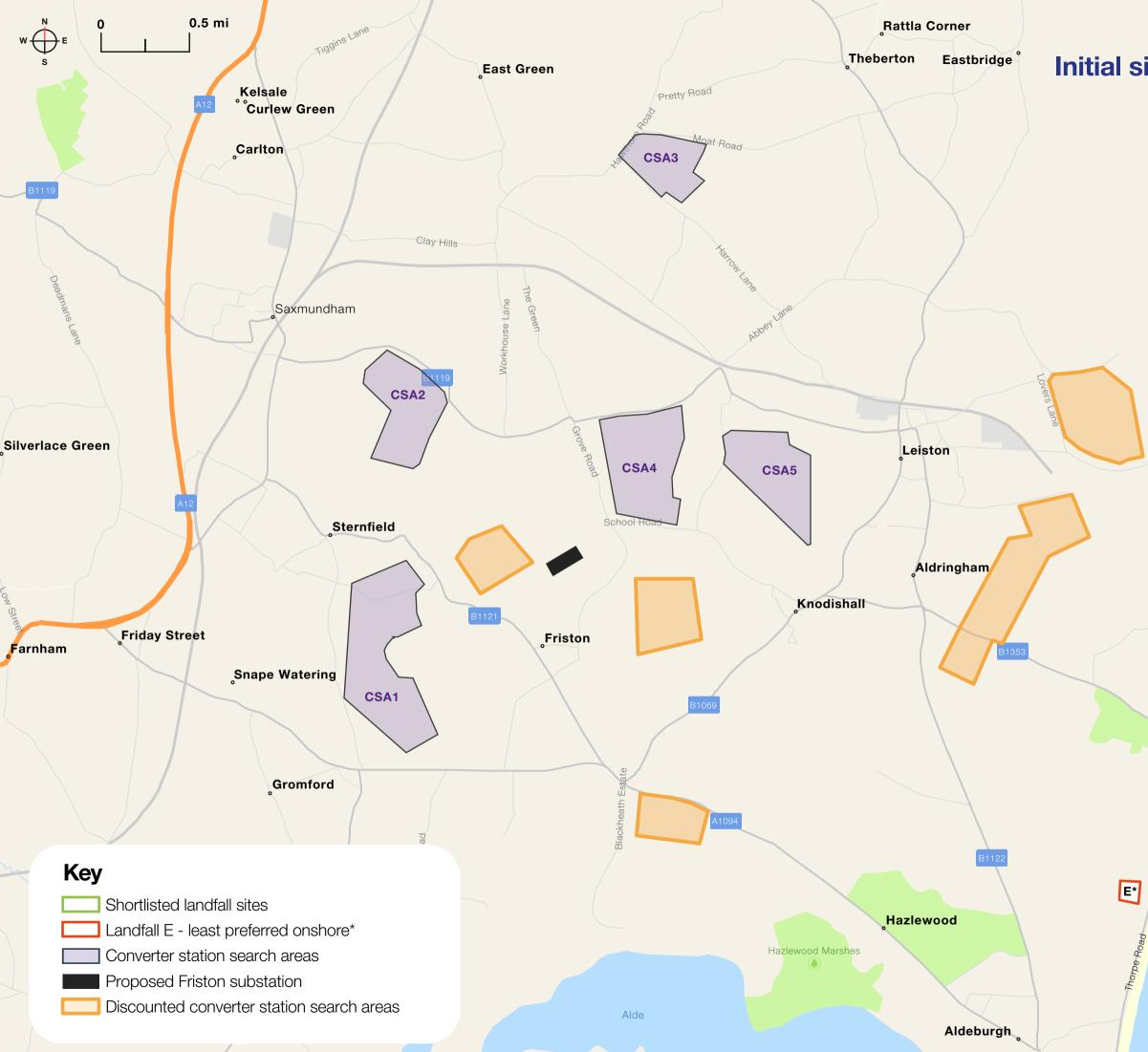


Initial siting and routeing options non-statutory consultation **September - October 2021**

North Sea

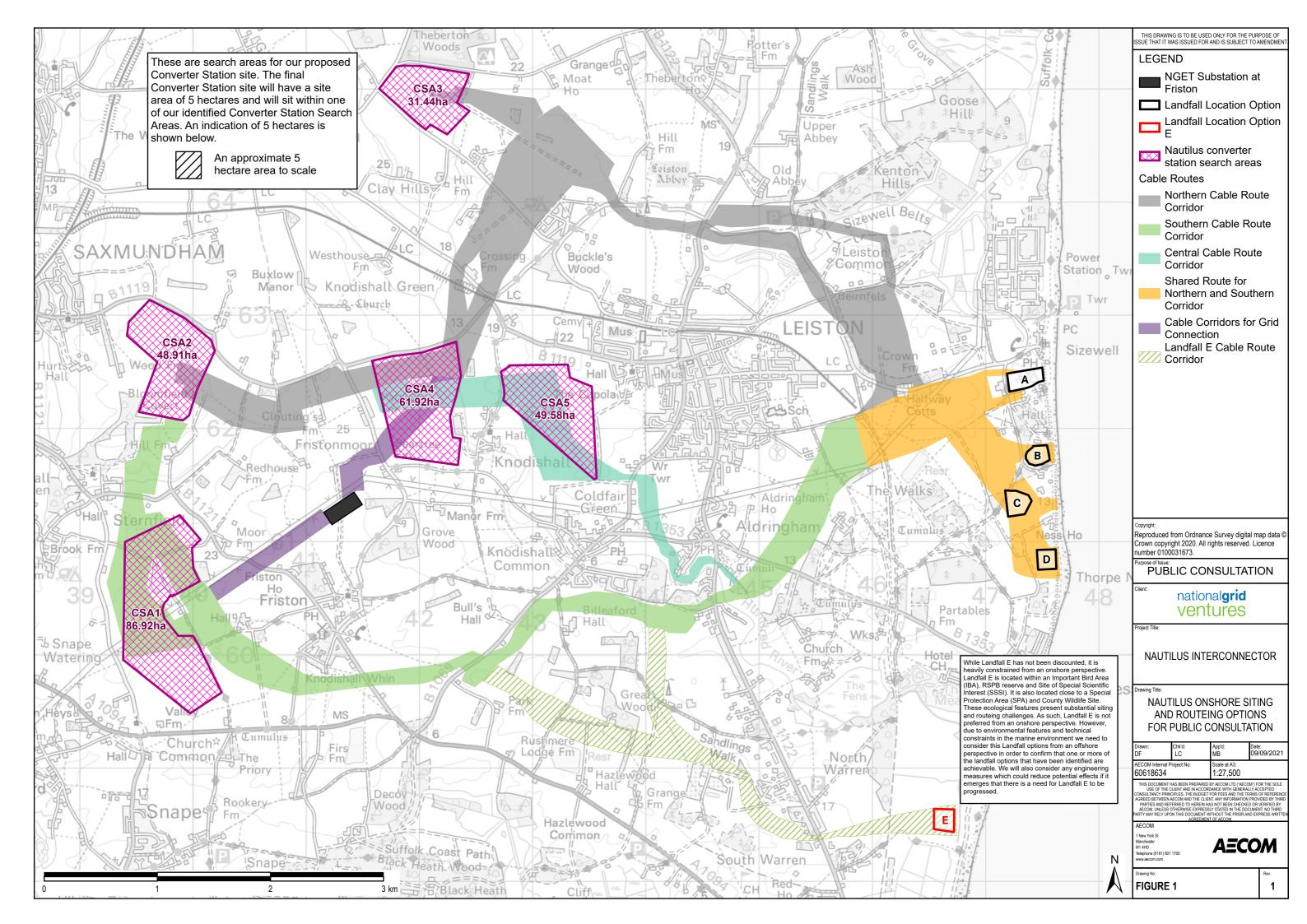


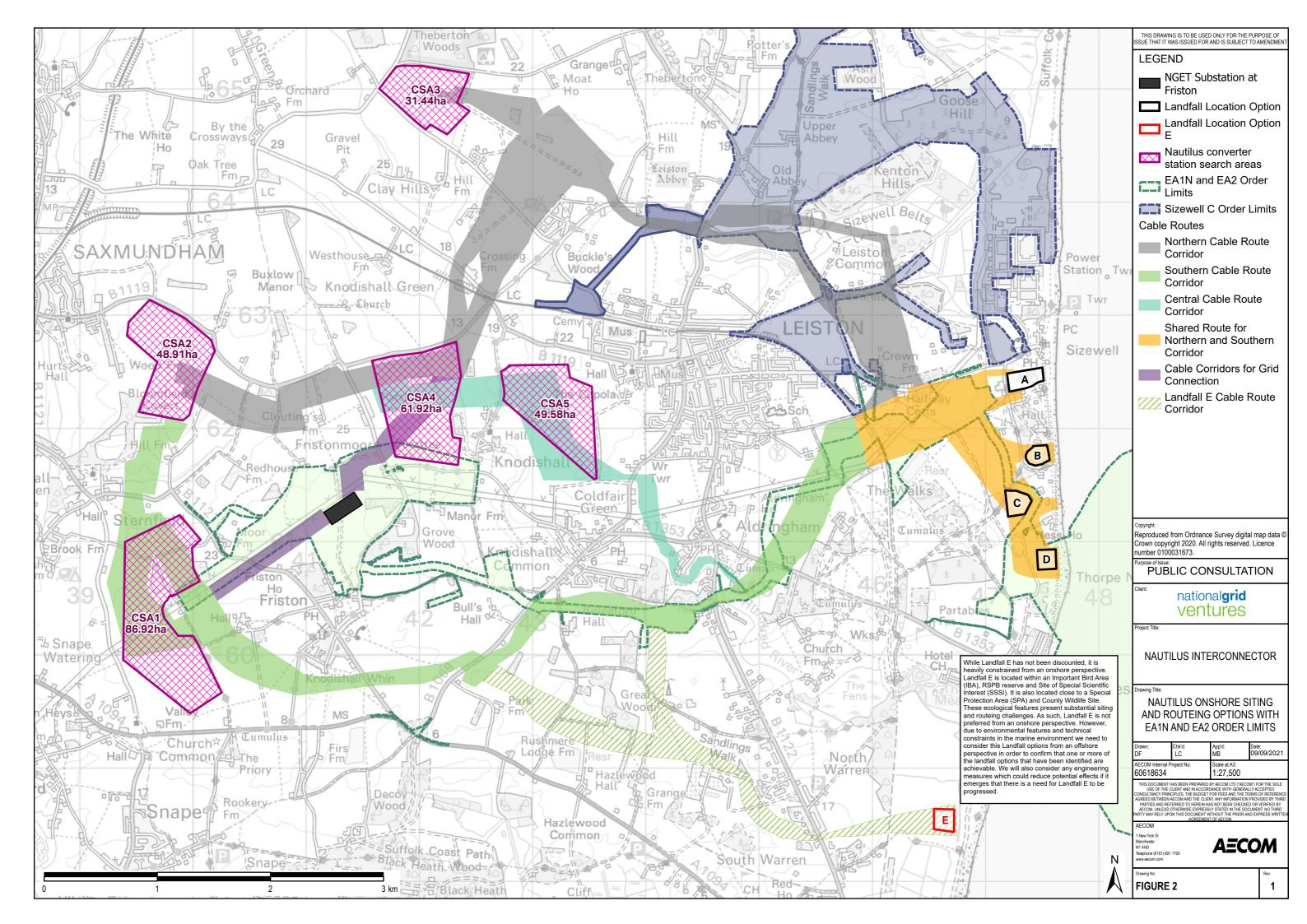
Initial siting and routeing options – non-statutory consultation September - October 2021

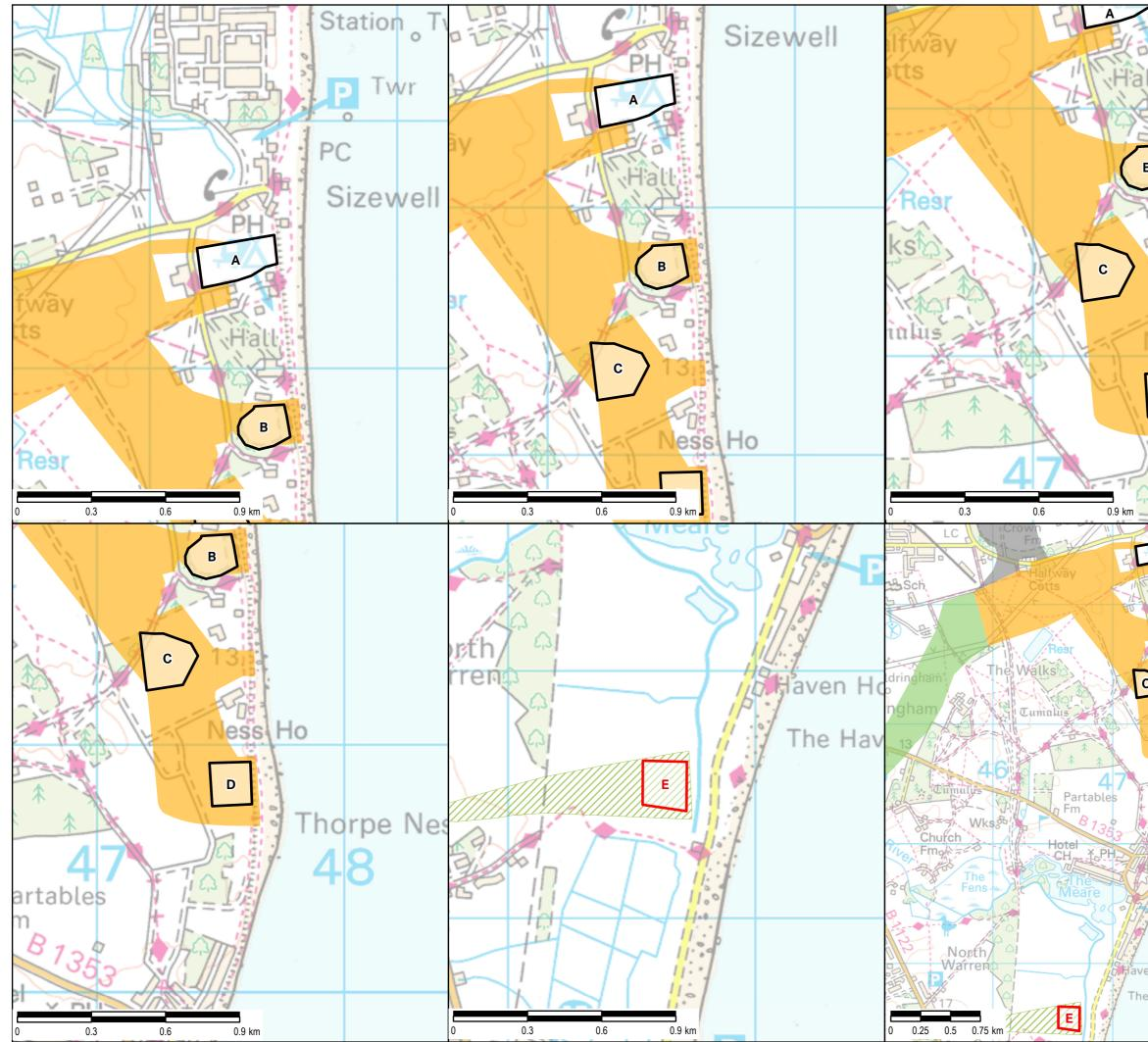
<mark>。Siz</mark>ewell Α В C D Thorpeness

SS

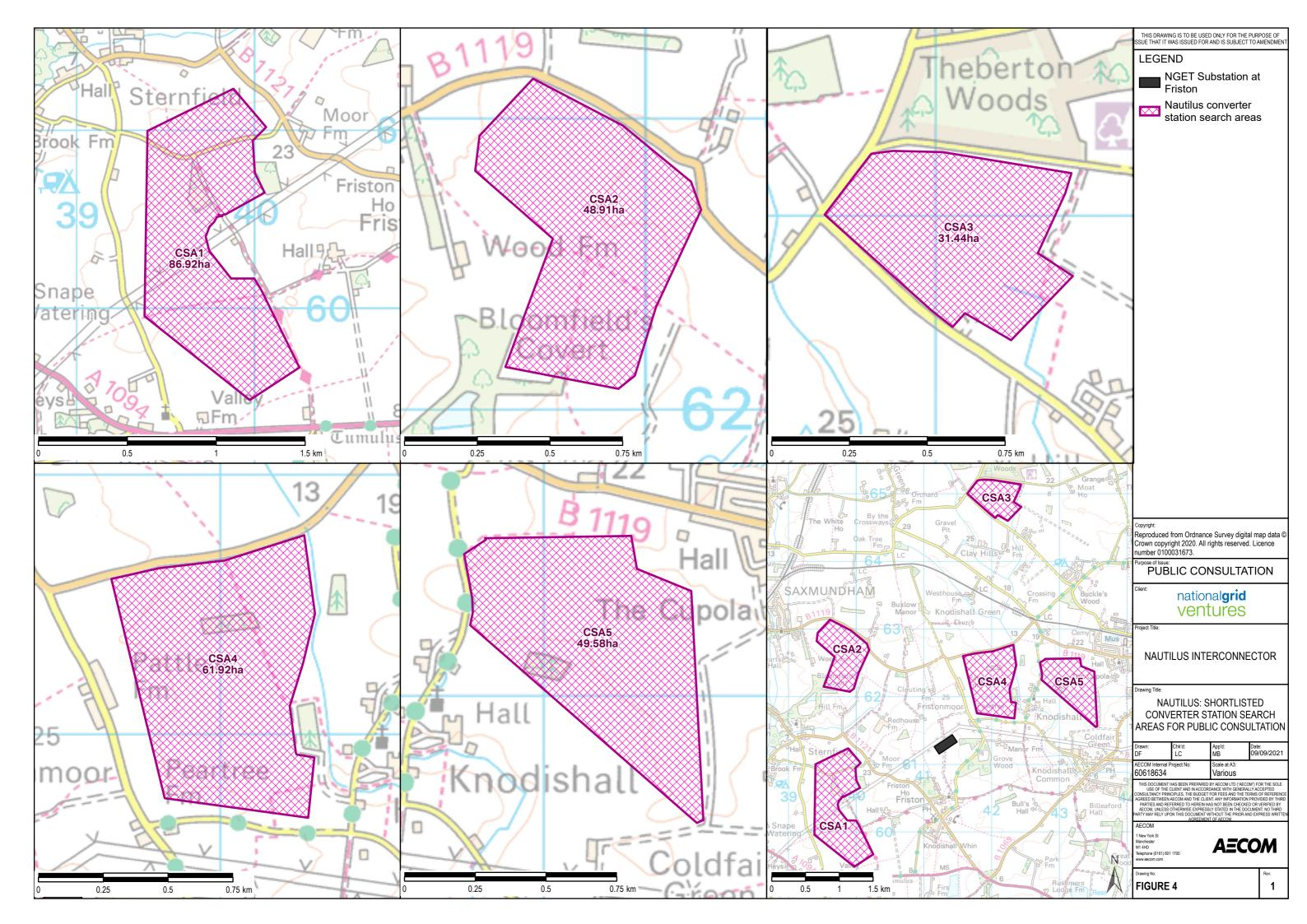
North Sea

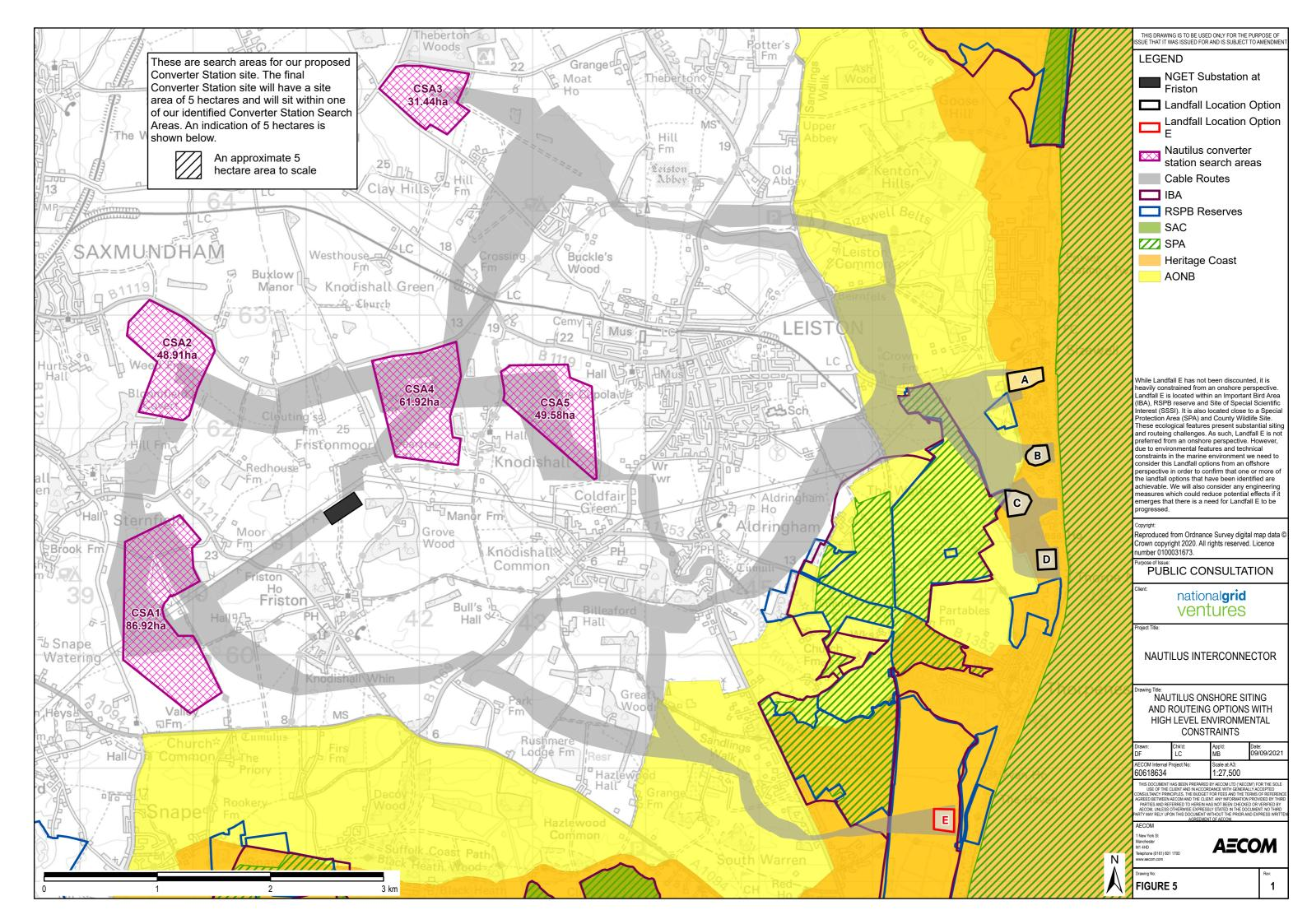


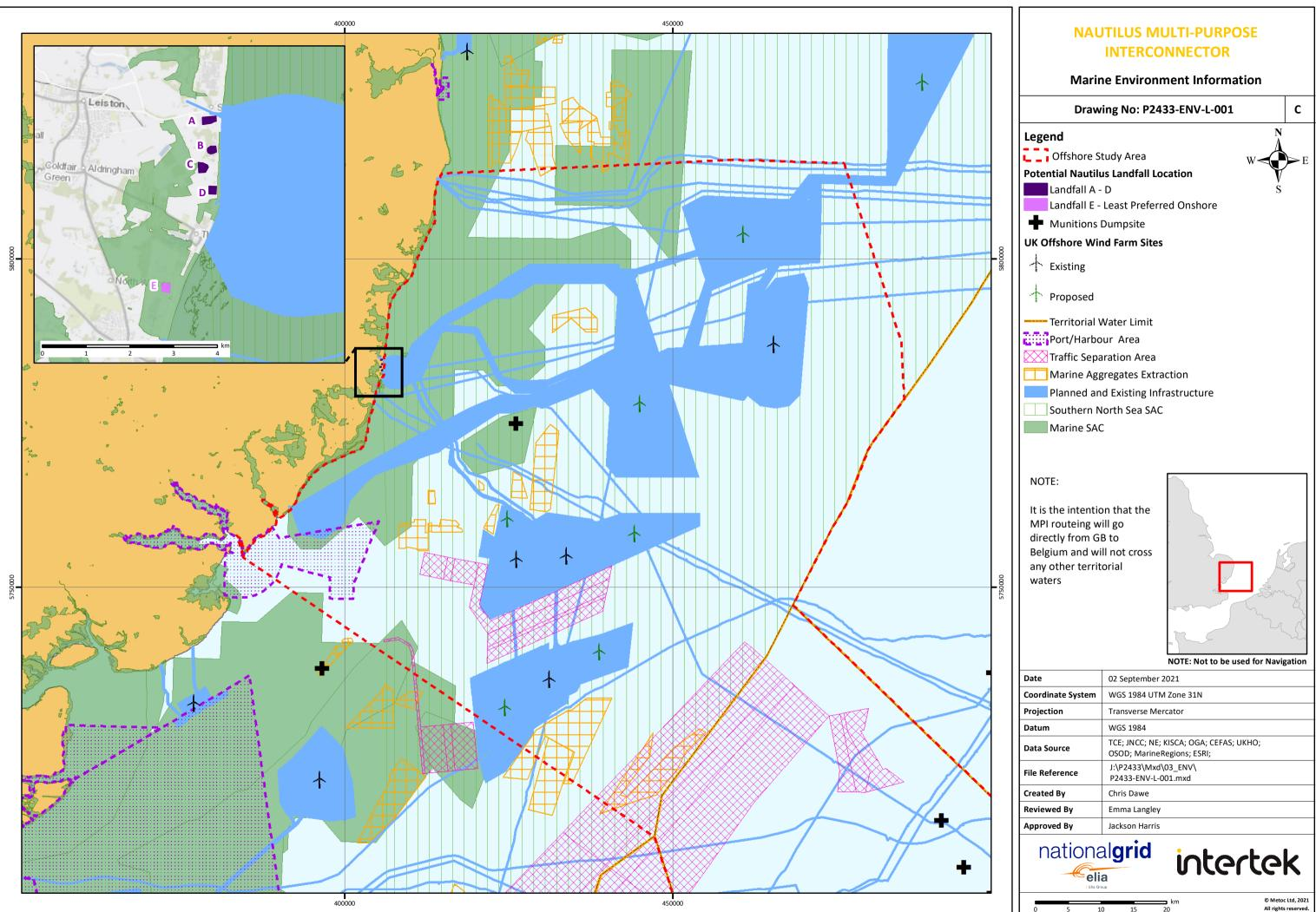




9		THIS DRAWING IS TO BE USED ONLY FOR THE PURI SSUE THAT IT WAS ISSUED FOR AND IS SUBJECT TO A	POSE OF MENDMENT
		LEGEND	
		NGET Substation at Friston	
七 割1		Landfall Location O	
		E Landfall Location O	otion
		Cable Routes	
3		Northern Cable Rou Corridor	te
		Southern Cable Rou Corridor	ute
2 33		Central Cable Route Corridor	e
13154		Shared Route for	
12		Northern and South Corridor	em
DE LIS		Cable Corridors for Connection	Grid
VessiHo		Landfall E Cable Ro	ute
		Corridor	
D			
The	rne	While Landfall E has not been discounted, heavily constrained from an onshore persp	ective.
	npo	Landfall E is located within an Important Bi (IBA), RSPB reserve and Site of Special So Interest (SSSI). It is also located close to a	cientific
2 4	8	Protection Area (SPA) and County Wildlife These ecological features present substant	Site. tial siting
37,21		and routeing challenges. As such, Landfall preferred from an onshore perspective. Ho due to environmental features and technica	wever,
		constraints in the marine environment we r consider this Landfall options from an offsh perspective in order to confirm that one or	need to nore
A		the landfall options that have been identifier achievable. We will also consider any engin	d are neering
No.		measures which could reduce potential effe emerges that there is a need for Landfall E progressed.	
Hall		Copyright:	on data @
		Reproduced from Ordnance Survey digital map data © Crown copyright 2020. All rights reserved. Licence number 0100031673.	
		Purpose of Issue: PUBLIC CONSULTATION	
13		client national grid	
		ventures	
Ness Ho		Project Title:	
Thorpe Ne	SS	NAUTILUS INTERCONNEC	TOR
48		Drawing Title:	
			ONS
		FOR PUBLIC CONSULTATI	
		Drawn: Chk'd: App'd: Date DF LC MB 09/	: 09/2021
/ Thorpeness		AECOM Internal Project No: Scale at A3: 60618634 Various	
P		THIS DOCUMENT HAS BEEN PREPARED BY AECOM LTD ("AECOM") FO USE OF THE CLIENT AND IN ACCORDANCE WITH GENERALLY AC CONSULTANCY PRINCIPLES, THE BUDGET FOR FEES AND THE TERMS (CEPTED OF REFERENCE
		AGREED BETWEEN AECOM AND THE CLIENT. ANY INFORMATION PROV PARTIES AND REFERRED TO HEREIN HAS NOT BEEN CHECKED OR ' AECOM, UNLESS OTHERWISE EXPRESSLY STATED IN THE DOCUME PARTY MAY RELY UPON THIS DOCUMENT WITHOUT THE PRIOR AND EXF	IDED BY THIRD VERIFIED BY VT. NO THIRD
		AGREEMENT OF AECOM. AECOM 1 New York St	
en Ho	NI	Manchester M1 4HD Telephone (0161) 601 1700	M
e Haven		www.aecom.com Drawing No:	Rev:
	\wedge	FIGURE 3	1







Contains Data from The Crown Estate Data © Crown Copyright [2020]; Contains Joint Nature Conservation Committee data © copyright and database right [2018]. Contains public sector information licensed under the Open Government Licence v3.0. Link: http://www.nationalarchives.gov.uk/doc/open-government-licence/version/3/; Copyright @ KIS-ORCA; © Intellectual property and copyright 2018 Oil & Gas Authority. Contains public sector information licensed under the Open Government Licence v3.0; from the UKHO, 2018.; Contains Ordnance Survey data © Crown copyright and database right 2021; Flanders Marine Institute (2019). Maritime Boundaries Geodatabase: Exclusive Economic Zone (EEZ), version 11. Available online at http://www.; © Esri

© Metoc Ltd, 2021 All rights reserved.